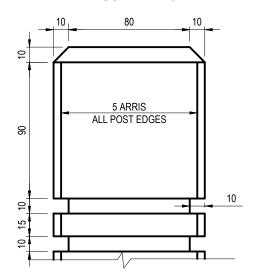


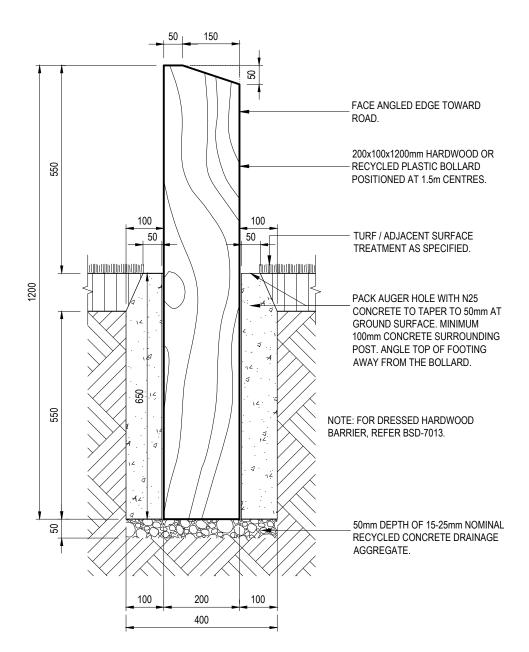
## **HERITAGE BOLLARD - SECTION**

SCALE: 1:10

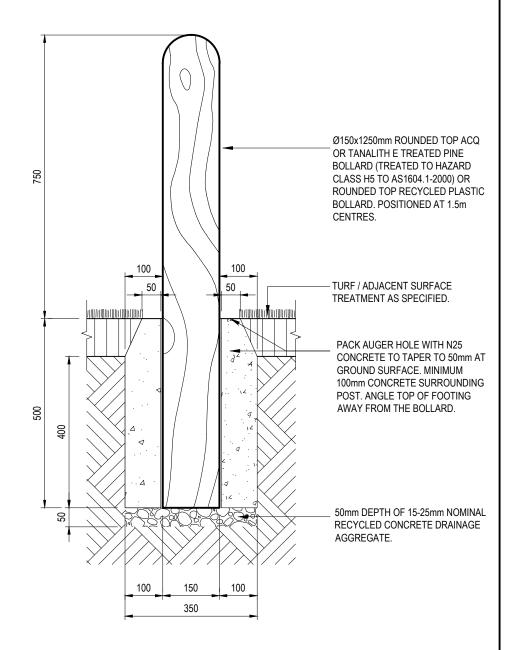


## POST TOP - DETAIL ELEVATION

SCALE: 1:2



ANGLED TOP HARDWOOD BOLLARD - SECTION SCALE: 1:10



## DOME TOPPED BOLLARD - SECTION

SCALE: 1:10

ISSUE	AMENDMENT	DRAWN DATE	CHK'D DATE	APPR'D DATE	PRICIPAL
Α	Drawing Converted From UMS Series April 2014	APR '14	APR '14	APR '14	
В	'Post Top - Detail Elevation' Dimensions Corrected	AUG '18	APR '19	APR '19	LAUREN TEMP
					MANAGER IN
					PAUL COTTON

DRAWING AUTHORISED FOR PUBLICATION PAUL COTTON SIGNATURE ON ORIGINAL DATED	DESIGN	Std Dwgs WG	DATE	OCT '13	
03/09/04  MANAGER INFRASTRUCTURE MANAGEMENT	DRAWN	CPO - P&D	DATE	OCT '13	
R.P.E.Q: 2546  DESIGN APPROVED	CHECKED	UMD - E&P & IMB	DATE	OCT '13	
LAUREN TEMPLEMAN SIGNATURE ON ORIGINAL DATED 31/08/04	DRAWING FILENAME	BSD-7093 (B) Bollard - Parks - Heritage, angle and dome-topped.dwg			
PRICIPAL PROGRAM OFFICER PARKS	ASSOCIATED PLANS	SUPERSEDES UMS-721 &	UMS 722		



## **BRISBANE CITY COUNCIL STANDARD DRAWING**

BOLLARD - PARKS -HERITAGE, ANGLE AND DOME-TOPPED

_				
	SCALE AS SH	AS SHOWN		
	DWG No.			
	BSD-7093			
	ORIGINAL SIZE	REVISION		
	Α3	В		