Bulimba Creek Flood Study Volume 2 of 2

Flood Mapping

Prepared by Brisbane City Council's, City Projects Office

September 2021

Flood Study Report Disclaimer

The Brisbane City Council ("Council") has prepared this report as a general reference source only and has taken all reasonable measures to ensure that the material contained in this report is as accurate as possible at the time of publication. However, the Council makes no representation and gives no warranty about the accuracy, reliability, completeness or suitability for any particular purpose of the information and the user uses and relies upon the information in this report at its own sole risk and liability. Council is not liable for errors or omissions in this report. To the full extent that it is able to do so in law, the Council disclaims all liability, (including liability in negligence), for any loss, damage or costs, (including indirect and consequential loss and damage), caused by or arising from anyone using or relying on the information in this report for any purpose whatsoever.

Flood information and studies regarding the Brisbane City Council local government area are periodically reviewed and updated by the Council. Changes may be periodically made to the flood study information. These changes may or may not be incorporated in any new version of the flood study publication. It is the responsibility of the user to ensure that the report being referred to is the most current and that the information in such report is the most up-to-date information available.

This report is subject to copyright law. No part may be reproduced by any process except in accordance with the provisions of the Copyright Act 1968.



Dedicated to a better Brisbane

Brisbane City Council City Projects Office Level 1, 505 St Pauls Terrace Fortitude Valley QLD 4006 GPO Box 1434 Brisbane QLD 4000

Telephone 07 3403 8888 Facsimile 07 3334 0071

The Brisbane City Council ("Council") has provided this report as a general reference source only and the data contained herein should not be interpreted as forming Council policy. All reasonable measures have been taken to ensure that the material contained in this report is as accurate as possible at the time of publication. However, the Council makes no representation and gives no warranty about the accuracy, reliability, completeness or suitability for any particular purpose of the information and the user uses and relies upon the information in this report at its own sole risk and liability. Council is not liable for errors or omissions in this report. To the full extent that it is able to do so in law, the Council disclaims all liability, (including liability in negligence), for any loss, damage or costs, (including indirect and consequential loss and damage), caused by or arising from anyone using or relying on the information in this report for any purpose whatsoever.

Document Control: CA21/904470							
Issue No.	Date of Issue	Amdt	Prepared By		Reviewed By		Approved for Issue
			Initials	RPEQ No. and Signature	Initials	RPEQ No. and Signature	Initials
. 1	September 2021	Final	sg HZ	GL 14036 Haid 19997	EC	Mascell 10498	. AC
				,,		10 4 10	

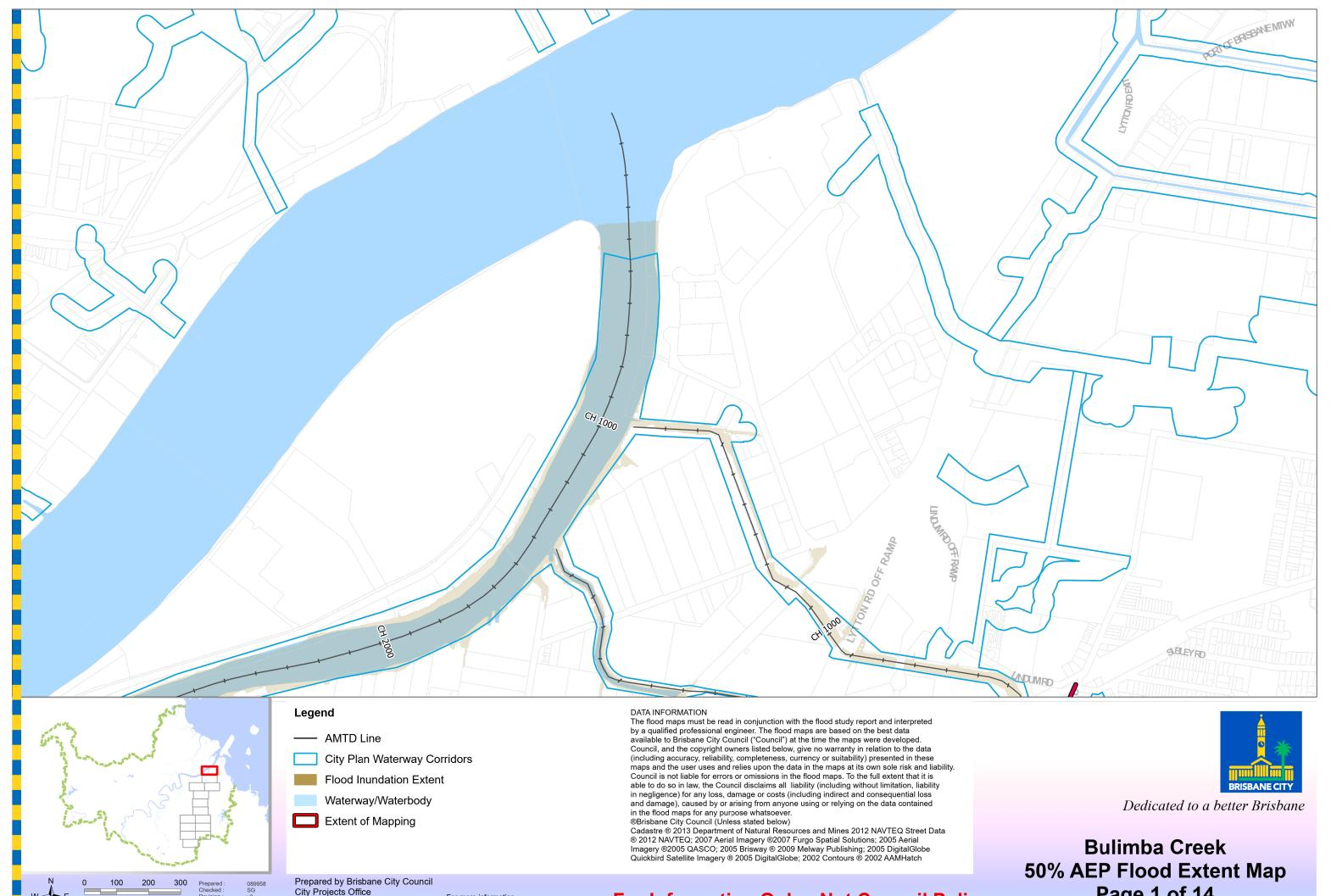
Flood Mapping Contents - Design Flood Mapping

Scenario 1 – Existing Waterway Conditions

- 50% AEP Scenario 1 Existing Flooding Extents (Map 1 of 14) 50% AEP Scenario 1 – Existing Flooding Extents (Map 2 of 14) 50% AEP Scenario 1 – Existing Flooding Extents (Map 3 of 14) 50% AEP Scenario 1 - Existing Flooding Extents (Map 4 of 14) 50% AEP Scenario 1 – Existing Flooding Extents (Map 5 of 14) 50% AEP Scenario 1 – Existing Flooding Extents (Map 6 of 14) 50% AEP Scenario 1 – Existing Flooding Extents (Map 7 of 14) 50% AEP Scenario 1 – Existing Flooding Extents (Map 8 of 14) 50% AEP Scenario 1 – Existing Flooding Extents (Map 9 of 14) 50% AEP Scenario 1 – Existing Flooding Extents (Map 10 of 14) 50% AEP Scenario 1 – Existing Flooding Extents (Map 11 of 14) 50% AEP Scenario 1 – Existing Flooding Extents (Map 12 of 14) 50% AEP Scenario 1 – Existing Flooding Extents (Map 13 of 14) 50% AEP Scenario 1 – Existing Flooding Extents (Map 14 of 14) 20% AEP Scenario 1 – Existing Flooding Extents (Map 1 of 14) 20% AEP Scenario 1 – Existing Flooding Extents (Map 2 of 14) 20% AEP Scenario 1 – Existing Flooding Extents (Map 3 of 14) 20% AEP Scenario 1 – Existing Flooding Extents (Map 4 of 14) 20% AEP Scenario 1 – Existing Flooding Extents (Map 5 of 14) 20% AEP Scenario 1 – Existing Flooding Extents (Map 6 of 14) 20% AEP Scenario 1 – Existing Flooding Extents (Map 7 of 14) 20% AEP Scenario 1 – Existing Flooding Extents (Map 8 of 14) 20% AEP Scenario 1 – Existing Flooding Extents (Map 9 of 14) 20% AEP Scenario 1 – Existing Flooding Extents (Map 10 of 14) 20% AEP Scenario 1 – Existing Flooding Extents (Map 11 of 14) 20% AEP Scenario 1 – Existing Flooding Extents (Map 12 of 14) 20% AEP Scenario 1 – Existing Flooding Extents (Map 13 of 14) 20% AEP Scenario 1 – Existing Flooding Extents (Map 14 of 14) 10% AEP Scenario 1 – Existing Flooding Extents (Map 1 of 14) 10% AEP Scenario 1 – Existing Flooding Extents (Map 2 of 14) 10% AEP Scenario 1 – Existing Flooding Extents (Map 3 of 14) 10% AEP Scenario 1 – Existing Flooding Extents (Map 4 of 14) 10% AEP Scenario 1 – Existing Flooding Extents (Map 5 of 14) 10% AEP Scenario 1 – Existing Flooding Extents (Map 6 of 14) 10% AEP Scenario 1 – Existing Flooding Extents (Map 7 of 14) 10% AEP Scenario 1 – Existing Flooding Extents (Map 8 of 14) 10% AEP Scenario 1 – Existing Flooding Extents (Map 9 of 14) 10% AEP Scenario 1 – Existing Flooding Extents (Map 10 of 14)
- 10% AEP Scenario 1 Existing Flooding Extents (Map 11 of 14) 10% AEP Scenario 1 – Existing Flooding Extents (Map 12 of 14) 10% AEP Scenario 1 – Existing Flooding Extents (Map 13 of 14) 10% AEP Scenario 1 – Existing Flooding Extents (Map 14 of 14) 5% AEP Scenario 1 – Existing Flooding Extents (Map 1 of 14) 5% AEP Scenario 1 – Existing Flooding Extents (Map 2 of 14) 5% AEP Scenario 1 – Existing Flooding Extents (Map 3 of 14) 5% AEP Scenario 1 – Existing Flooding Extents (Map 4 of 14) 5% AEP Scenario 1 – Existing Flooding Extents (Map 5 of 14) 5% AEP Scenario 1 – Existing Flooding Extents (Map 6 of 14) 5% AEP Scenario 1 – Existing Flooding Extents (Map 7 of 14) 5% AEP Scenario 1 – Existing Flooding Extents (Map 8 of 14) 5% AEP Scenario 1 – Existing Flooding Extents (Map 9 of 14) 5% AEP Scenario 1 – Existing Flooding Extents (Map 10 of 14) 5% AEP Scenario 1 – Existing Flooding Extents (Map 11 of 14) 5% AEP Scenario 1 – Existing Flooding Extents (Map 12 of 14) 5% AEP Scenario 1 – Existing Flooding Extents (Map 13 of 14) 5% AEP Scenario 1 - Existing Flooding Extents (Map 14 of 14) 2% AEP Scenario 1 – Existing Flooding Extents (Map 1 of 14) 2% AEP Scenario 1 – Existing Flooding Extents (Map 2 of 14) 2% AEP Scenario 1 – Existing Flooding Extents (Map 3 of 14) 2% AEP Scenario 1 – Existing Flooding Extents (Map 4 of 14) 2% AEP Scenario 1 – Existing Flooding Extents (Map 5 of 14) 2% AEP Scenario 1 – Existing Flooding Extents (Map 6 of 14) 2% AEP Scenario 1 – Existing Flooding Extents (Map 7 of 14) 2% AEP Scenario 1 – Existing Flooding Extents (Map 8 of 14) 2% AEP Scenario 1 – Existing Flooding Extents (Map 9 of 14) 2% AEP Scenario 1 – Existing Flooding Extents (Map 10 of 14) 2% AEP Scenario 1 – Existing Flooding Extents (Map 11 of 14) 2% AEP Scenario 1 – Existing Flooding Extents (Map 12 of 14) 2% AEP Scenario 1 – Existing Flooding Extents (Map 13 of 14) 2% AEP Scenario 1 – Existing Flooding Extents (Map 14 of 14) 1% AEP Scenario 1 – Existing Flooding Extents (Map 1 of 14) 1% AEP Scenario 1 – Existing Flooding Extents (Map 2 of 14) 1% AEP Scenario 1 – Existing Flooding Extents (Map 3 of 14) 1% AEP Scenario 1 – Existing Flooding Extents (Map 4 of 14) 1% AEP Scenario 1 – Existing Flooding Extents (Map 5 of 14) 1% AEP Scenario 1 – Existing Flooding Extents (Map 6 of 14)

```
1% AEP Scenario 1 – Existing Flooding Extents (Map 7 of 14)
1% AEP Scenario 1 – Existing Flooding Extents (Map 8 of 14)
1% AEP Scenario 1 – Existing Flooding Extents (Map 9 of 14)
1% AEP Scenario 1 – Existing Flooding Extents (Map 10 of 14)
1% AEP Scenario 1 – Existing Flooding Extents (Map 11 of 14)
1% AEP Scenario 1 – Existing Flooding Extents (Map 12 of 14)
1% AEP Scenario 1 – Existing Flooding Extents (Map 13 of 14)
1% AEP Scenario 1 – Existing Flooding Extents (Map 14 of 14)
0.5% AEP Scenario 1 – Existing Flooding Extents (Map 1 of 14)
0.5% AEP Scenario 1 – Existing Flooding Extents (Map 2 of 14)
0.5% AEP Scenario 1 – Existing Flooding Extents (Map 3 of 14)
0.5% AEP Scenario 1 – Existing Flooding Extents (Map 4 of 14)
0.5% AEP Scenario 1 – Existing Flooding Extents (Map 5 of 14)
0.5% AEP Scenario 1 – Existing Flooding Extents (Map 6 of 14)
0.5% AEP Scenario 1 – Existing Flooding Extents (Map 7 of 14)
0.5% AEP Scenario 1 – Existing Flooding Extents (Map 8 of 14)
0.5% AEP Scenario 1 – Existing Flooding Extents (Map 9 of 14)
0.5% AEP Scenario 1 – Existing Flooding Extents (Map 10 of 14)
0.5% AEP Scenario 1 – Existing Flooding Extents (Map 11 of 14)
0.5% AEP Scenario 1 – Existing Flooding Extents (Map 12 of 14)
0.5% AEP Scenario 1 – Existing Flooding Extents (Map 13 of 14)
0.5% AEP Scenario 1 – Existing Flooding Extents (Map 14 of 14)
0.2% AEP Scenario 1 – Existing Flooding Extents (Map 1 of 14)
0.2% AEP Scenario 1 – Existing Flooding Extents (Map 2 of 14)
0.2% AEP Scenario 1 – Existing Flooding Extents (Map 3 of 14)
0.2% AEP Scenario 1 – Existing Flooding Extents (Map 4 of 14)
0.2% AEP Scenario 1 – Existing Flooding Extents (Map 5 of 14)
0.2% AEP Scenario 1 – Existing Flooding Extents (Map 6 of 14)
0.2% AEP Scenario 1 – Existing Flooding Extents (Map 7 of 14)
0.2% AEP Scenario 1 – Existing Flooding Extents (Map 8 of 14)
0.2% AEP Scenario 1 – Existing Flooding Extents (Map 9 of 14)
0.2% AEP Scenario 1 – Existing Flooding Extents (Map 10 of 14)
0.2% AEP Scenario 1 – Existing Flooding Extents (Map 11 of 14)
0.2% AEP Scenario 1 – Existing Flooding Extents (Map 12 of 14)
0.2% AEP Scenario 1 – Existing Flooding Extents (Map 13 of 14)
0.2% AEP Scenario 1 – Existing Flooding Extents (Map 14 of 14)
0.05% AEP Scenario 1 – Existing Flooding Extents (Map 1 of 14)
0.05% AEP Scenario 1 – Existing Flooding Extents (Map 2 of 14)
0.05% AEP Scenario 1 – Existing Flooding Extents (Map 3 of 14)
0.05% AEP Scenario 1 – Existing Flooding Extents (Map 4 of 14)
```

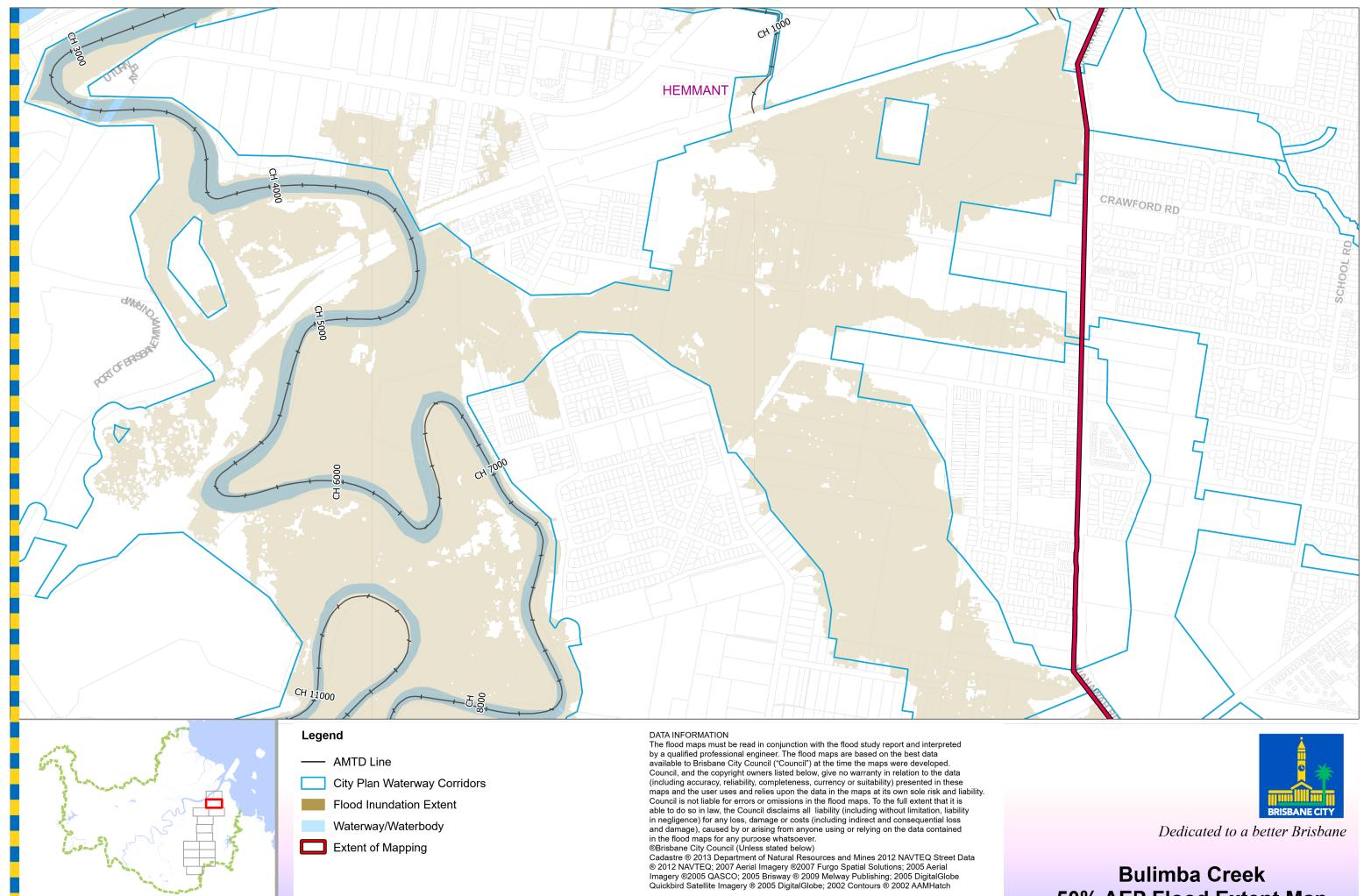
0.05% AEP Scenario 1 – Existing Flooding Extents (Map 5 of 14)
0.05% AEP Scenario 1 – Existing Flooding Extents (Map 6 of 14)
0.05% AEP Scenario 1 – Existing Flooding Extents (Map 7 of 14)
0.05% AEP Scenario 1 – Existing Flooding Extents (Map 8 of 14)
0.05% AEP Scenario 1 – Existing Flooding Extents (Map 9 of 14)
0.05% AEP Scenario 1 – Existing Flooding Extents (Map 10 of 14)
0.05% AEP Scenario 1 – Existing Flooding Extents (Map 11 of 14)
0.05% AEP Scenario 1 – Existing Flooding Extents (Map 12 of 14)
0.05% AEP Scenario 1 – Existing Flooding Extents (Map 13 of 14)
0.05% AEP Scenario 1 – Existing Flooding Extents (Map 13 of 14)



For more information visit www.brisbane.qld.gov.au or call (07) 3403 8888

GPO Box 1434 Brisbane Qld 4001 **For Information Only - Not Council Policy**

Page 1 of 14

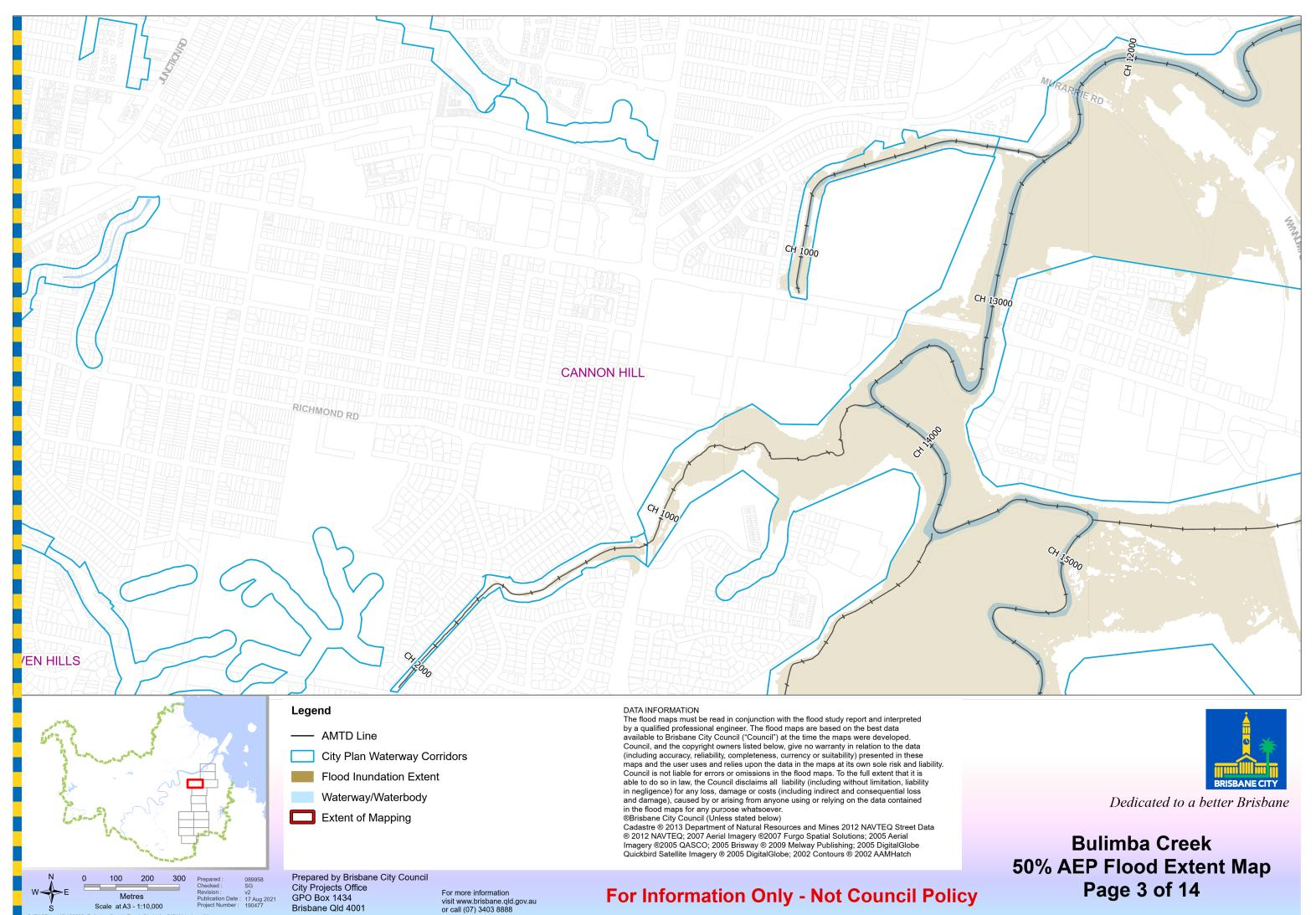


For more information visit www.brisbane.qld.gov.au or call (07) 3403 8888

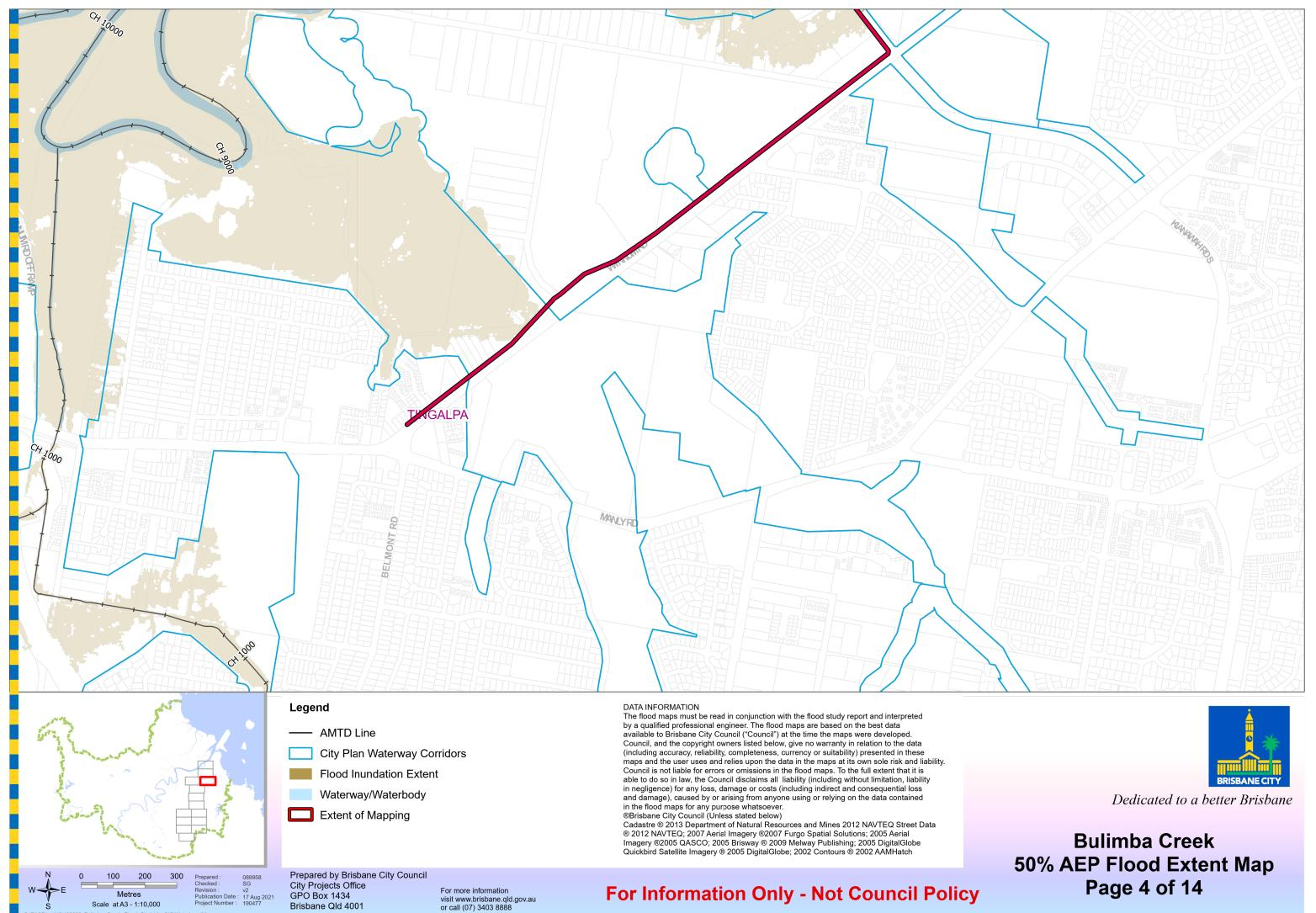
City Projects Office

GPO Box 1434 Brisbane Qld 4001 **For Information Only - Not Council Policy**

Bulimba Creek 50% AEP Flood Extent Map Page 2 of 14

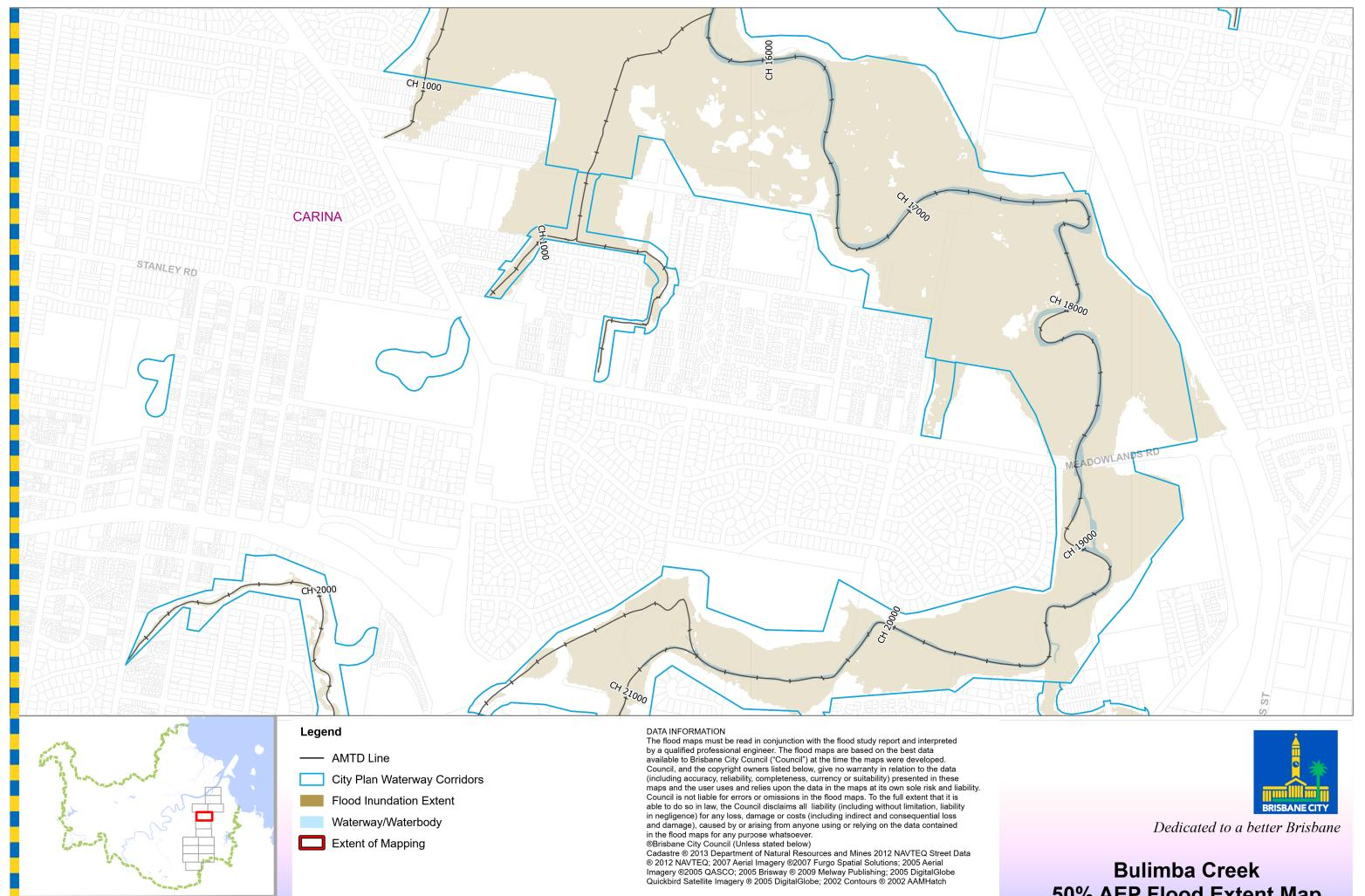


For Information Only - Not Council Policy



For Information Only - Not Council Policy

Page 4 of 14

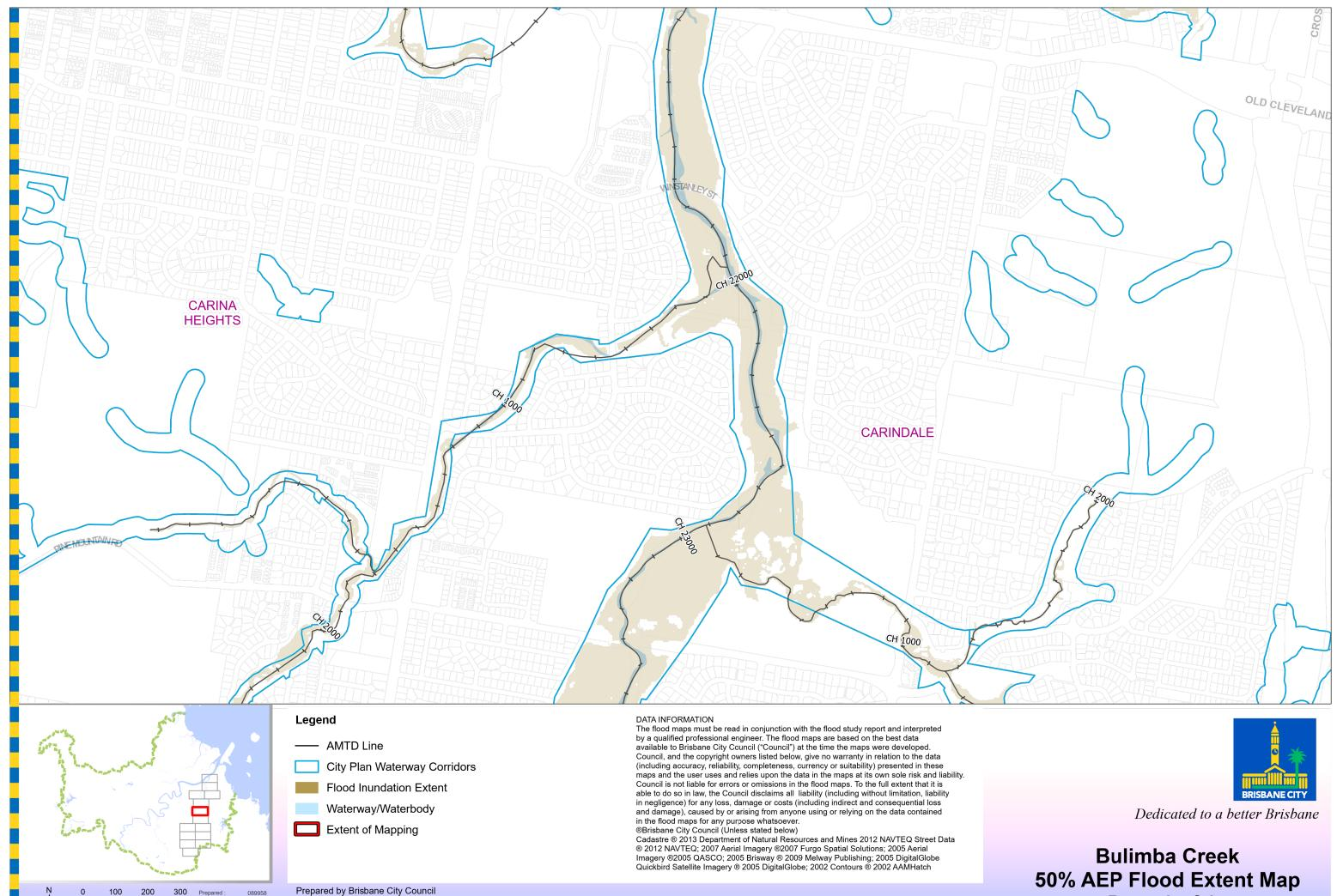


For more information visit www.brisbane.qld.gov.au or call (07) 3403 8888

City Projects Office

GPO Box 1434 Brisbane Qld 4001 For Information Only - Not Council Policy

50% AEP Flood Extent Map Page 5 of 14

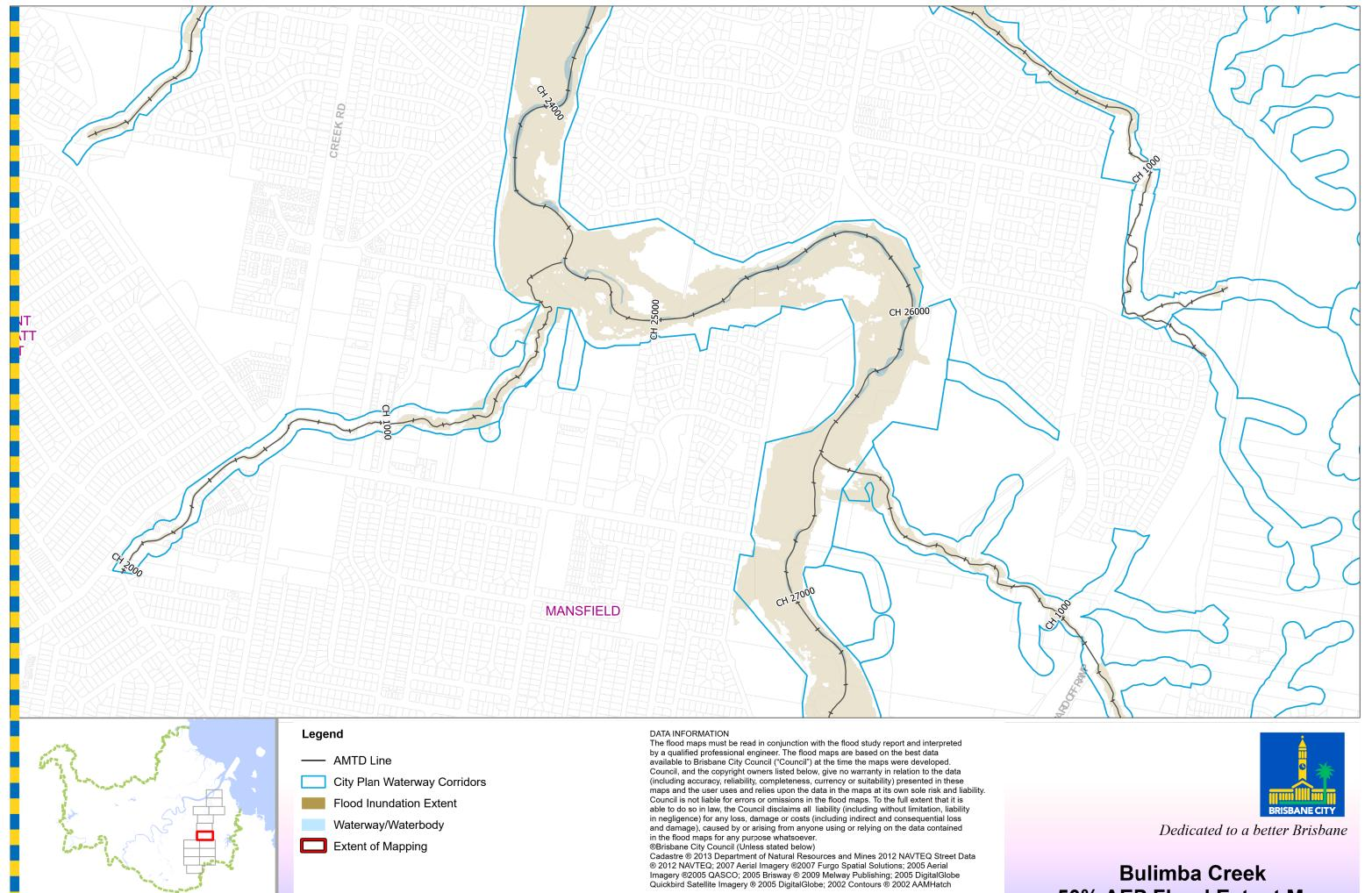


City Projects Office

GPO Box 1434 Brisbane Qld 4001 For more information visit www.brisbane.qld.gov.au or call (07) 3403 8888

For Information Only - Not Council Policy

50% AEP Flood Extent Map Page 6 of 14

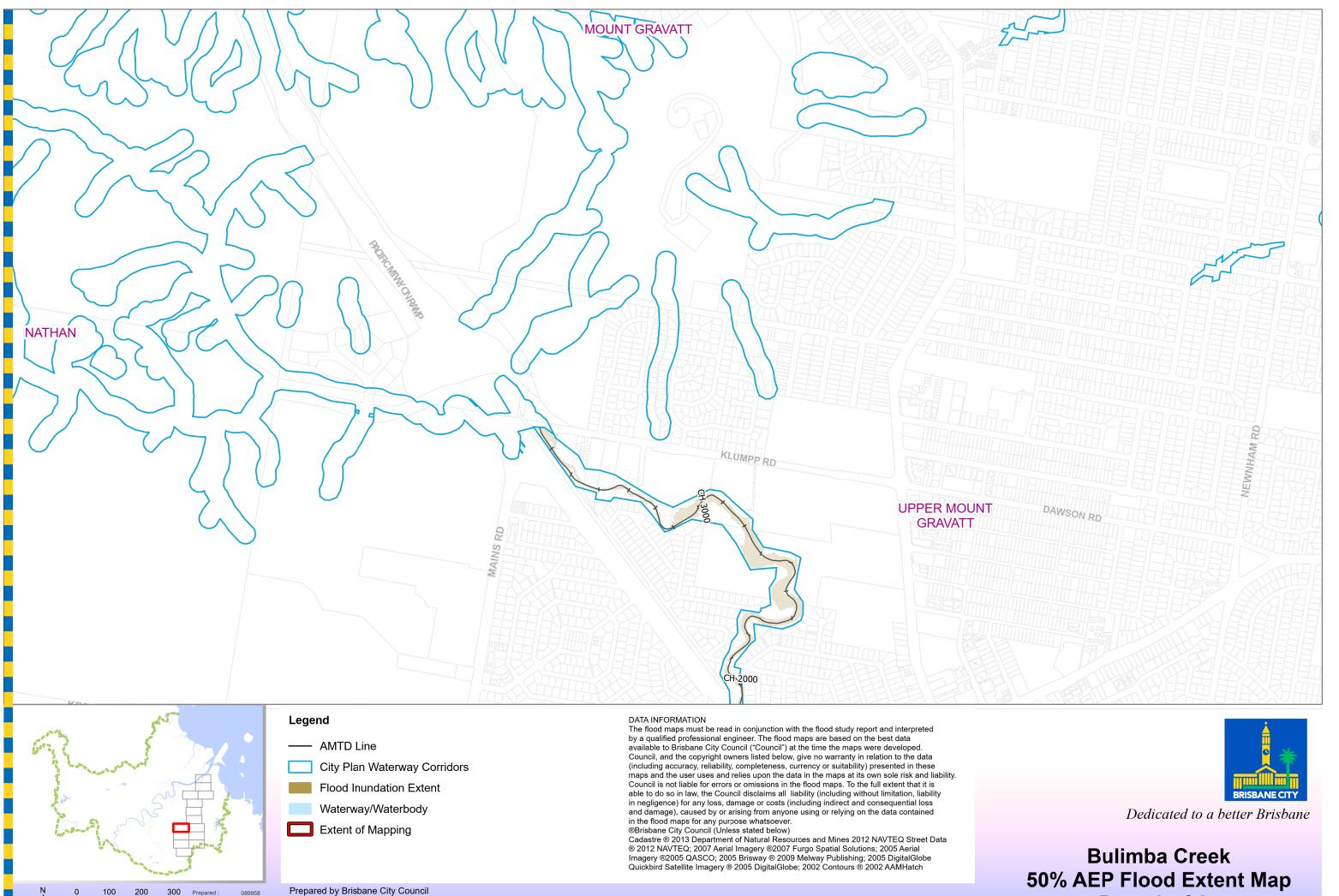


For more information visit www.brisbane.qld.gov.au or call (07) 3403 8888

City Projects Office

GPO Box 1434 Brisbane Qld 4001 **For Information Only - Not Council Policy**

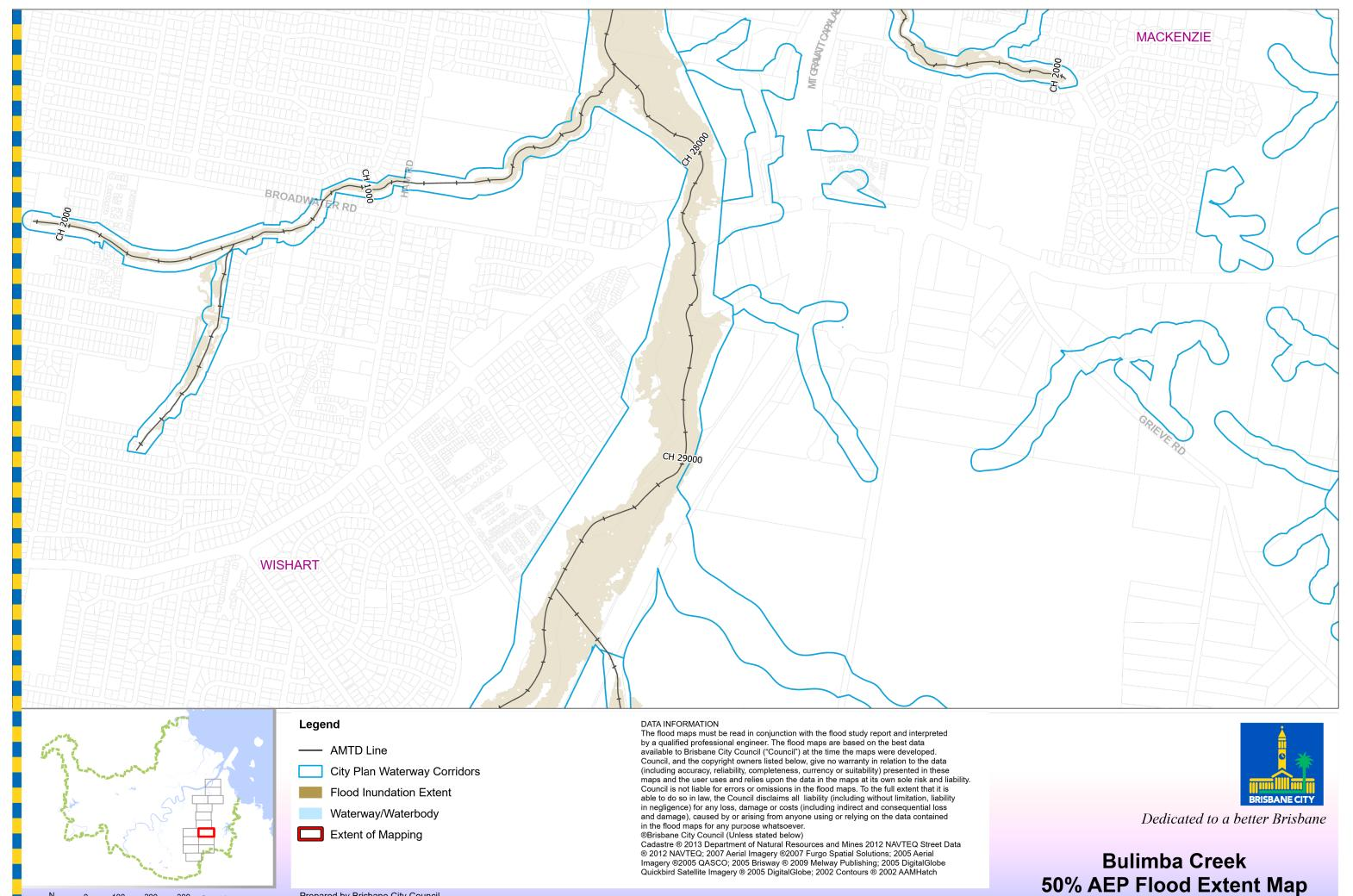
Bulimba Creek 50% AEP Flood Extent Map Page 7 of 14



50% AEP Flood Extent Map Page 8 of 14

City Projects Office

GPO Box 1434 Brisbane Qld 4001

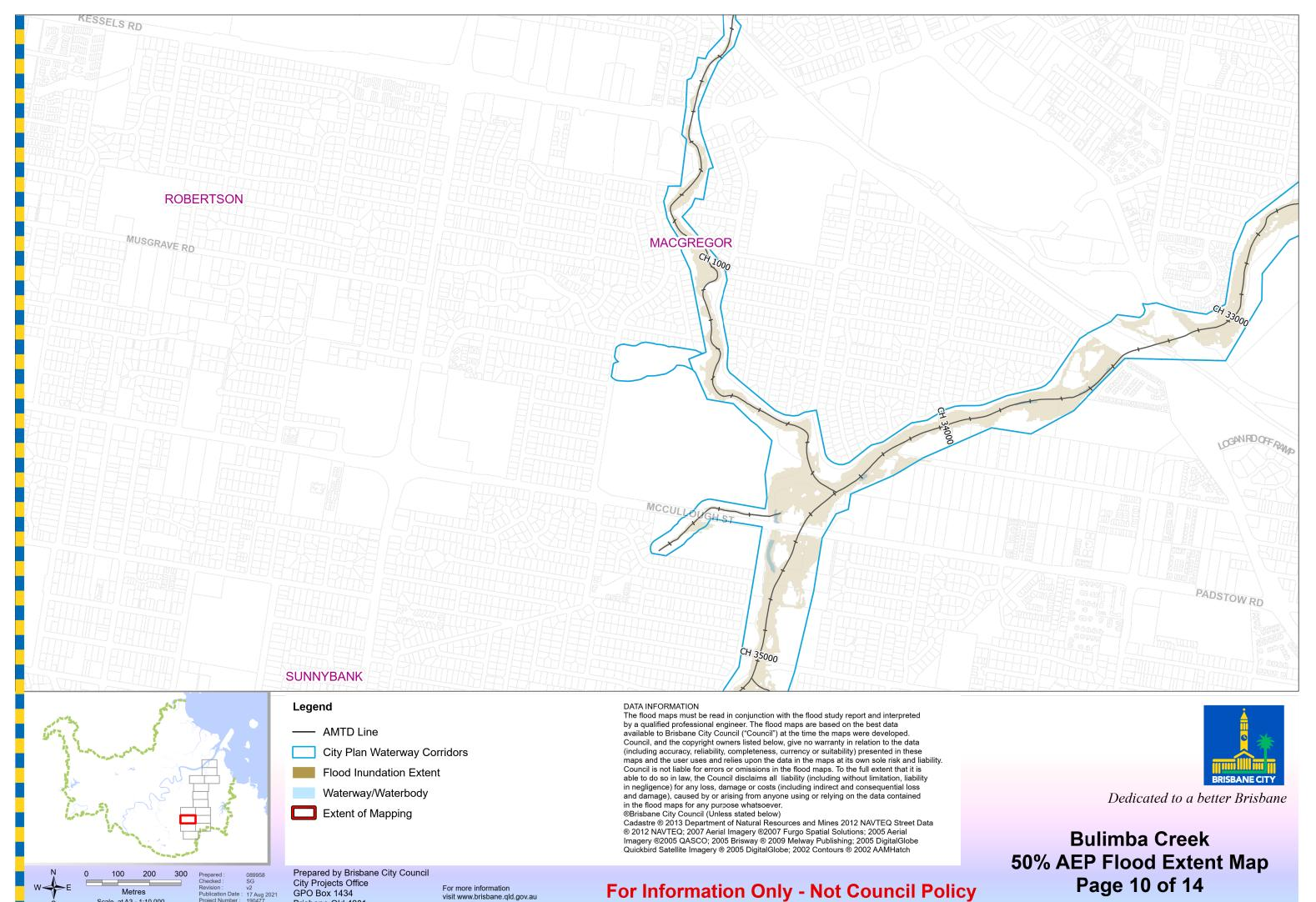


Page 9 of 14

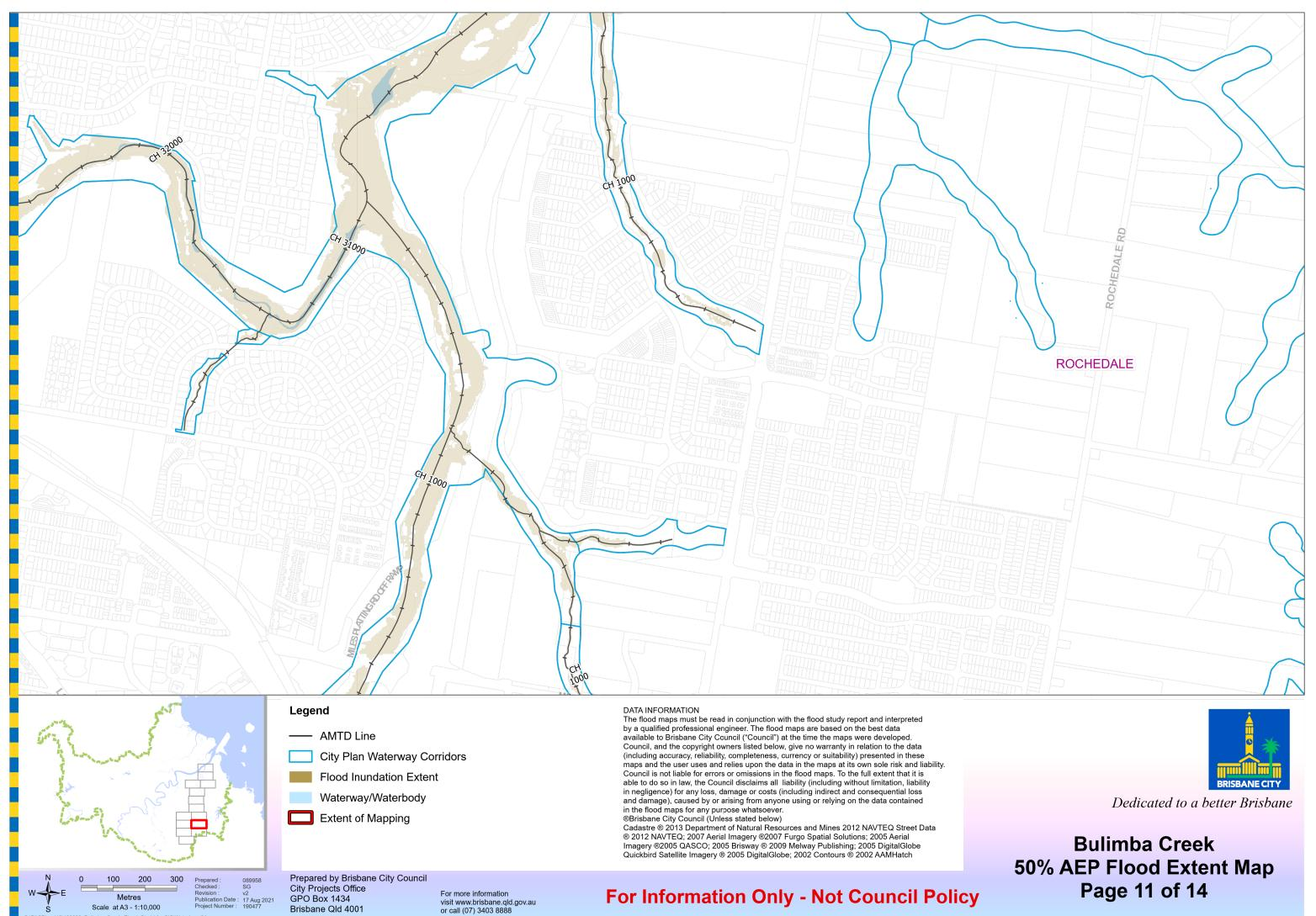
City Projects Office GPO Box 1434 Brisbane Qld 4001

Prepared by Brisbane City Council

For more information visit www.brisbane.qld.gov.au or call (07) 3403 8888



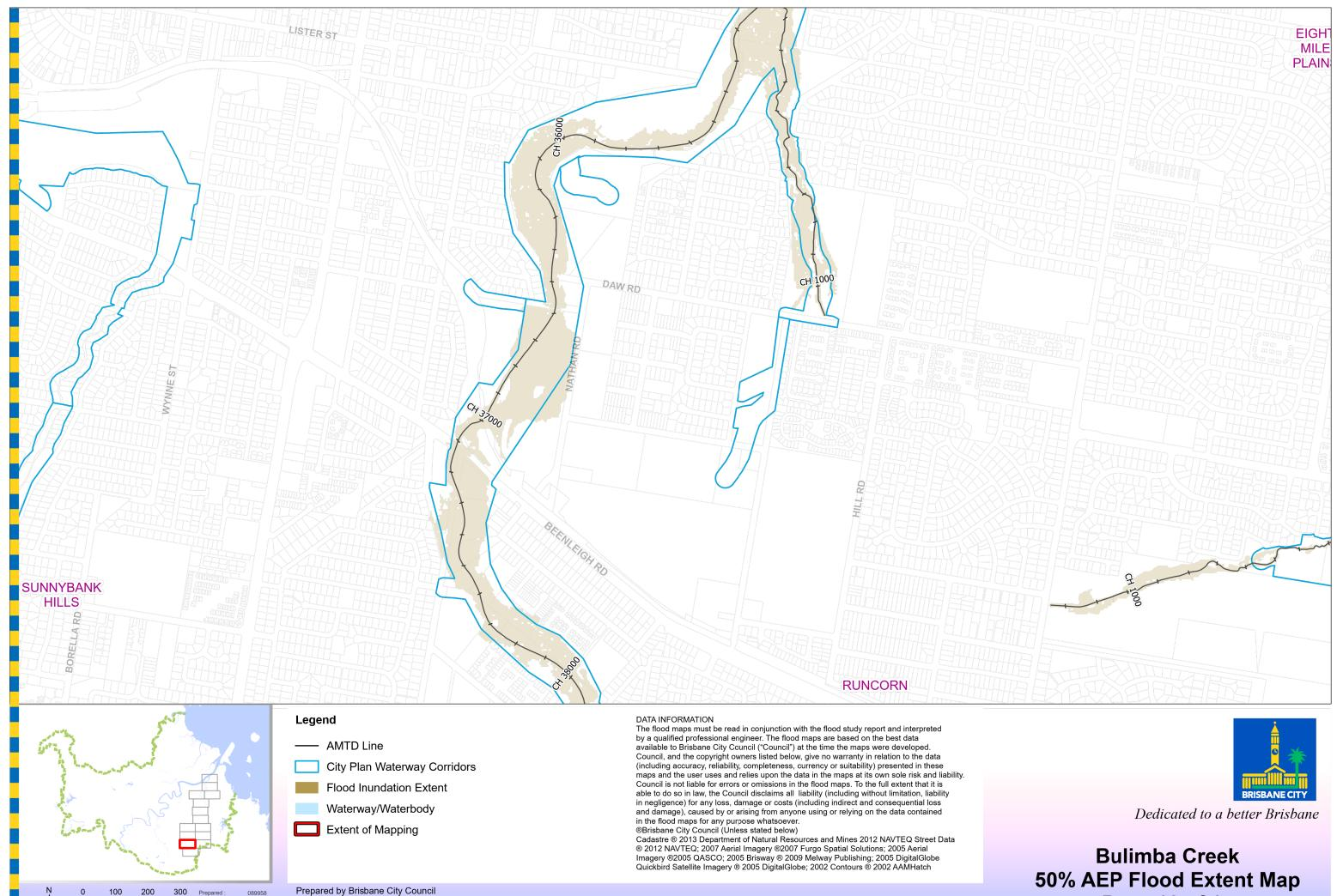
For Information Only - Not Council Policy



Brisbane Qld 4001

For Information Only - Not Council Policy

Page 11 of 14

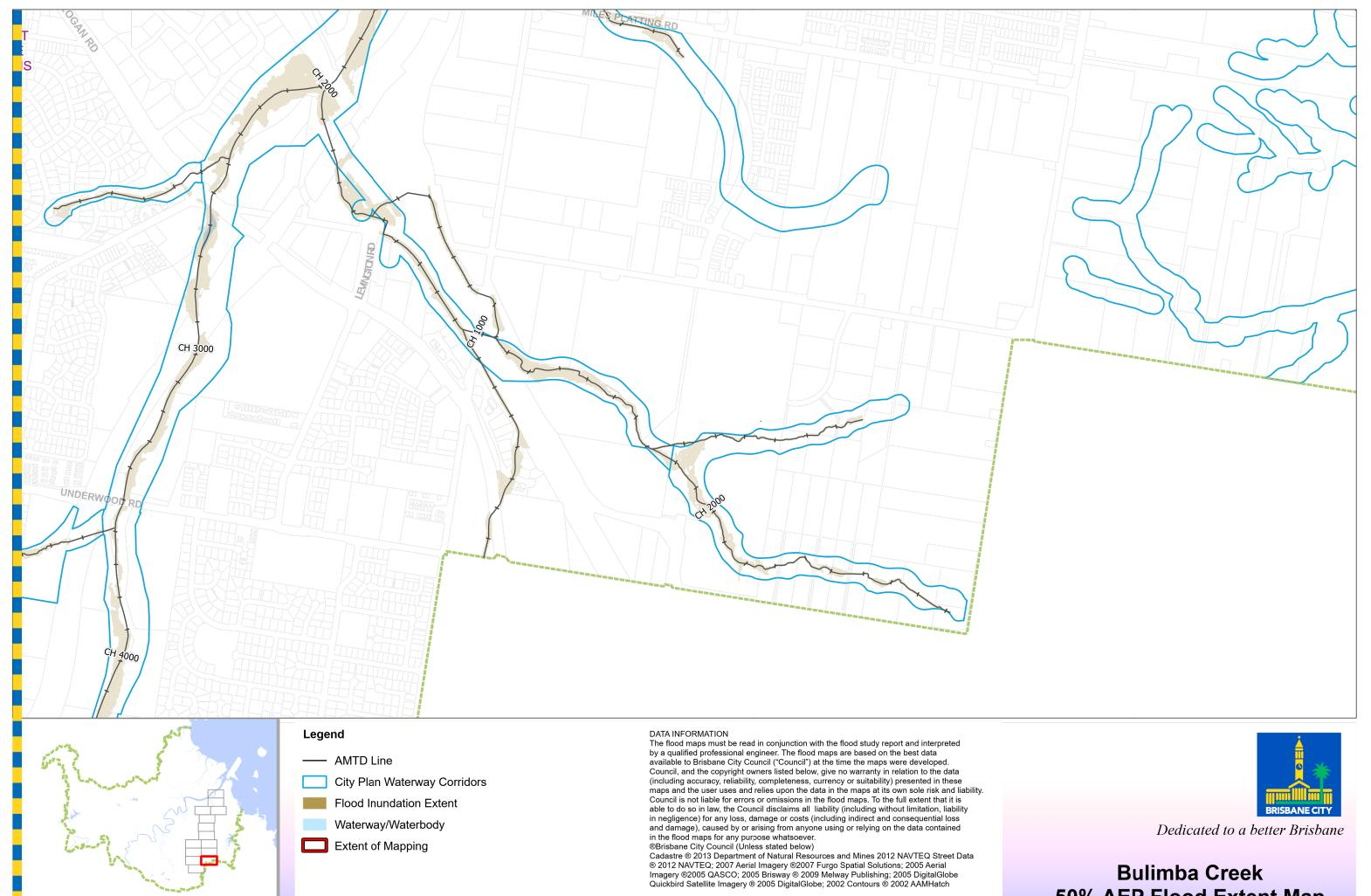


50% AEP Flood Extent Map Page 12 of 14

For more information visit www.brisbane.qld.gov.au or call (07) 3403 8888

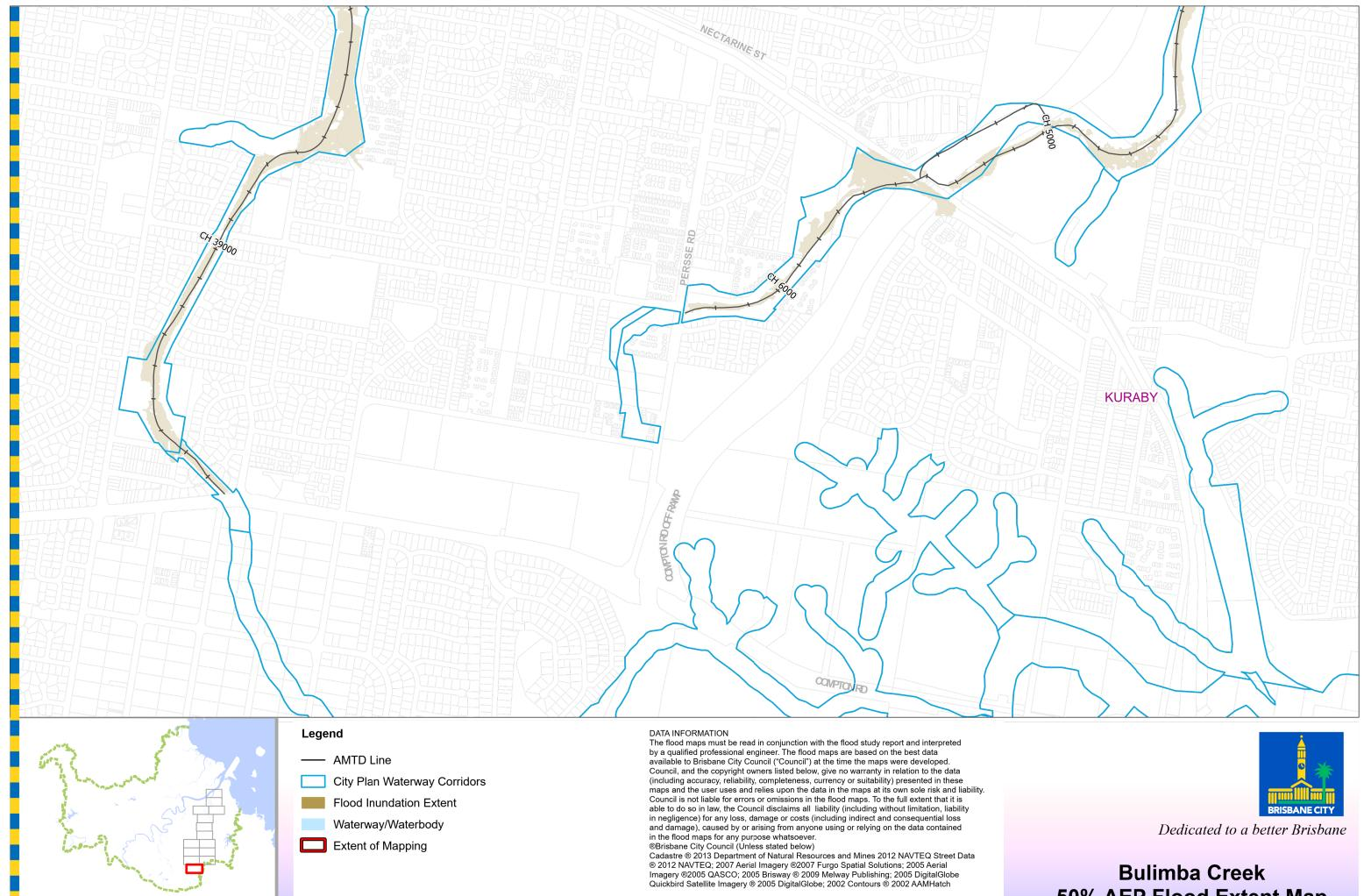
City Projects Office

GPO Box 1434 Brisbane Qld 4001



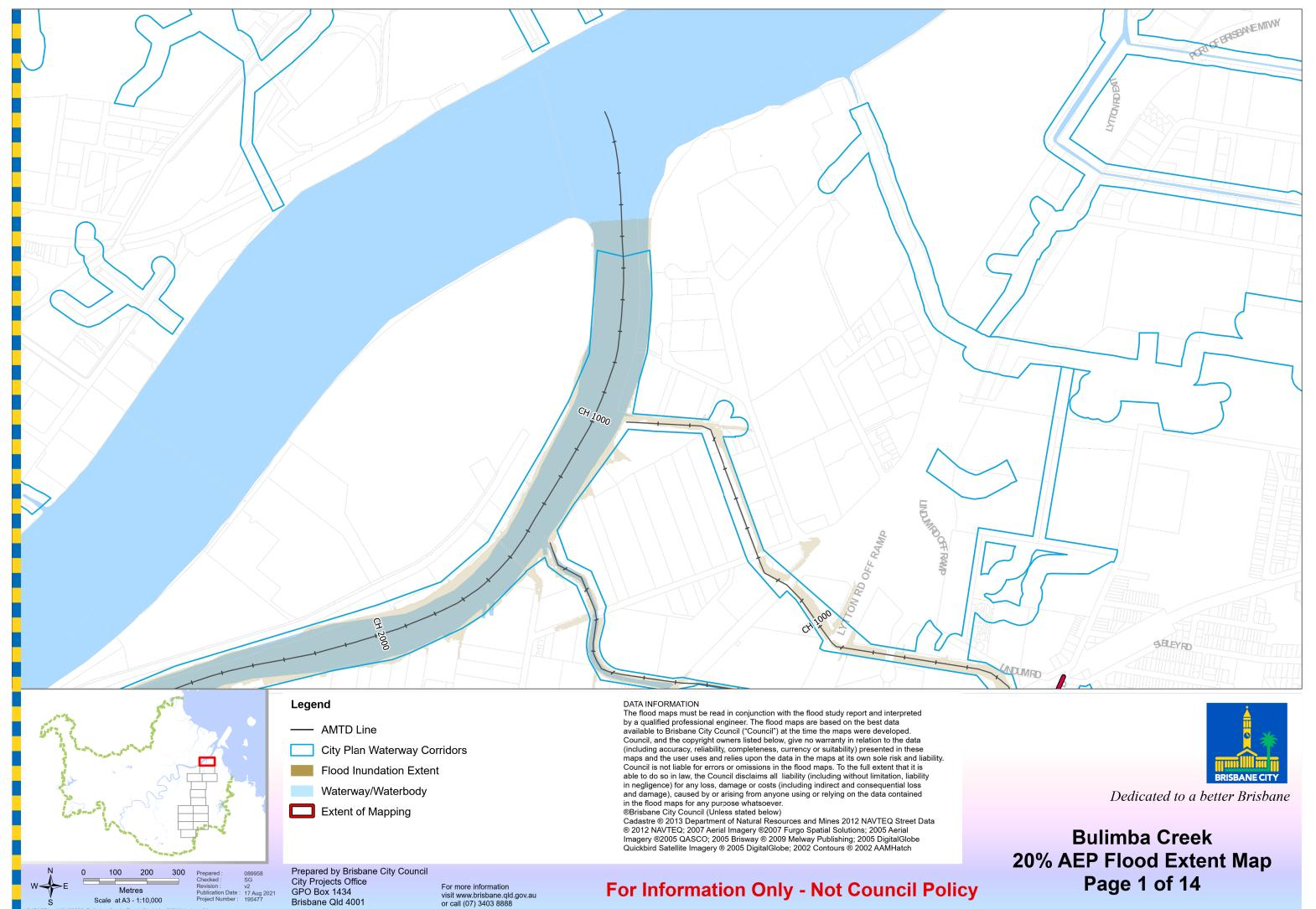
Bulimba Creek 50% AEP Flood Extent Map Page 13 of 14

Prepared by Brisbane City Council



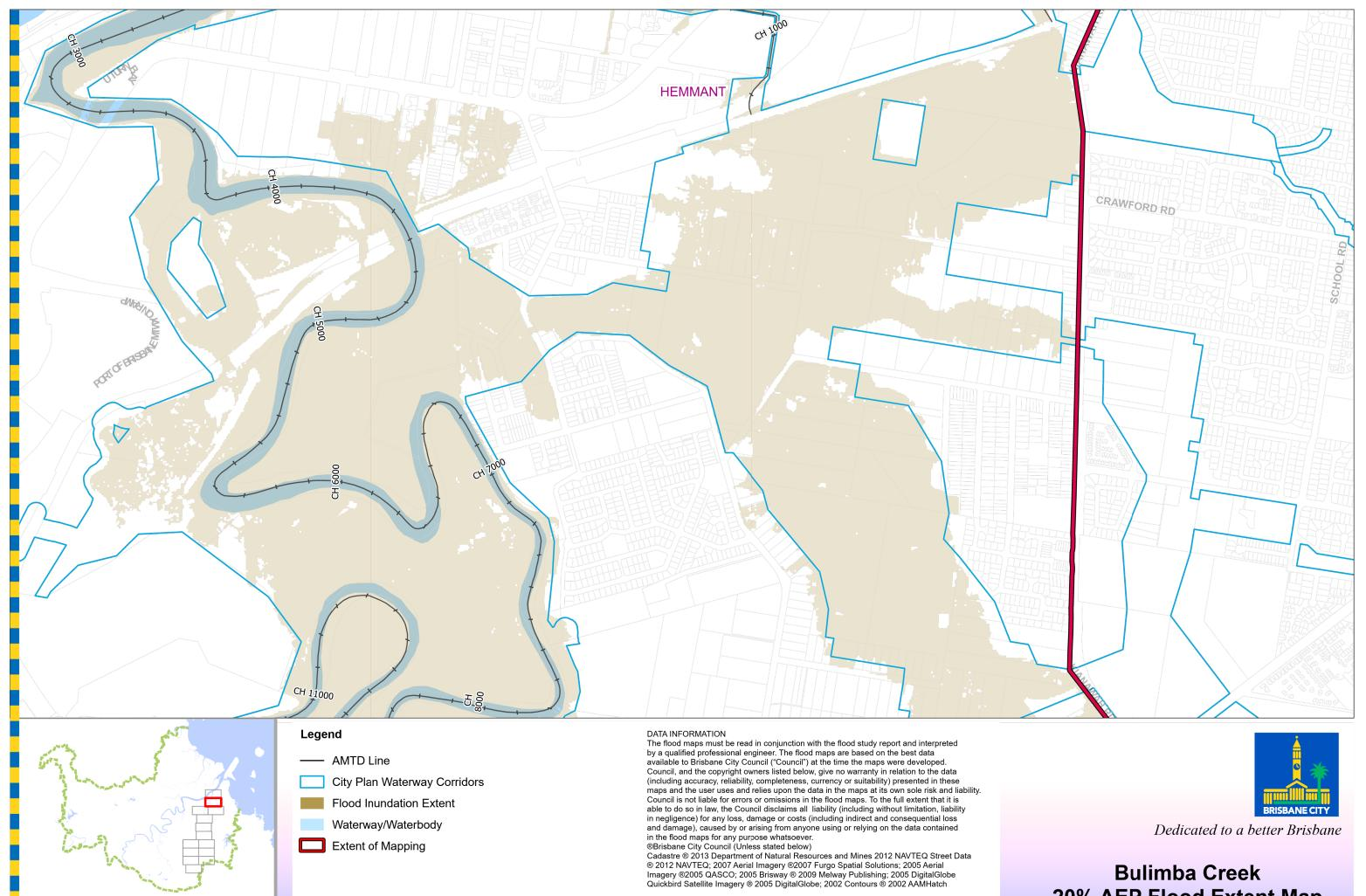
50% AEP Flood Extent Map Page 14 of 14

Prepared by Brisbane City Council



For Information Only - Not Council Policy

Page 1 of 14

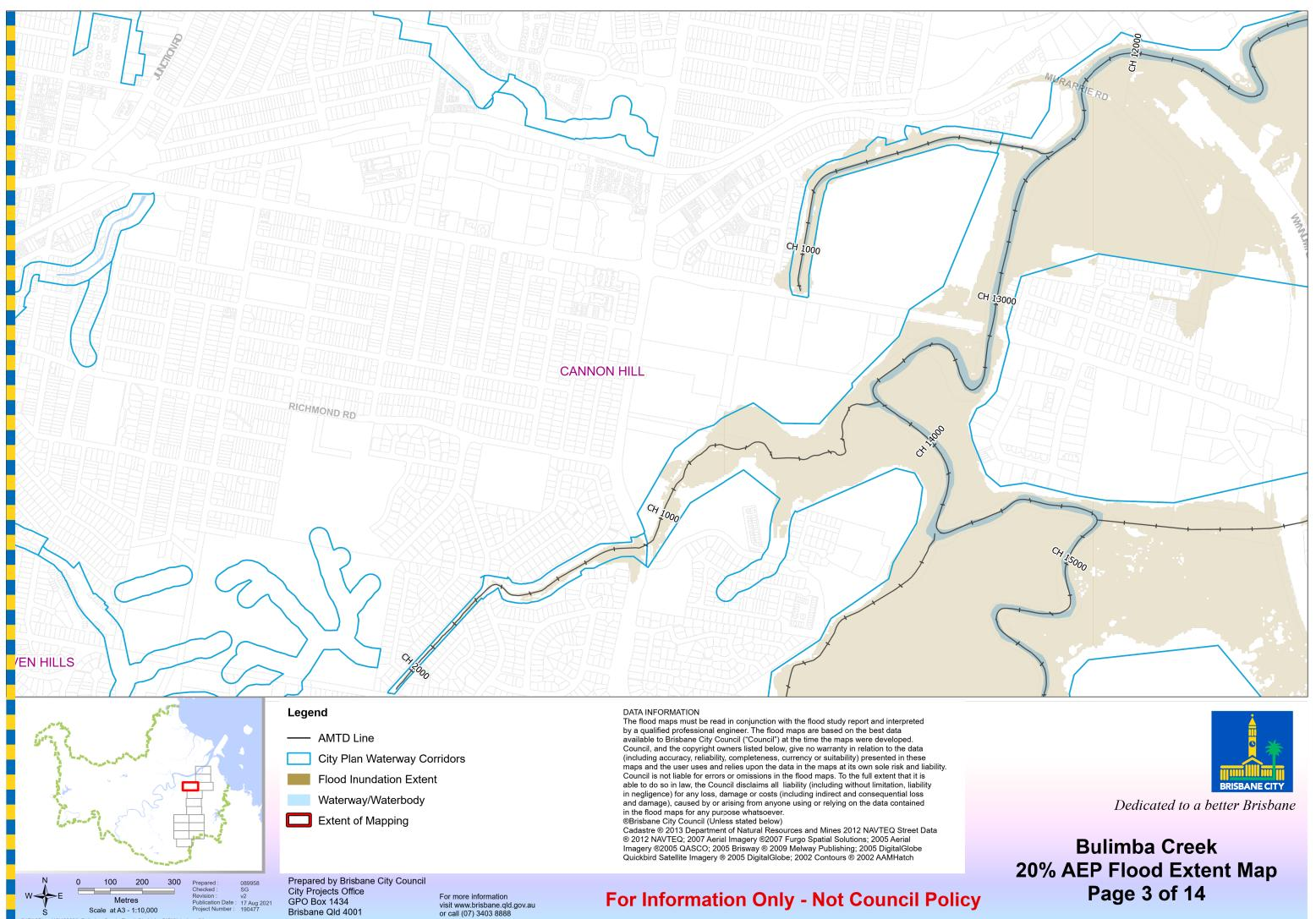


For more information visit www.brisbane.qld.gov.au or call (07) 3403 8888

City Projects Office

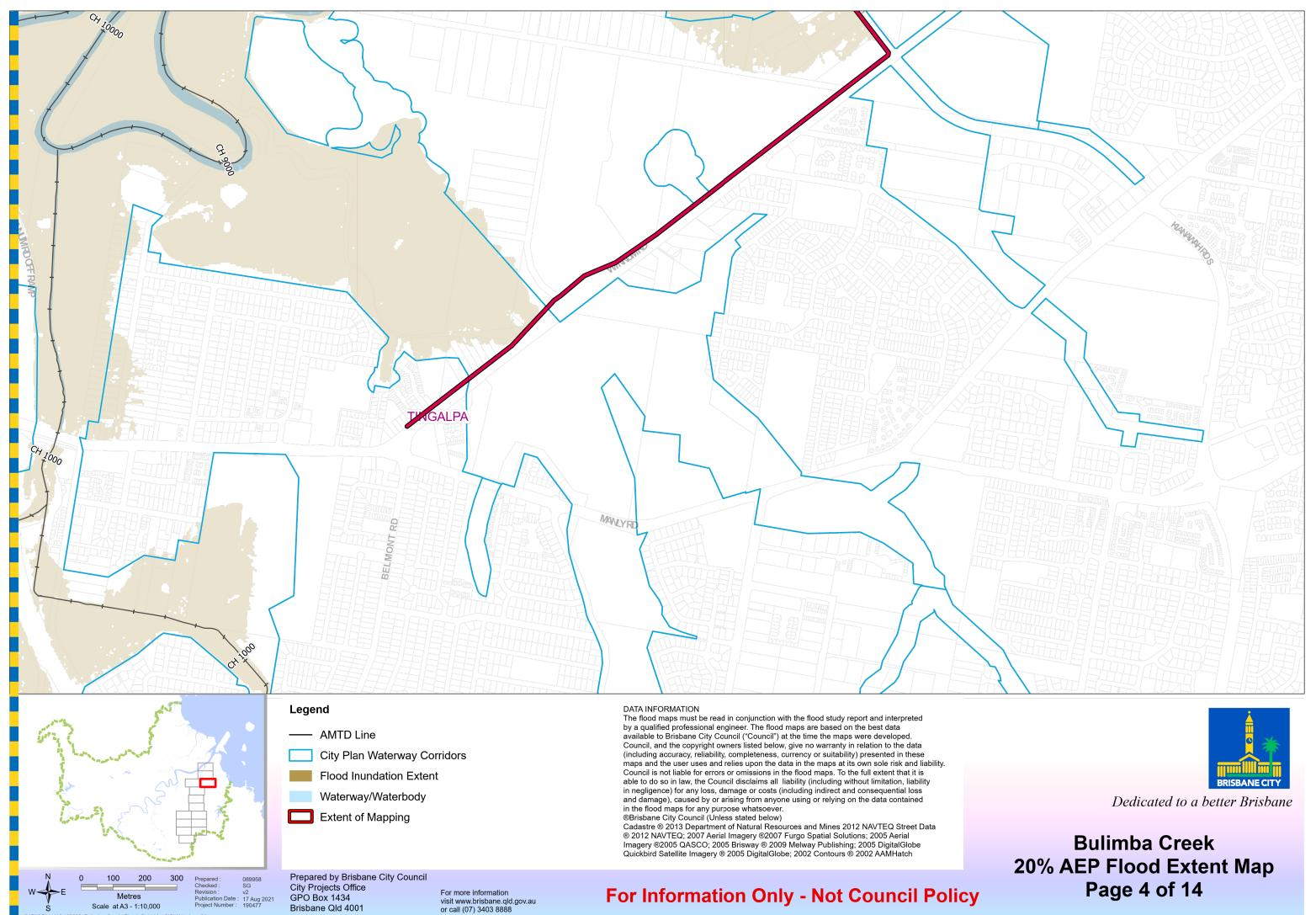
GPO Box 1434 Brisbane Qld 4001 **For Information Only - Not Council Policy**

Bulimba Creek 20% AEP Flood Extent Map Page 2 of 14



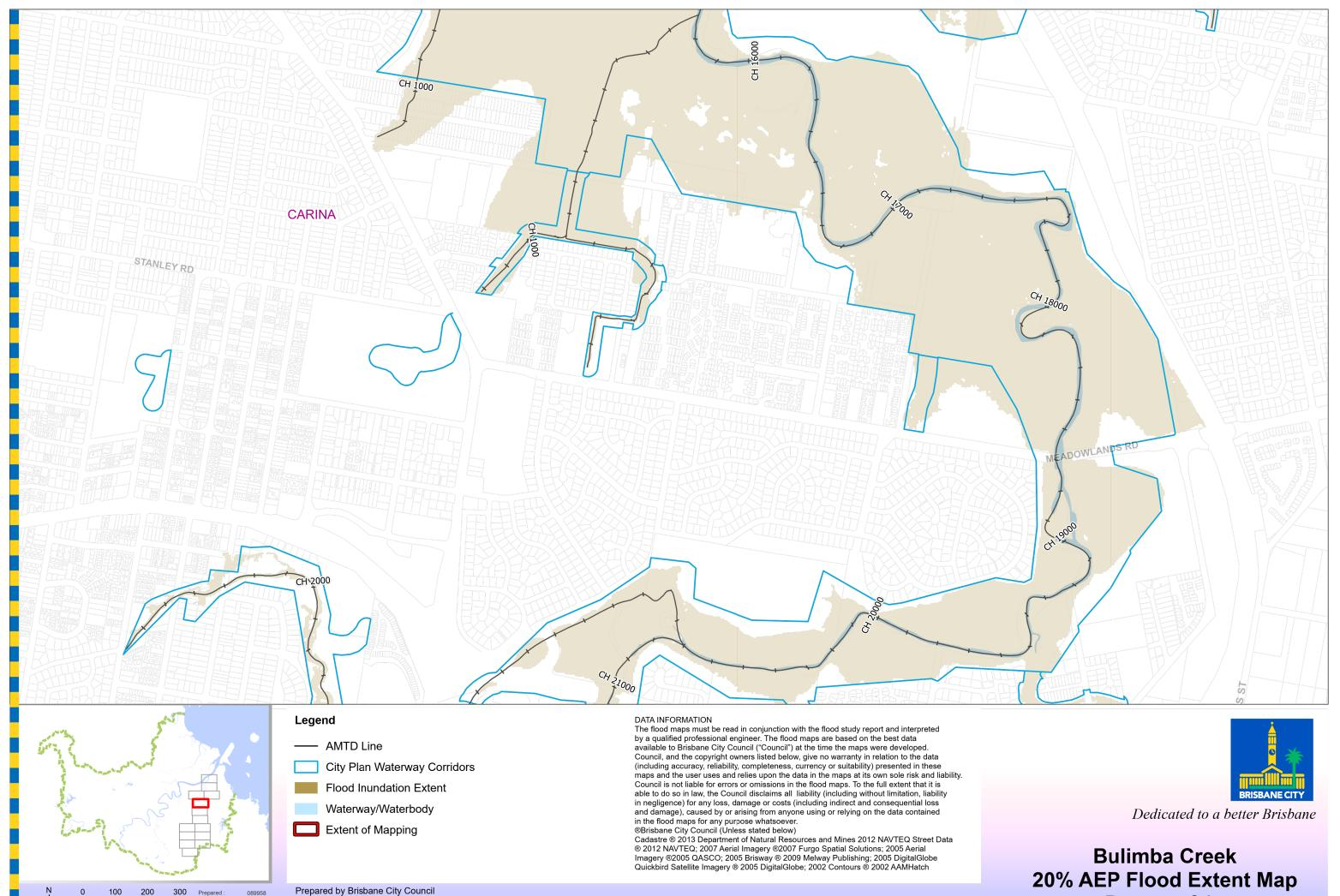
Brisbane Qld 4001

For Information Only - Not Council Policy



For Information Only - Not Council Policy

Page 4 of 14

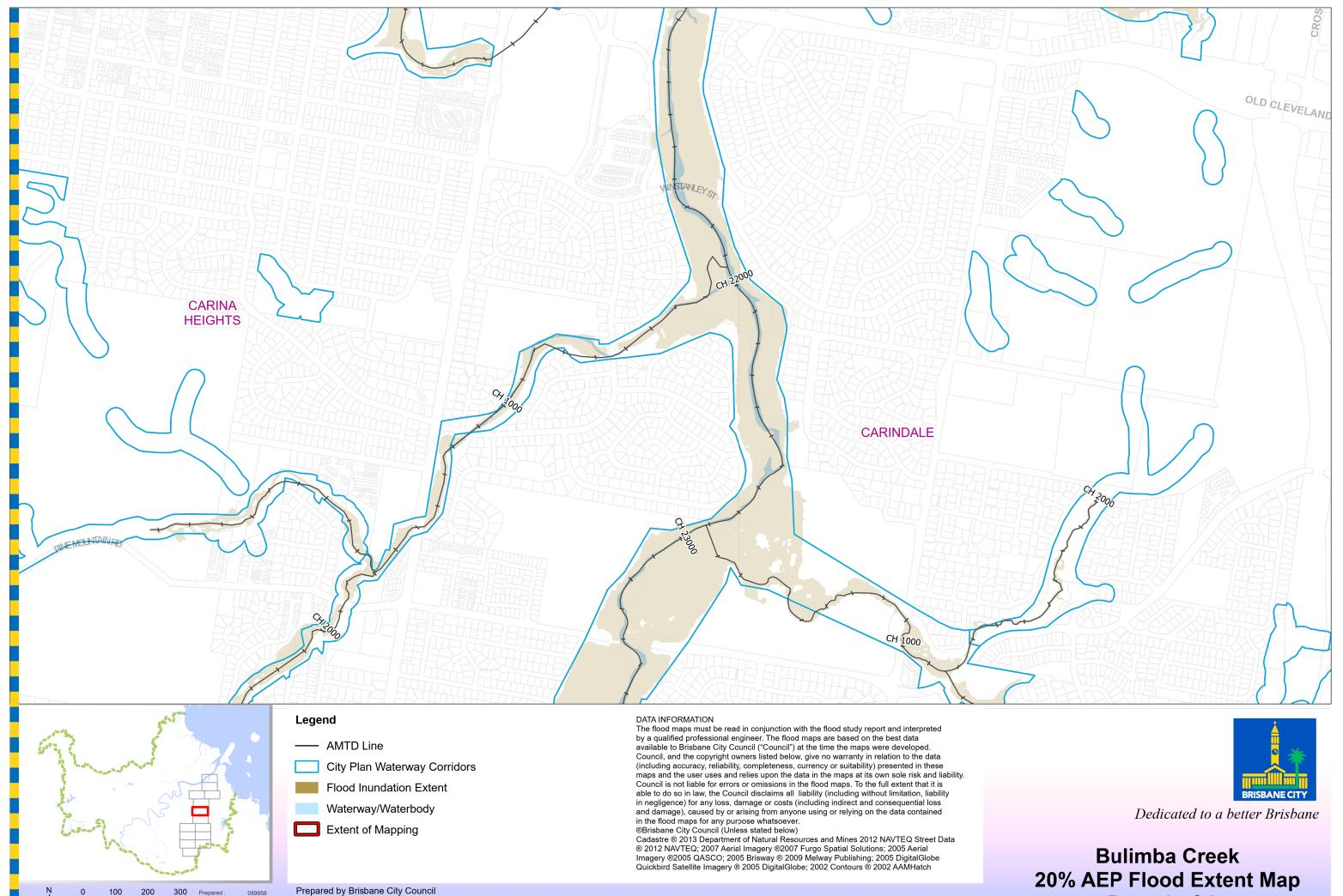


20% AEP Flood Extent Map **Page 5 of 14**

For more information visit www.brisbane.qld.gov.au or call (07) 3403 8888

City Projects Office

GPO Box 1434

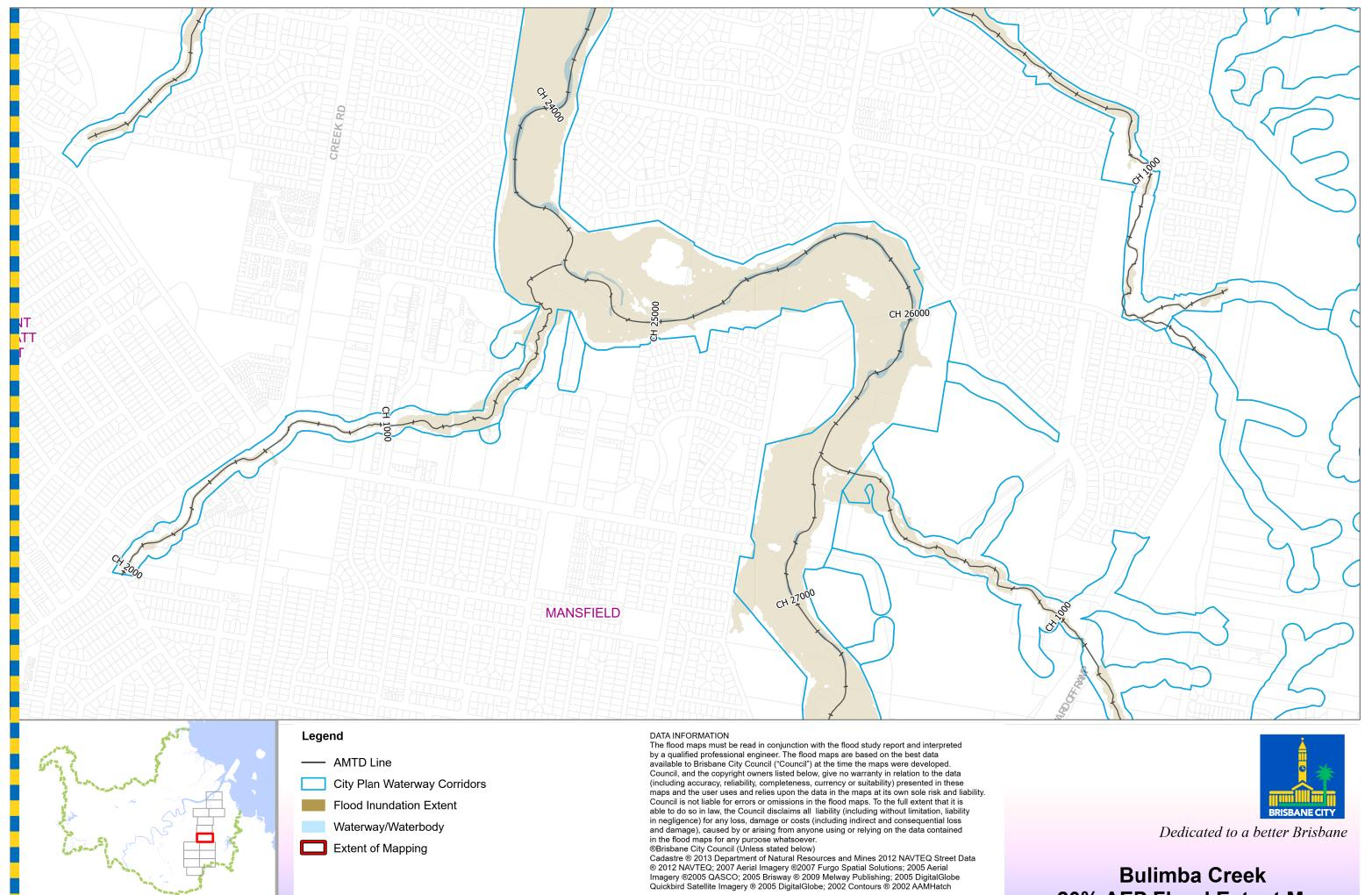


City Projects Office

GPO Box 1434 Brisbane Qld 4001 For more information visit www.brisbane.qld.gov.au or call (07) 3403 8888

For Information Only - Not Council Policy

Page 6 of 14

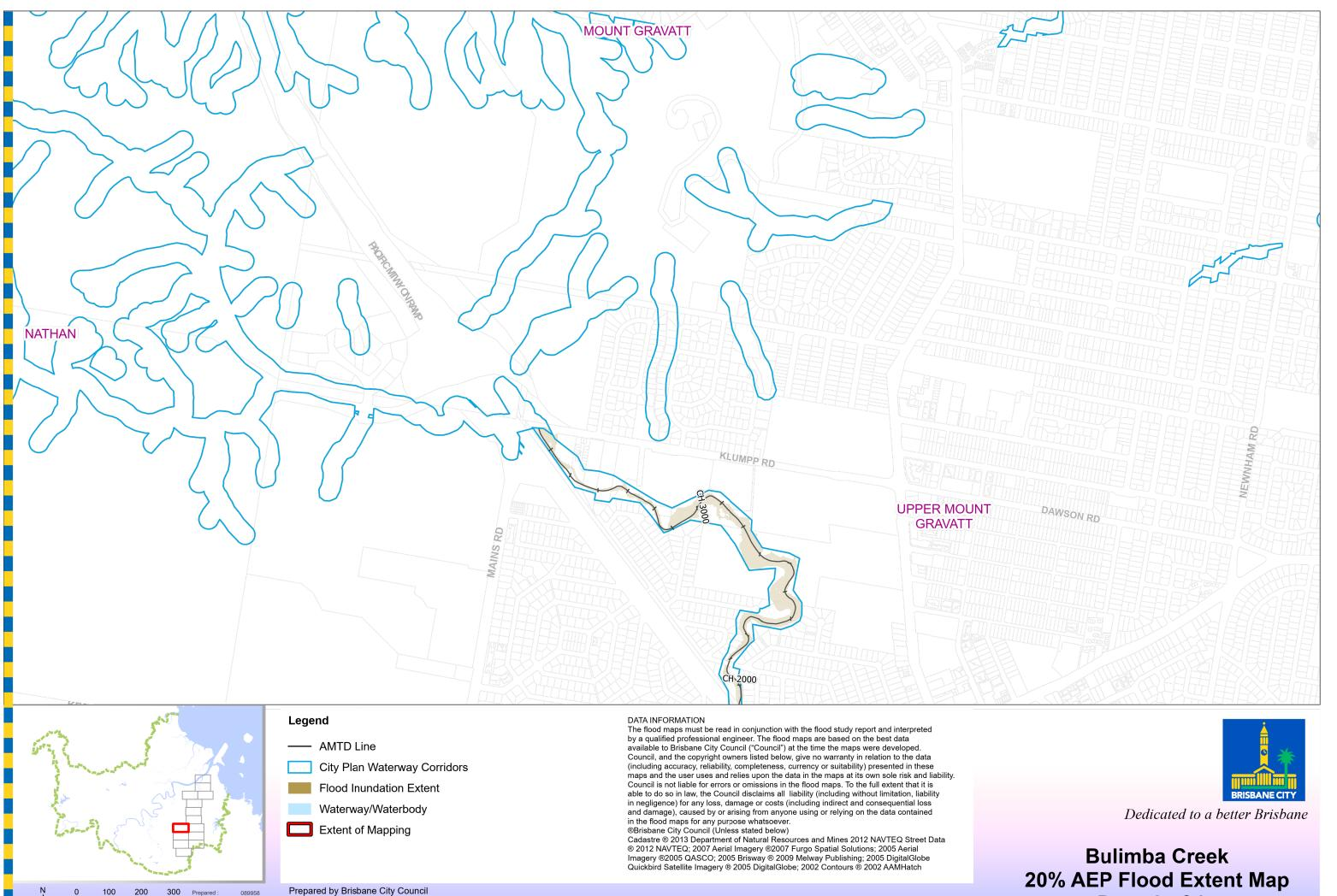


For more information visit www.brisbane.qld.gov.au or call (07) 3403 8888

City Projects Office

GPO Box 1434 Brisbane Qld 4001 **For Information Only - Not Council Policy**

Bulimba Creek 20% AEP Flood Extent Map Page 7 of 14

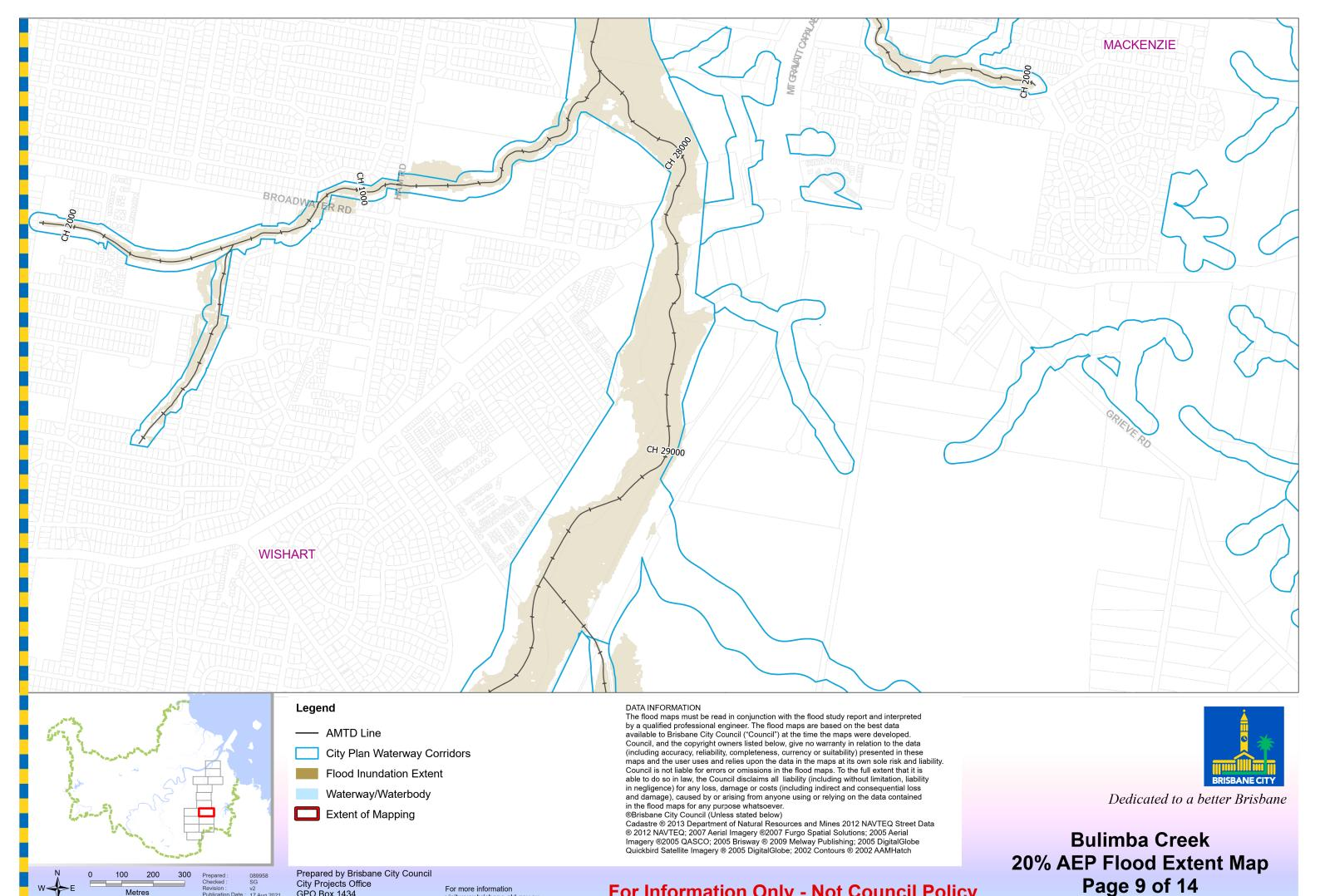


City Projects Office

GPO Box 1434 Brisbane Qld 4001 For more information visit www.brisbane.qld.gov.au or call (07) 3403 8888

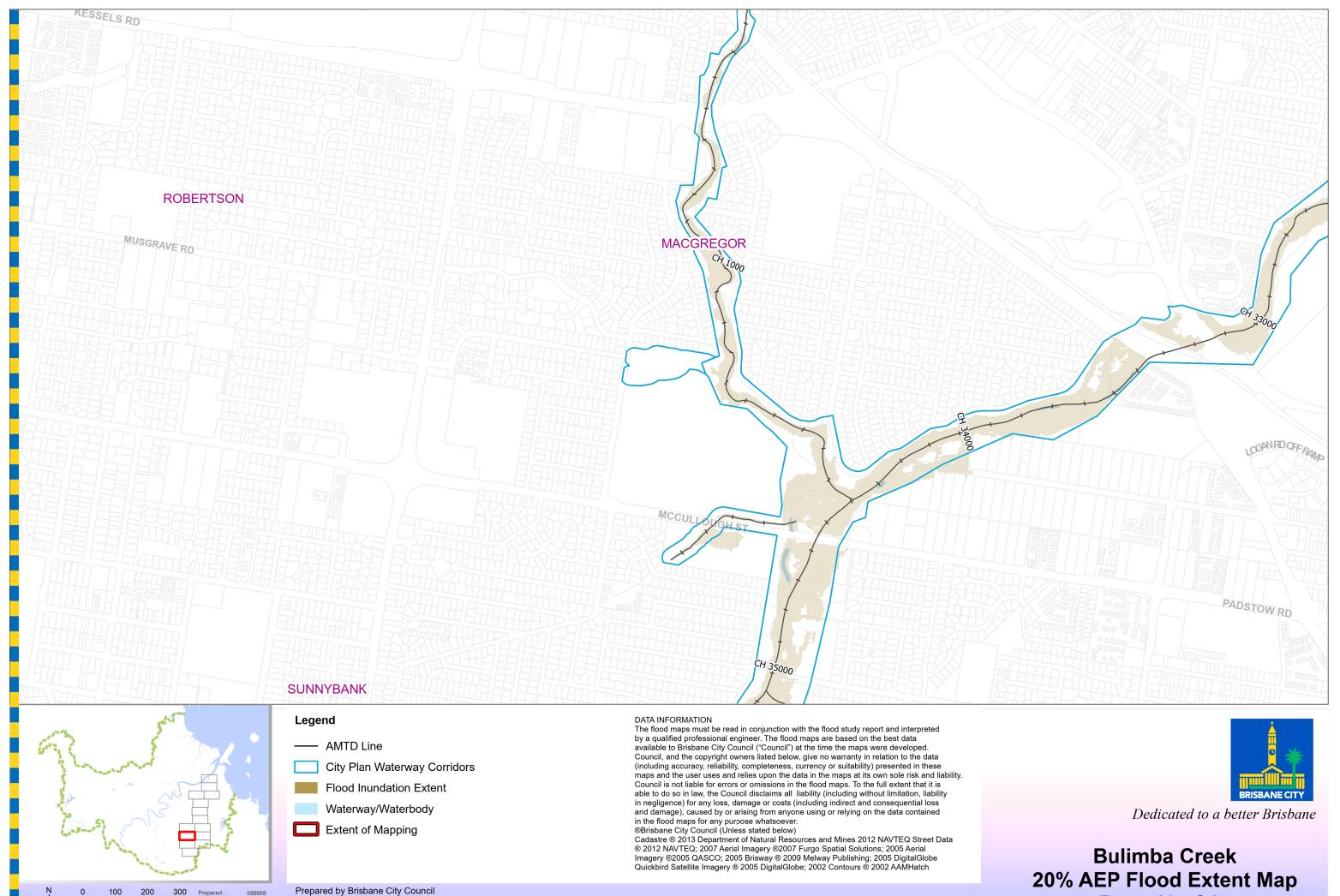
For Information Only - Not Council Policy

Page 8 of 14



For more information visit www.brisbane.qld.gov.au or call (07) 3403 8888

GPO Box 1434 Brisbane Qld 4001 **For Information Only - Not Council Policy**

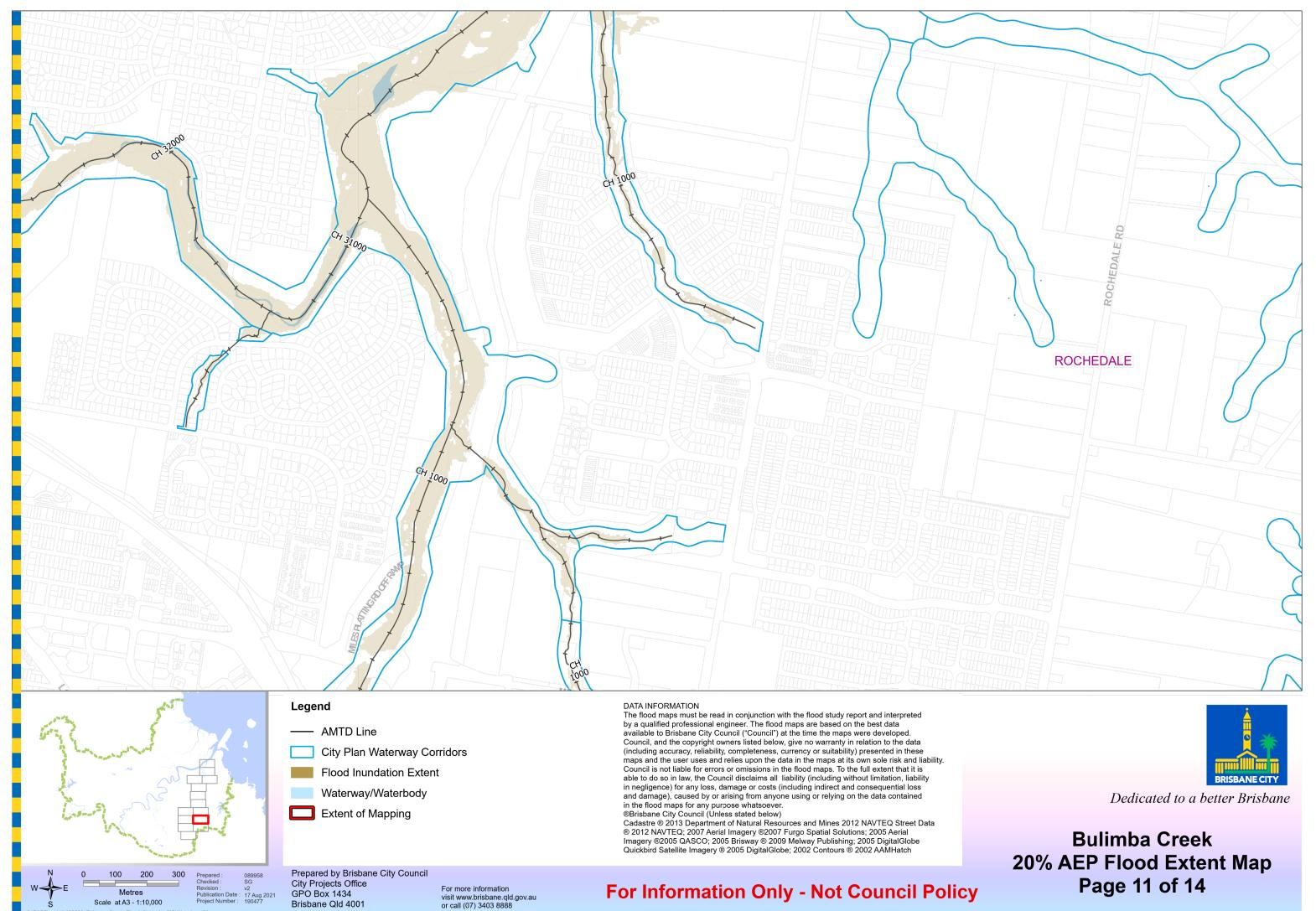


City Projects Office

GPO Box 1434 Brisbane Qld 4001 For more information visit www.brisbane.qld.gov.au

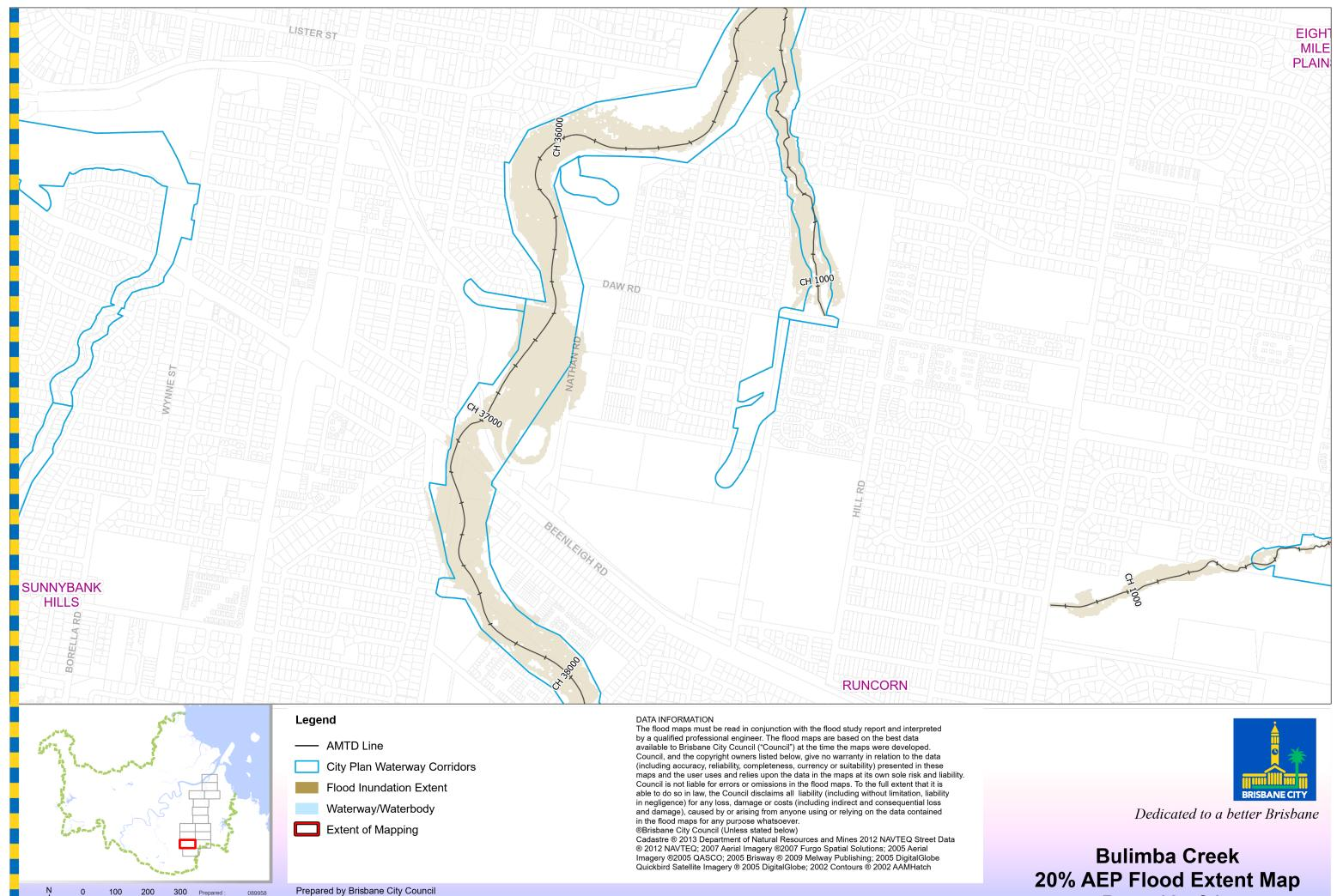
For Information Only - Not Council Policy

Page 10 of 14



For Information Only - Not Council Policy

Page 11 of 14

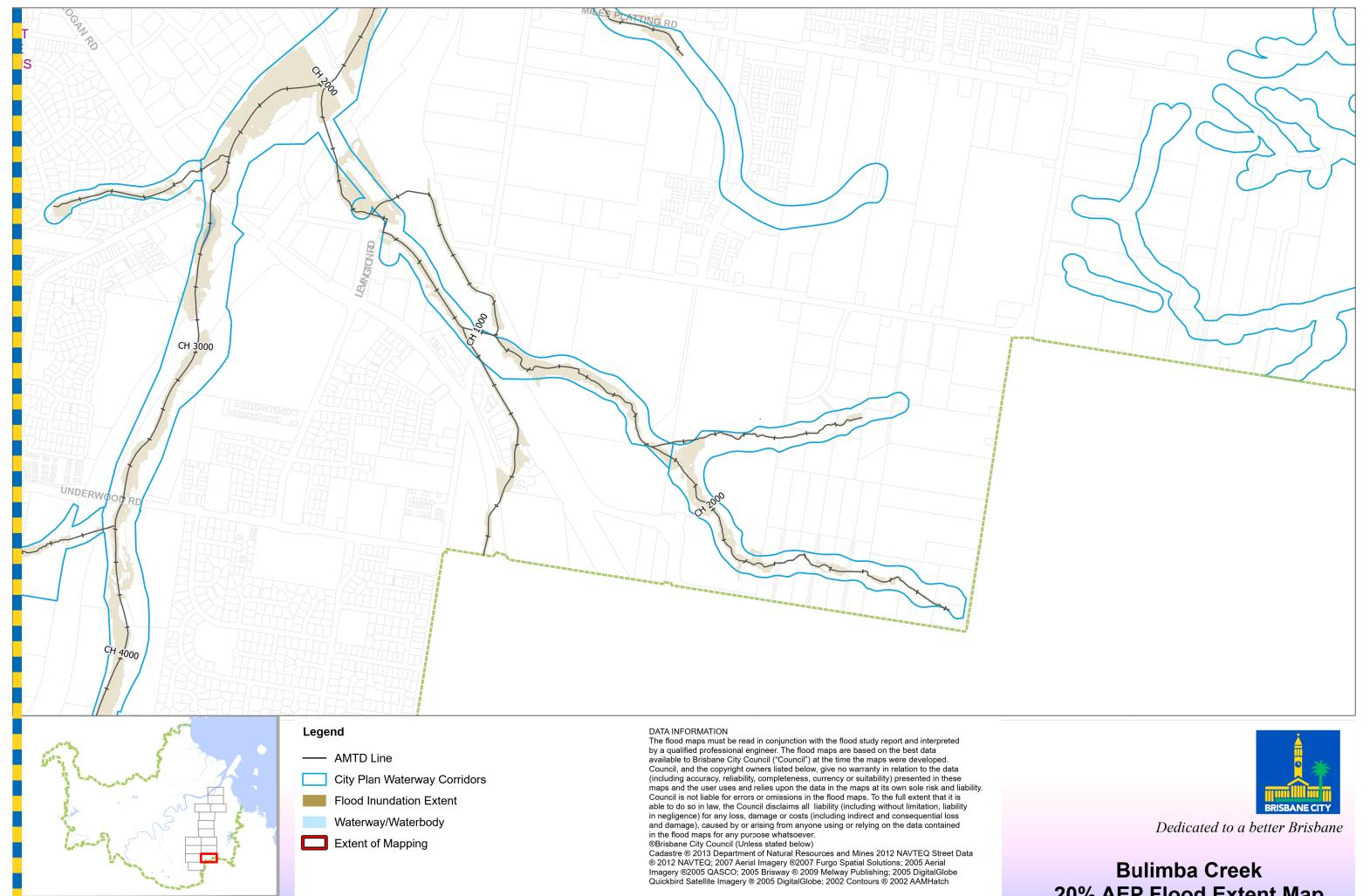


20% AEP Flood Extent Map Page 12 of 14

For more information visit www.brisbane.qld.gov.au or call (07) 3403 8888

City Projects Office

GPO Box 1434 Brisbane Qld 4001

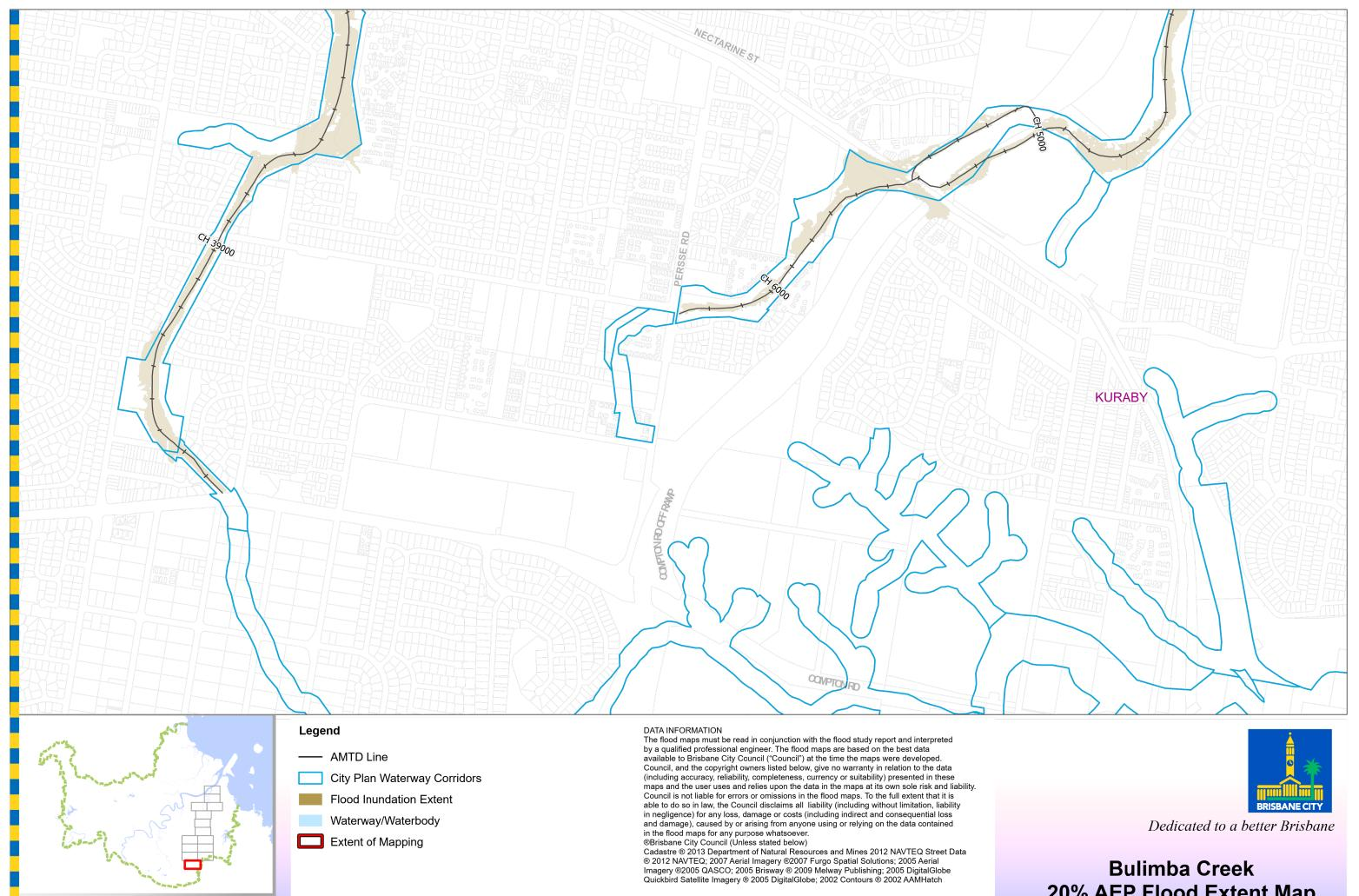


For more information visit www.brisbane.qld.gov.au or call (07) 3403 8888

City Projects Office

GPO Box 1434 Brisbane Qld 4001 For Information Only - Not Council Policy

Bulimba Creek 20% AEP Flood Extent Map Page 13 of 14

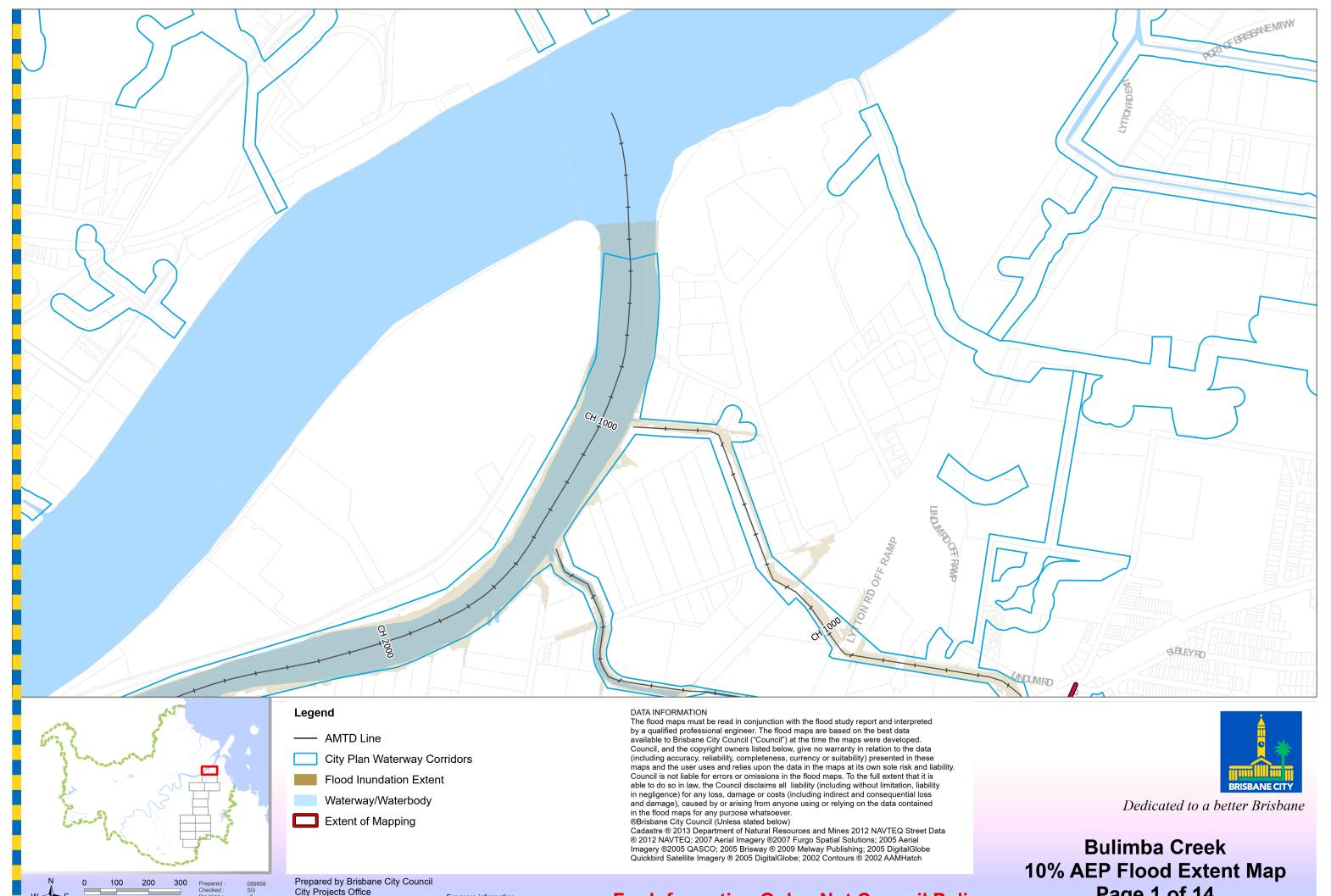


For more information visit www.brisbane.qld.gov.au or call (07) 3403 8888

City Projects Office

GPO Box 1434 Brisbane Qld 4001 **For Information Only - Not Council Policy**

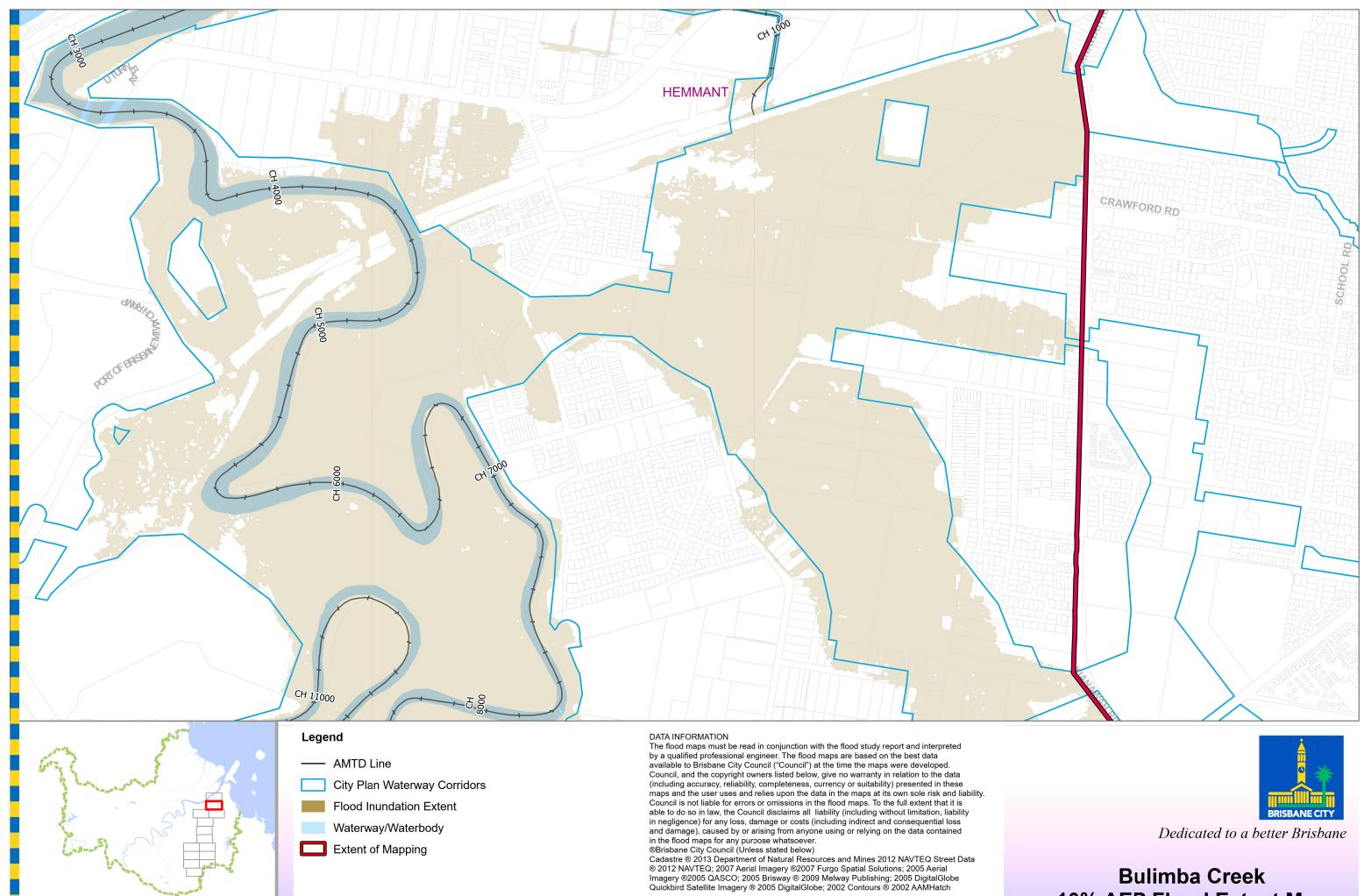
20% AEP Flood Extent Map Page 14 of 14



For more information visit www.brisbane.qld.gov.au or call (07) 3403 8888

GPO Box 1434 Brisbane Qld 4001 **For Information Only - Not Council Policy**

Page 1 of 14

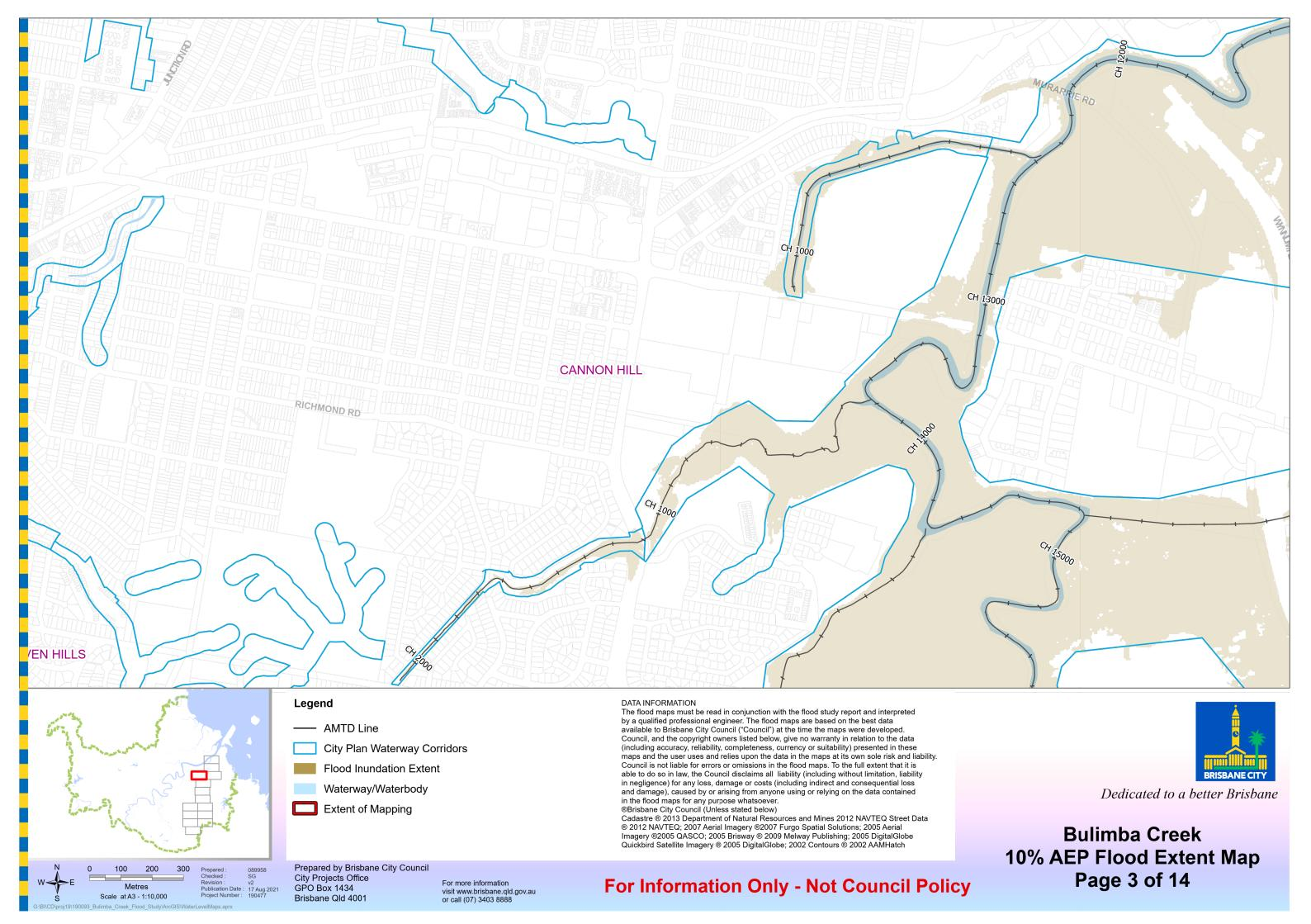


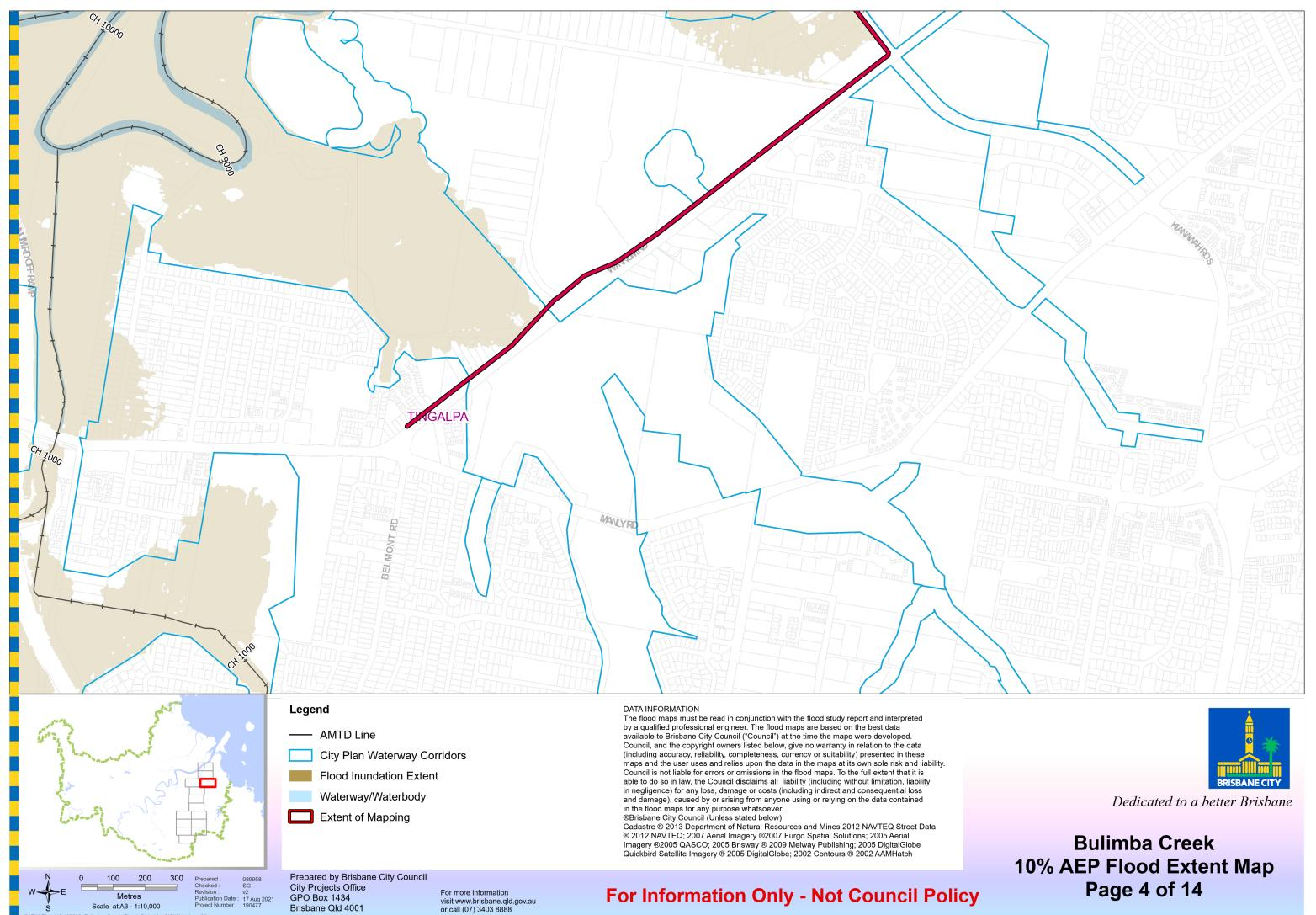
For more information visit www.brisbane.qld.gov.au or call (07) 3403 8888

City Projects Office

GPO Box 1434 Brisbane Qld 4001 **For Information Only - Not Council Policy**

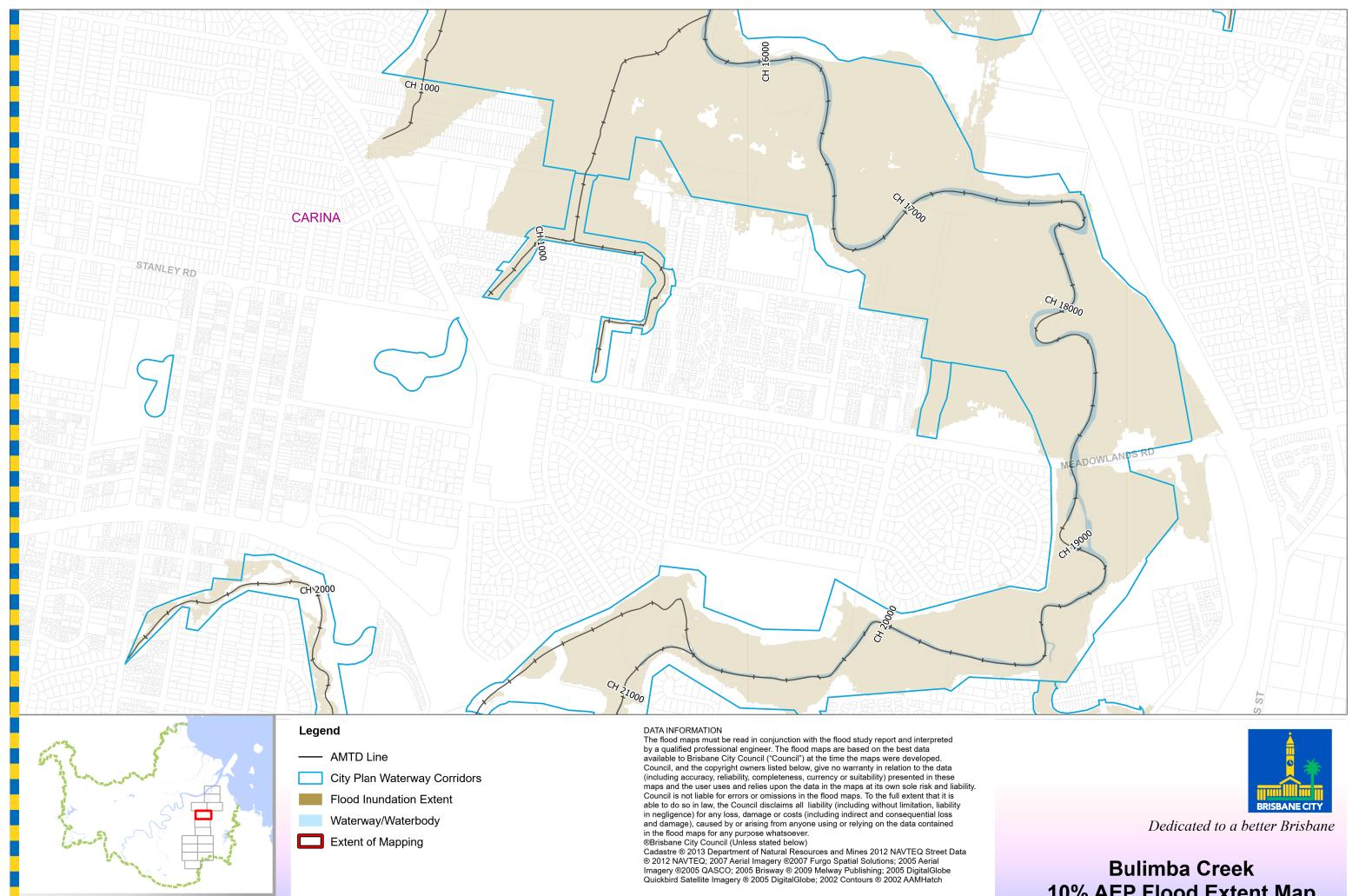
Bulimba Creek 10% AEP Flood Extent Map Page 2 of 14





For Information Only - Not Council Policy

Page 4 of 14



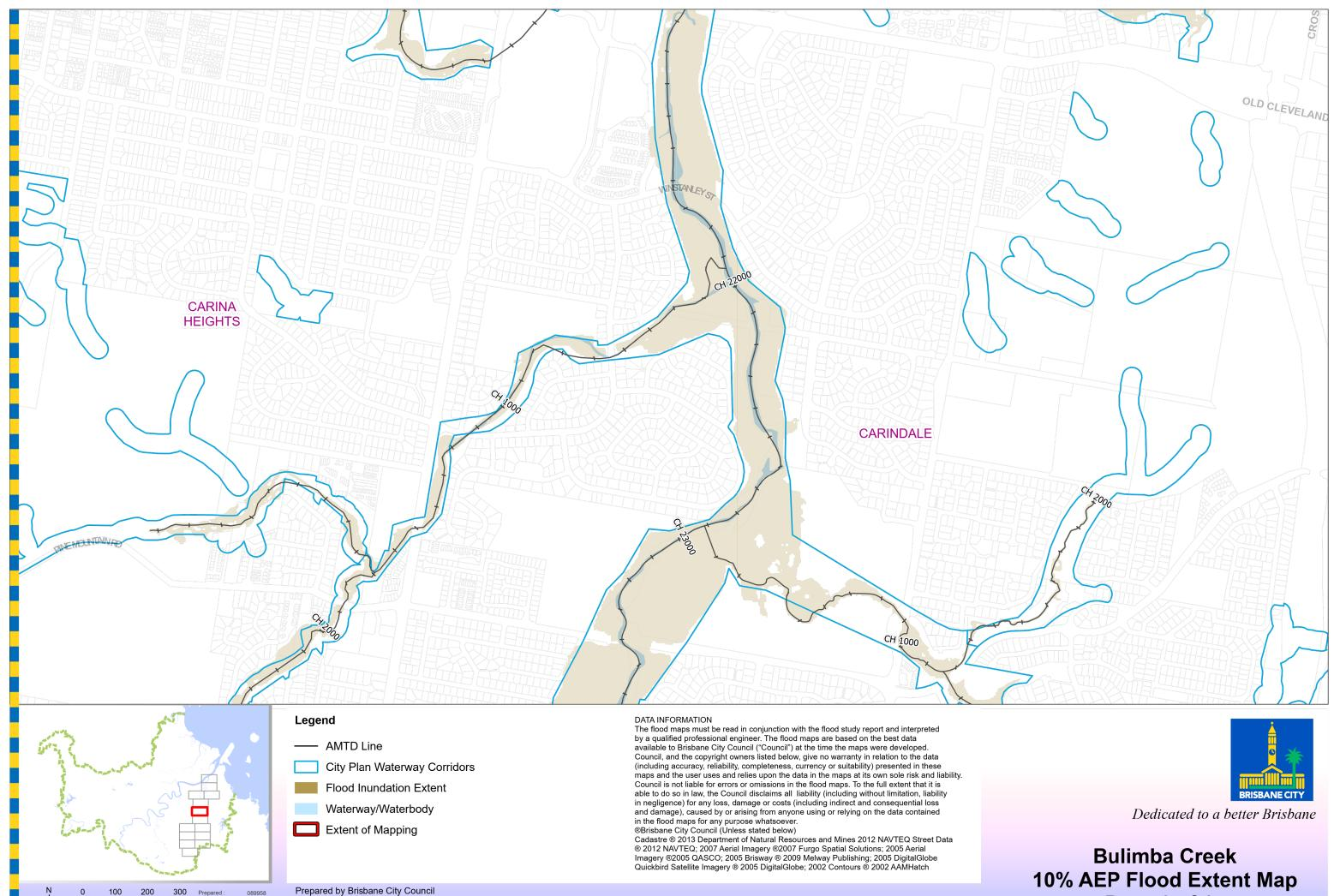
Prepared by Brisbane City Council

For more information visit www.brisbane.qld.gov.au or call (07) 3403 8888

City Projects Office

GPO Box 1434 Brisbane Qld 4001 **For Information Only - Not Council Policy**

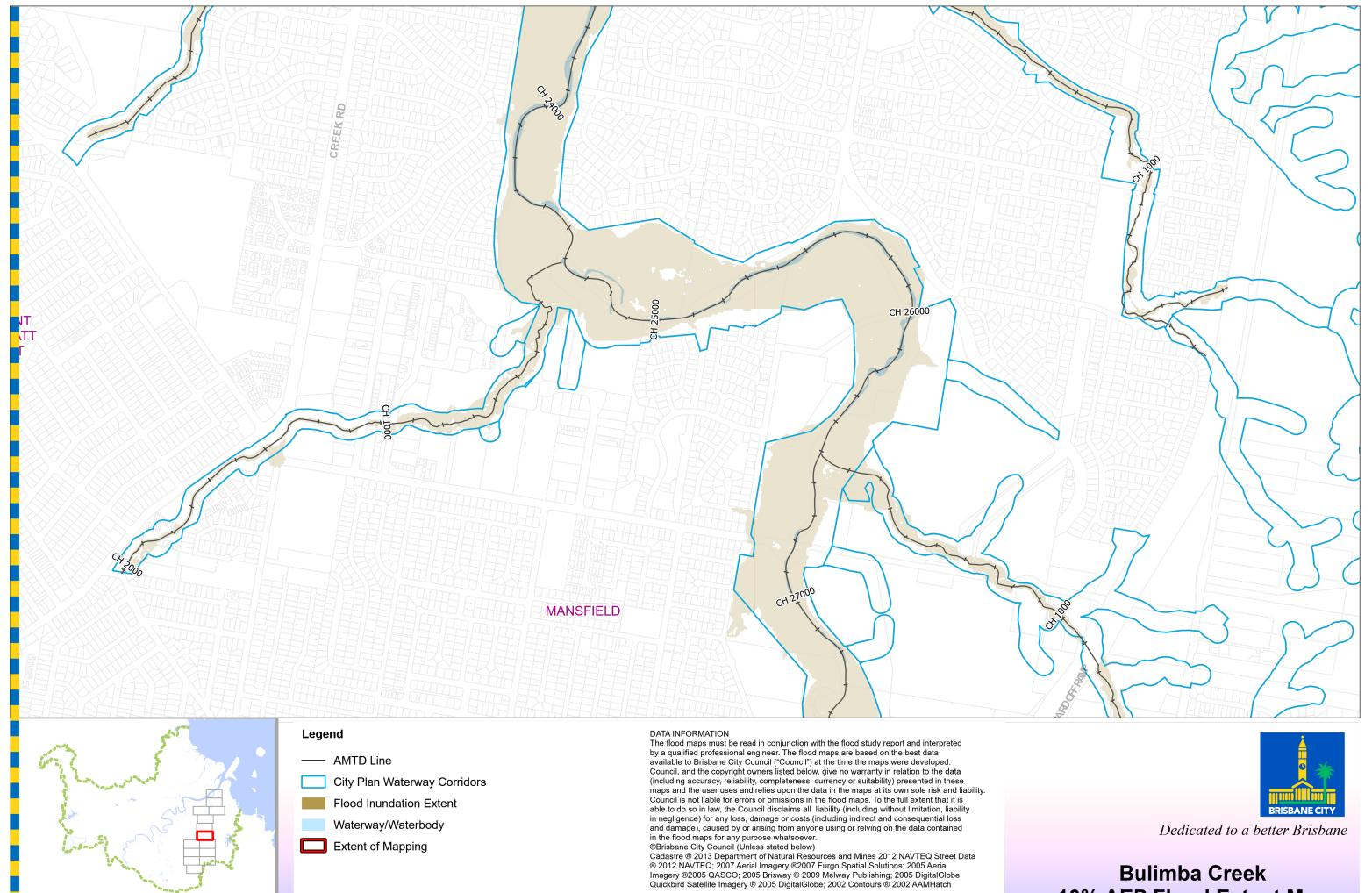
10% AEP Flood Extent Map **Page 5 of 14**



GPO Box 1434 Brisbane Qld 4001 For more information visit www.brisbane.qld.gov.au or call (07) 3403 8888

For Information Only - Not Council Policy

10% AEP Flood Extent Map Page 6 of 14

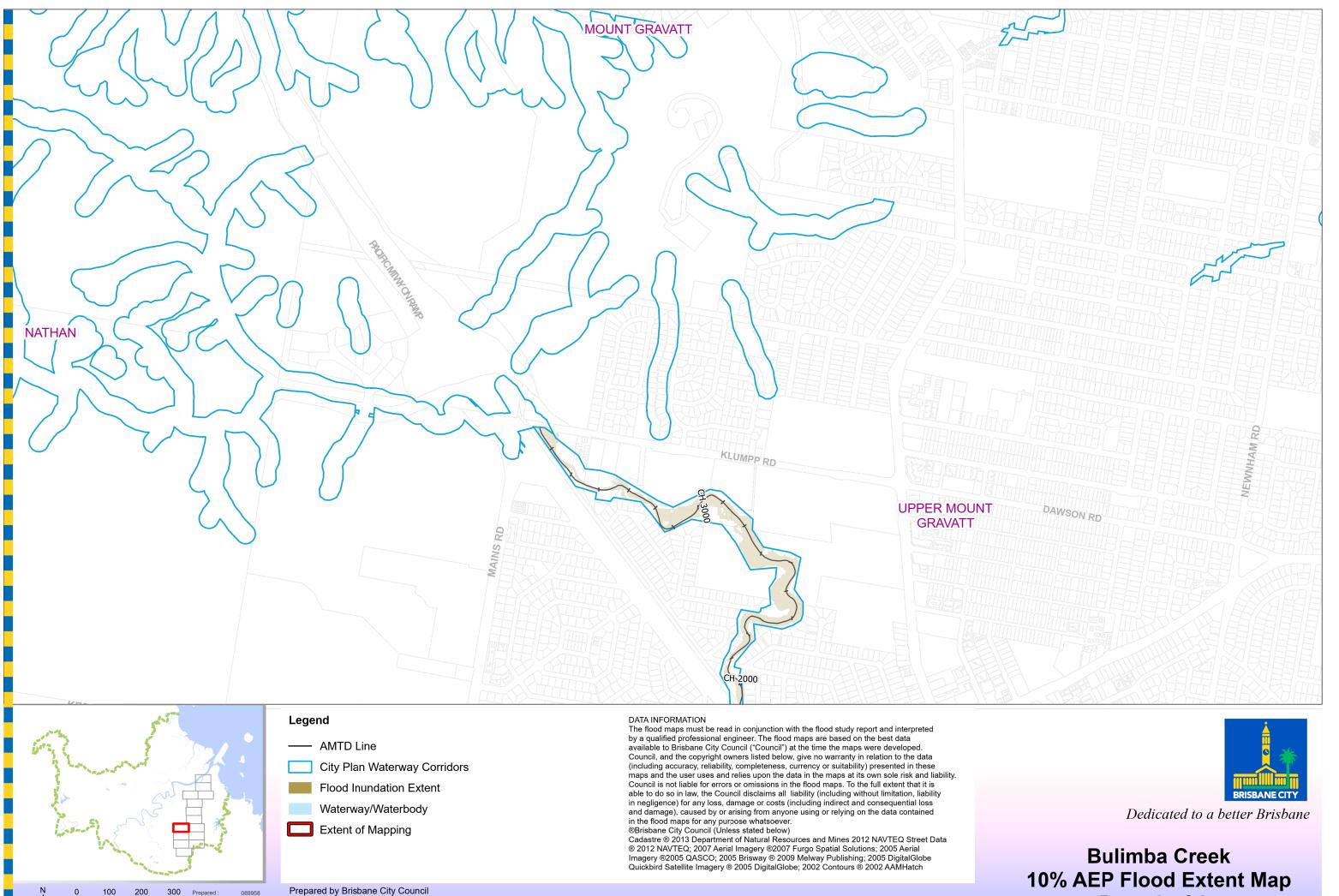


10% AEP Flood Extent Map **Page 7 of 14**

Prepared by Brisbane City Council

For more information visit www.brisbane.qld.gov.au or call (07) 3403 8888

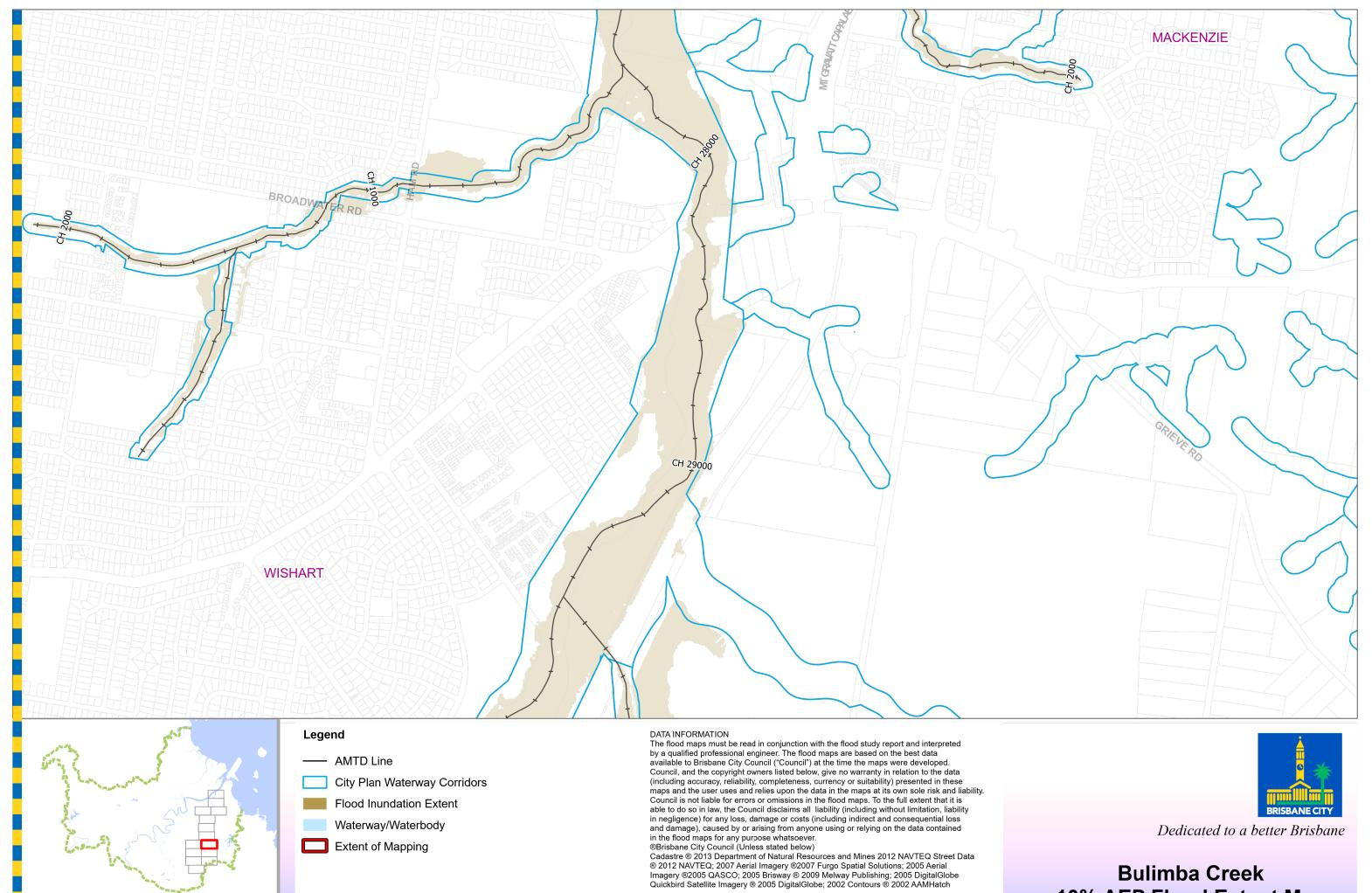
City Projects Office



GPO Box 1434 Brisbane Qld 4001 For more information visit www.brisbane.qld.gov.au or call (07) 3403 8888

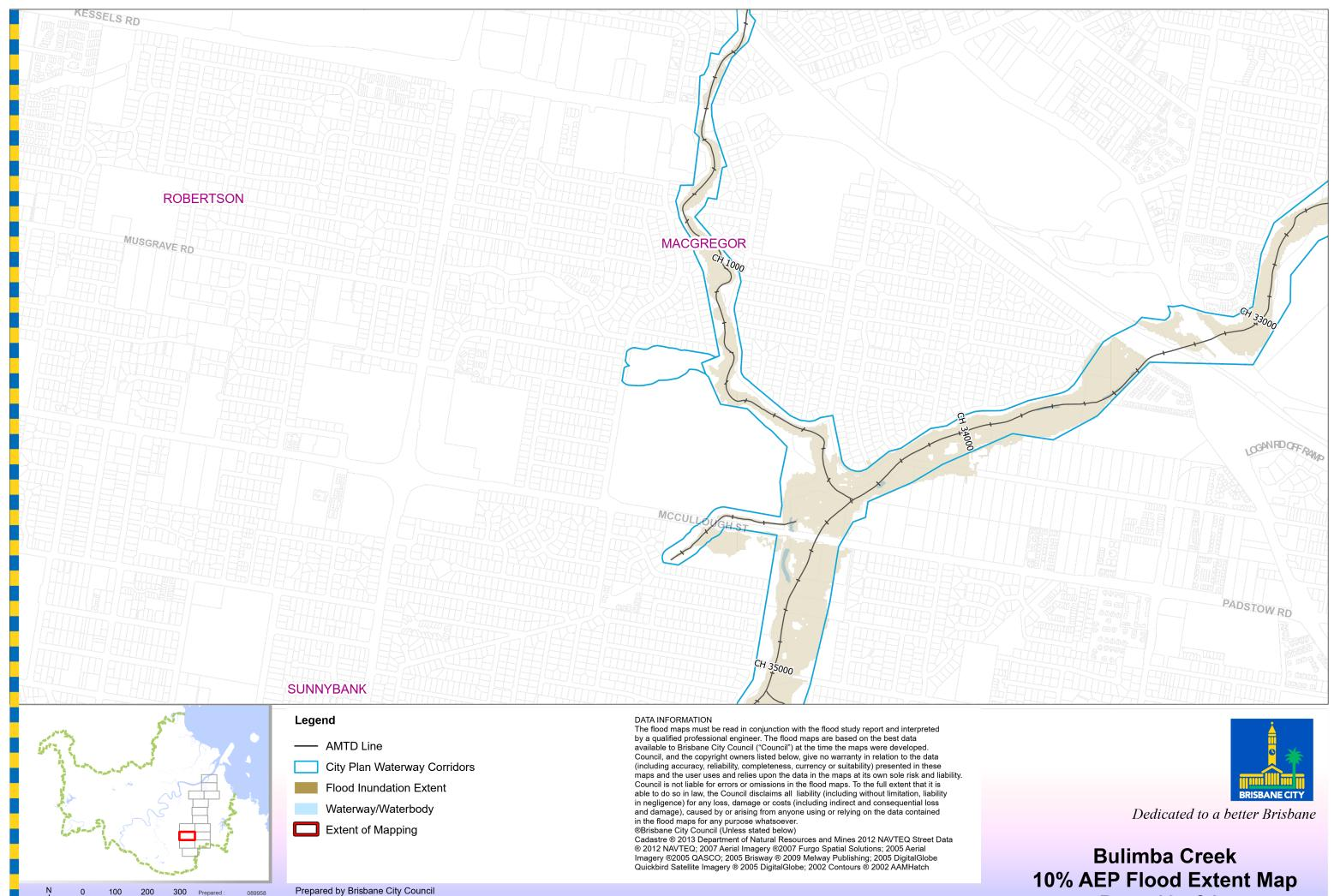
For Information Only - Not Council Policy

10% AEP Flood Extent Map **Page 8 of 14**



10% AEP Flood Extent Map **Page 9 of 14**

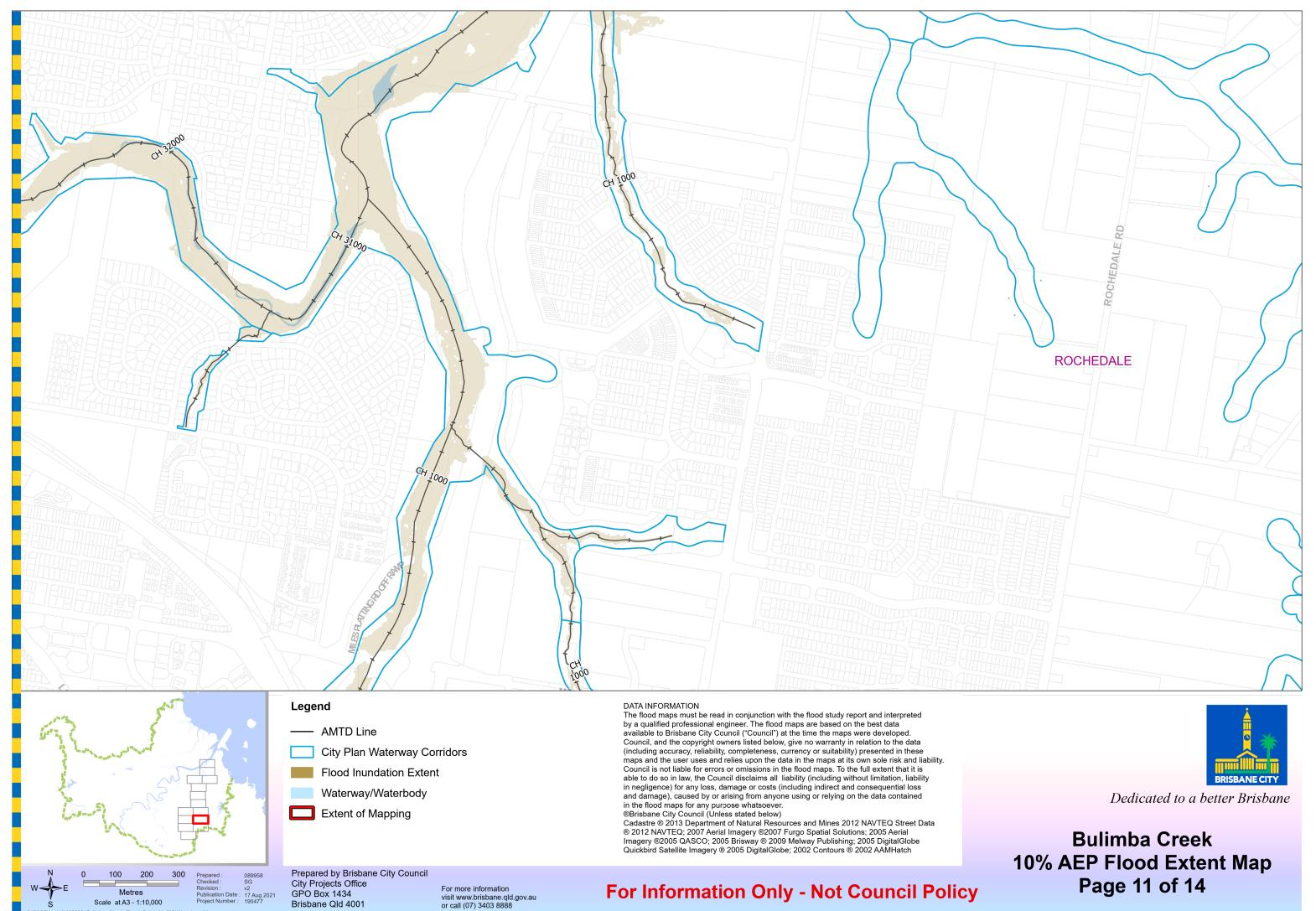
Prepared by Brisbane City Council



GPO Box 1434 Brisbane Qld 4001 For more information visit www.brisbane.qld.gov.au

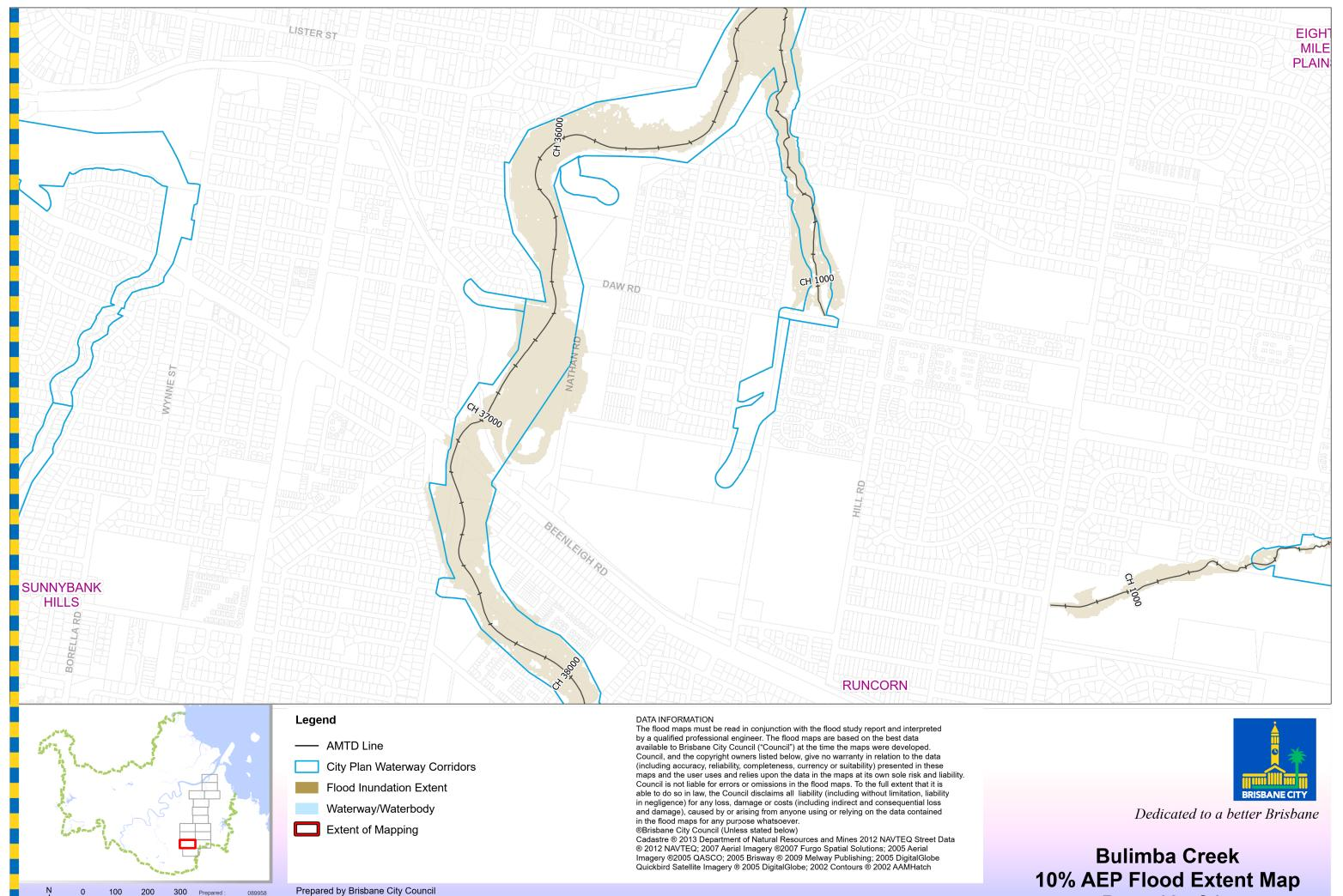
For Information Only - Not Council Policy

10% AEP Flood Extent Map Page 10 of 14



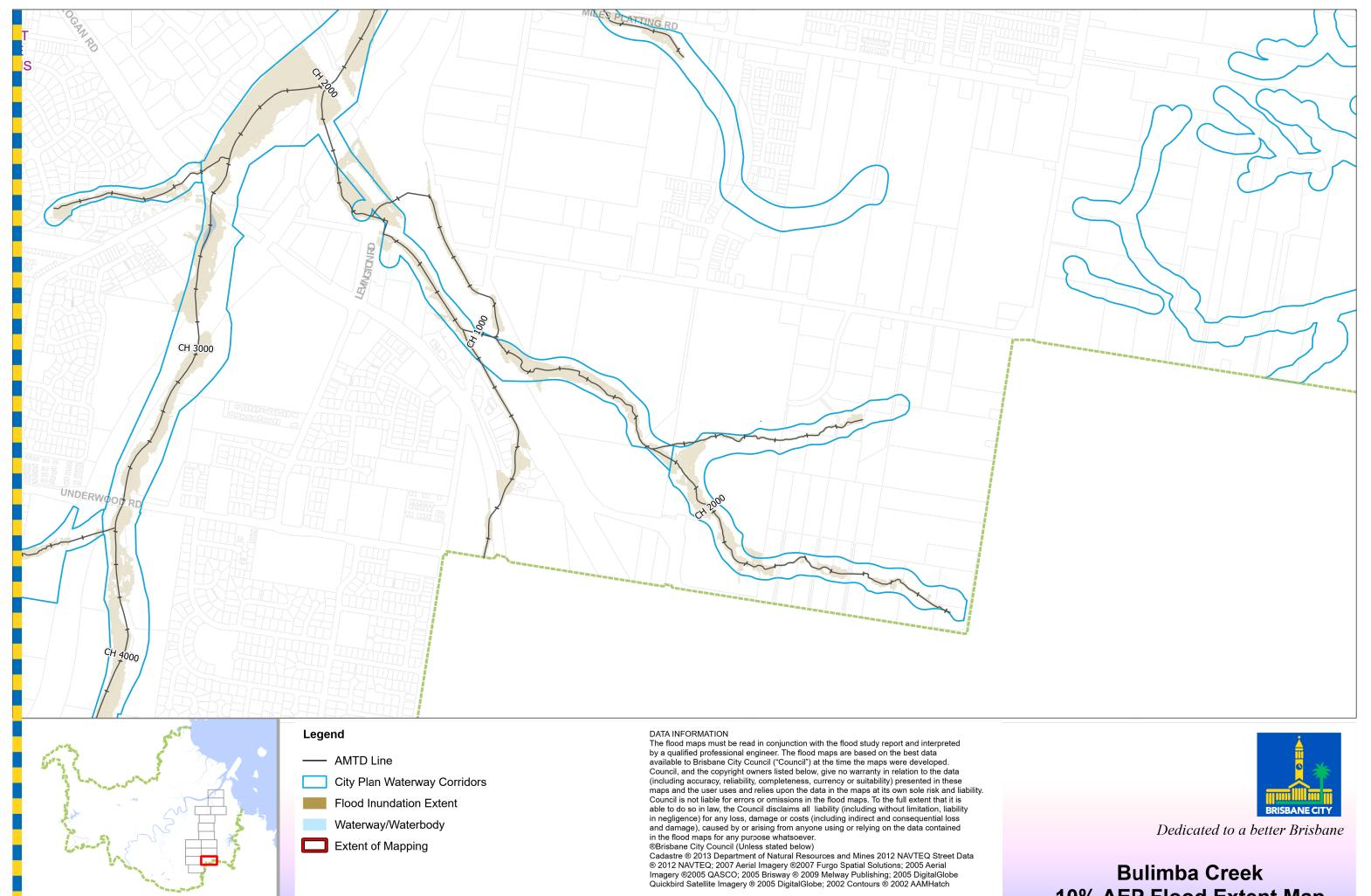
GPO Box 1434 Brisbane Qld 4001 **For Information Only - Not Council Policy**

Page 11 of 14



10% AEP Flood Extent Map Page 12 of 14

City Projects Office



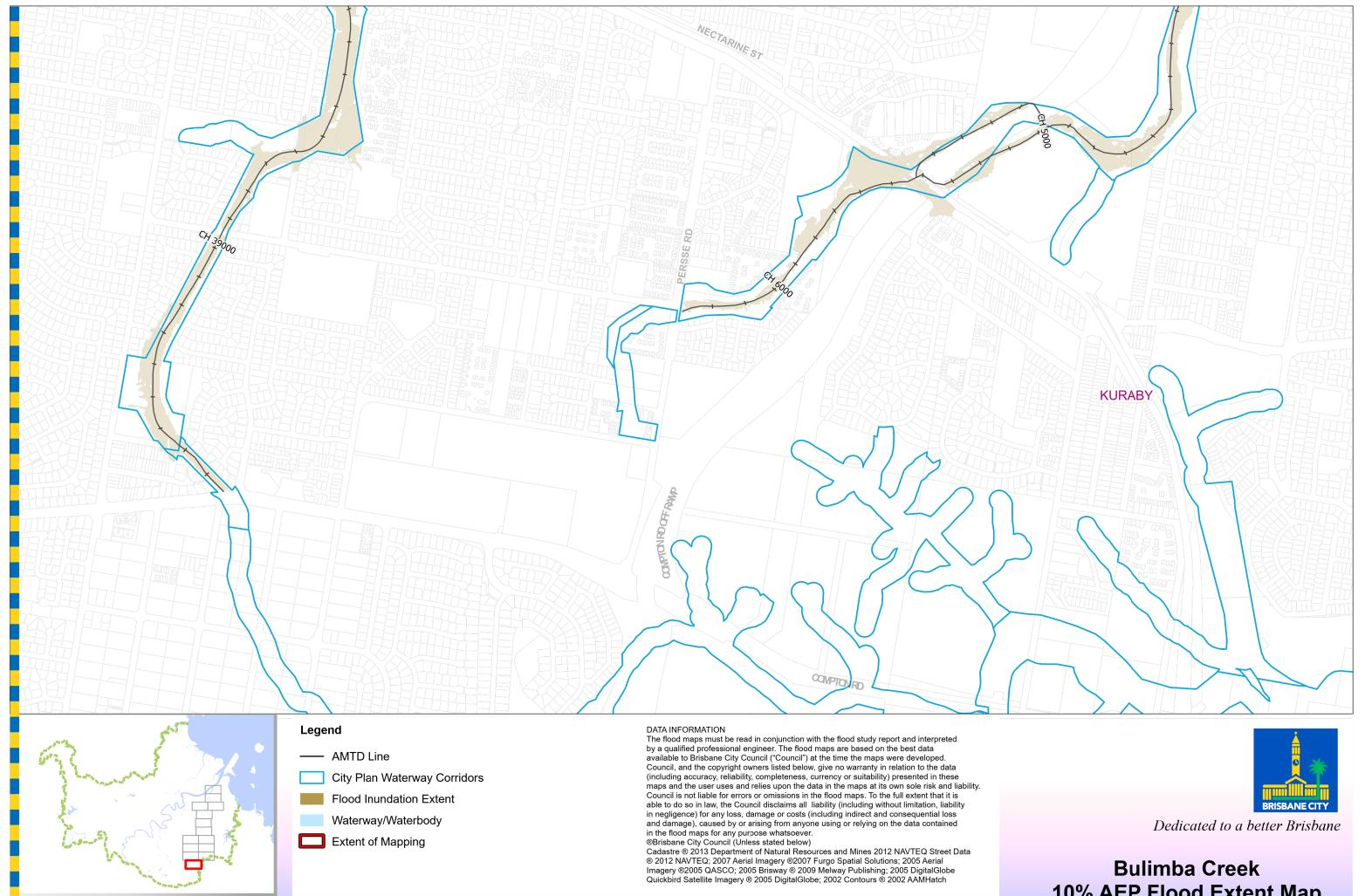
Prepared by Brisbane City Council

For more information visit www.brisbane.qld.gov.au or call (07) 3403 8888

City Projects Office

GPO Box 1434 Brisbane Qld 4001 For Information Only - Not Council Policy

Bulimba Creek 10% AEP Flood Extent Map Page 13 of 14

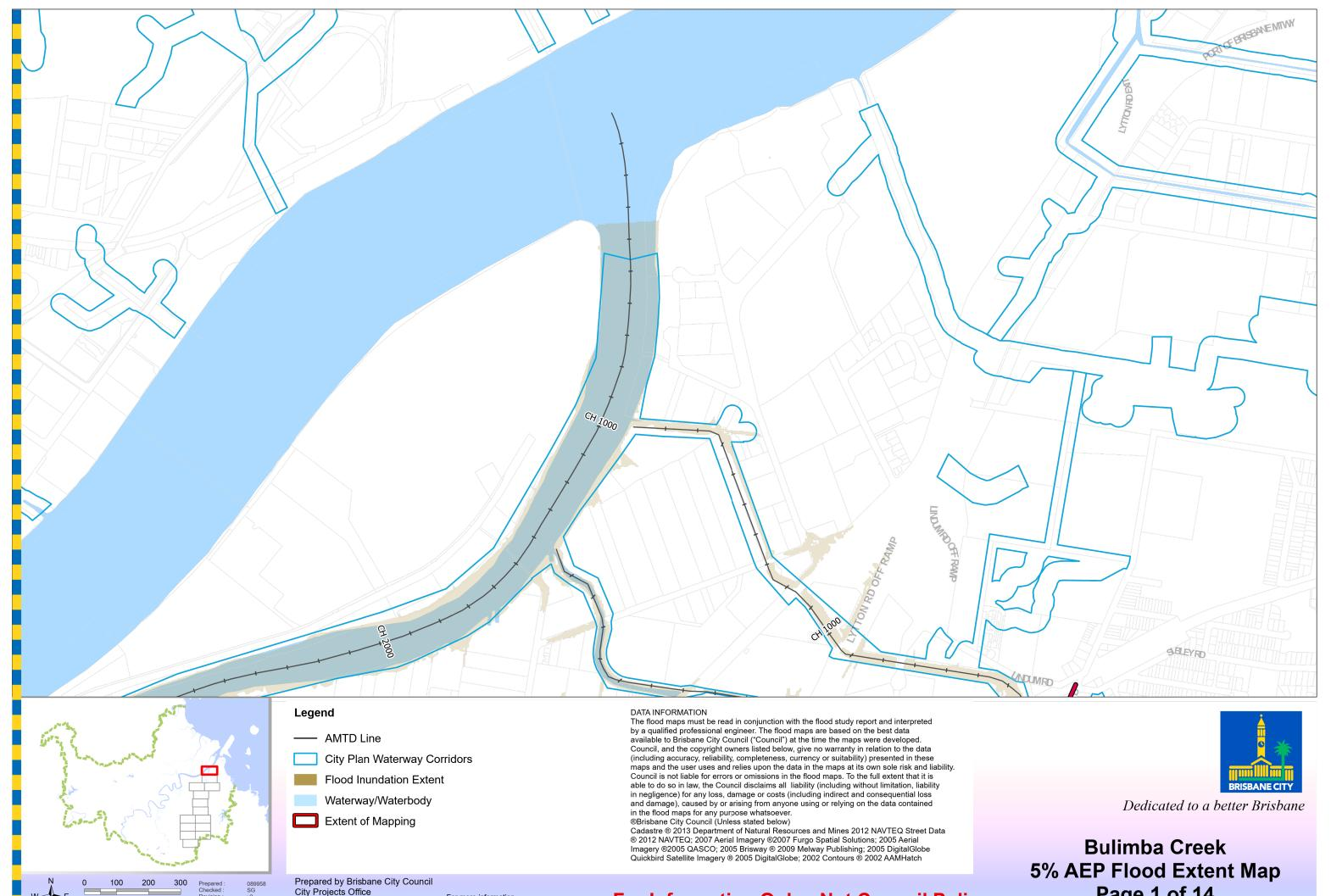


10% AEP Flood Extent Map Page 14 of 14

For more information visit www.brisbane.qld.gov.au or call (07) 3403 8888

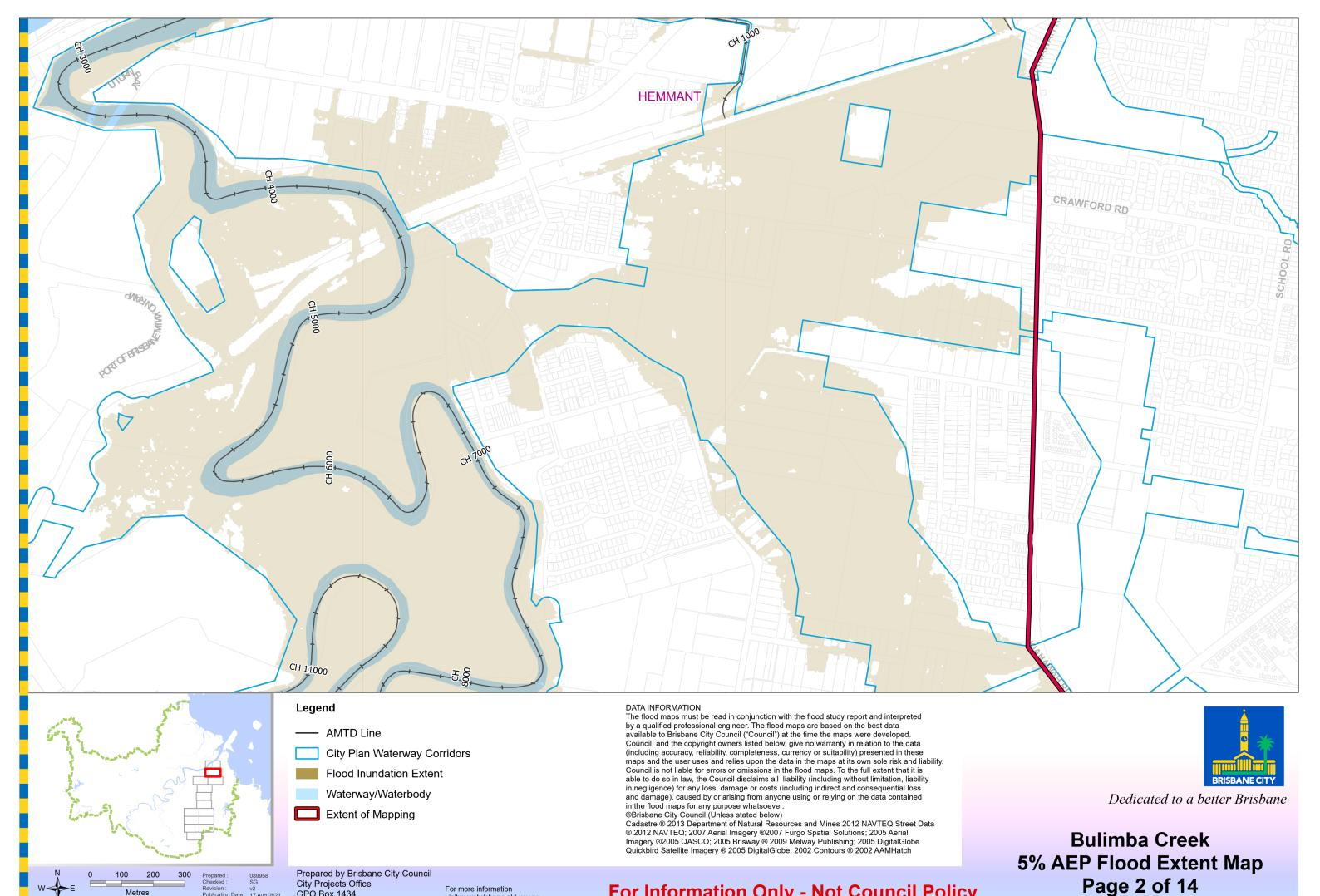
Prepared by Brisbane City Council

City Projects Office

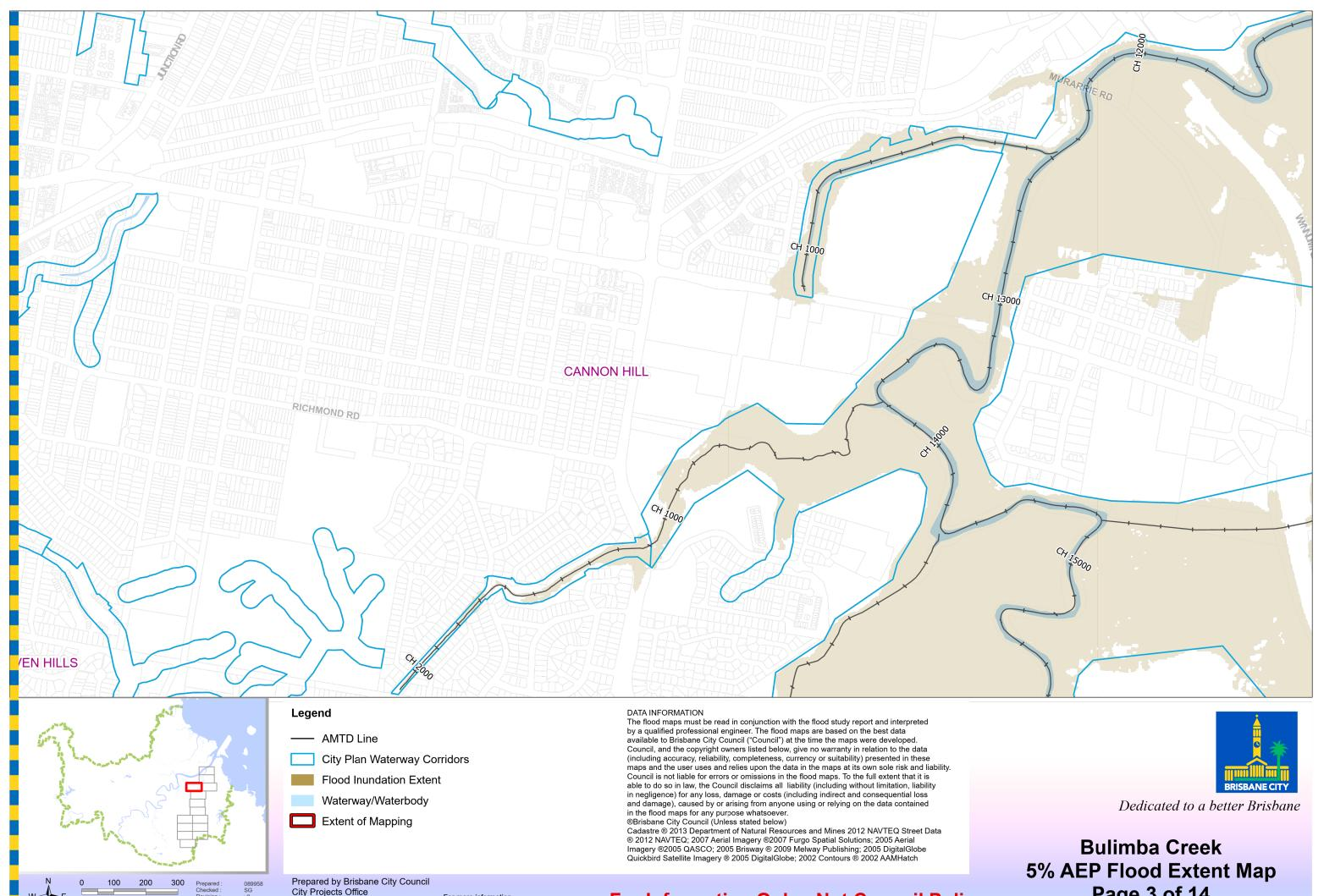


GPO Box 1434 Brisbane Qld 4001 **For Information Only - Not Council Policy**

Page 1 of 14

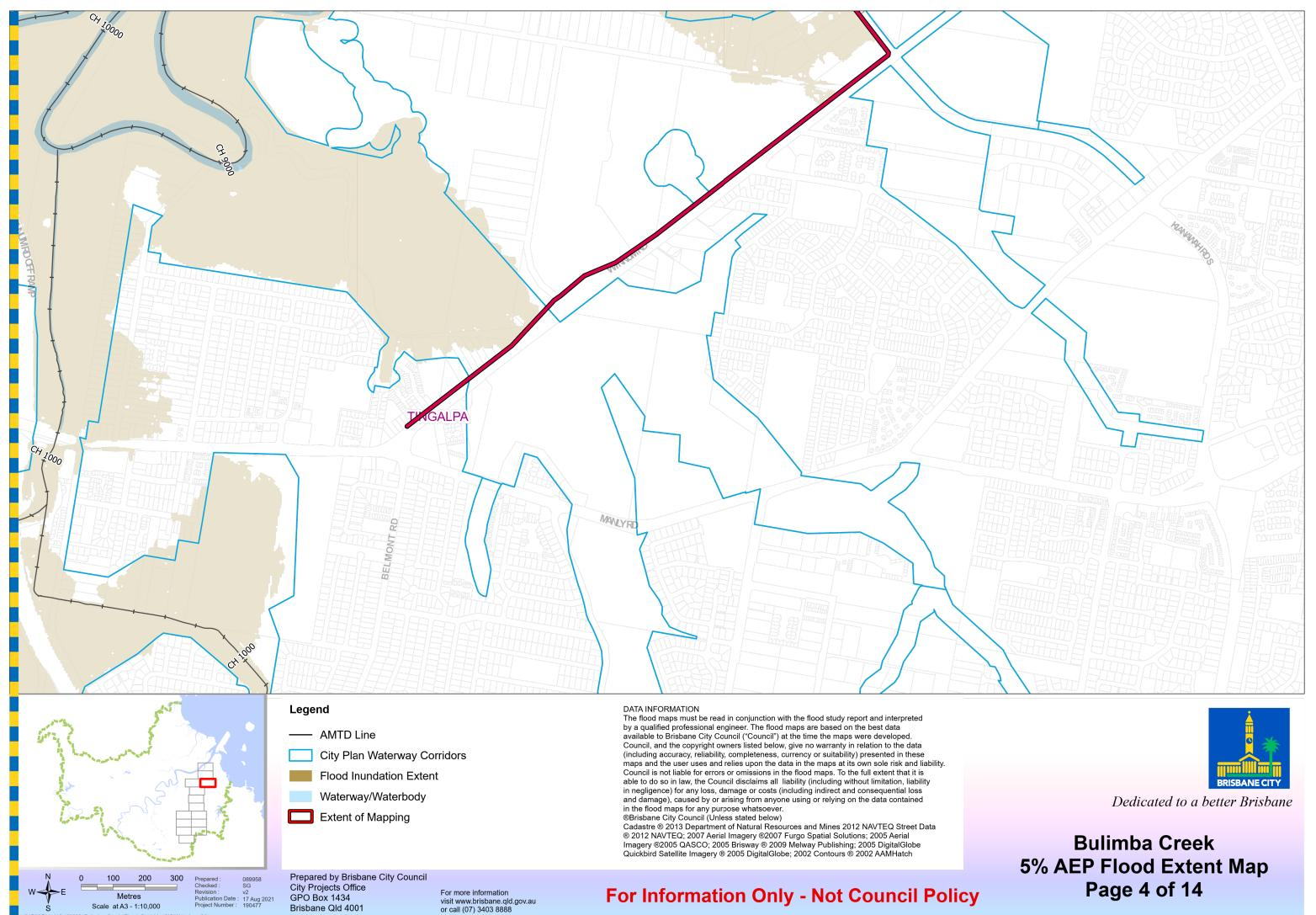


GPO Box 1434 Brisbane Qld 4001 **For Information Only - Not Council Policy**



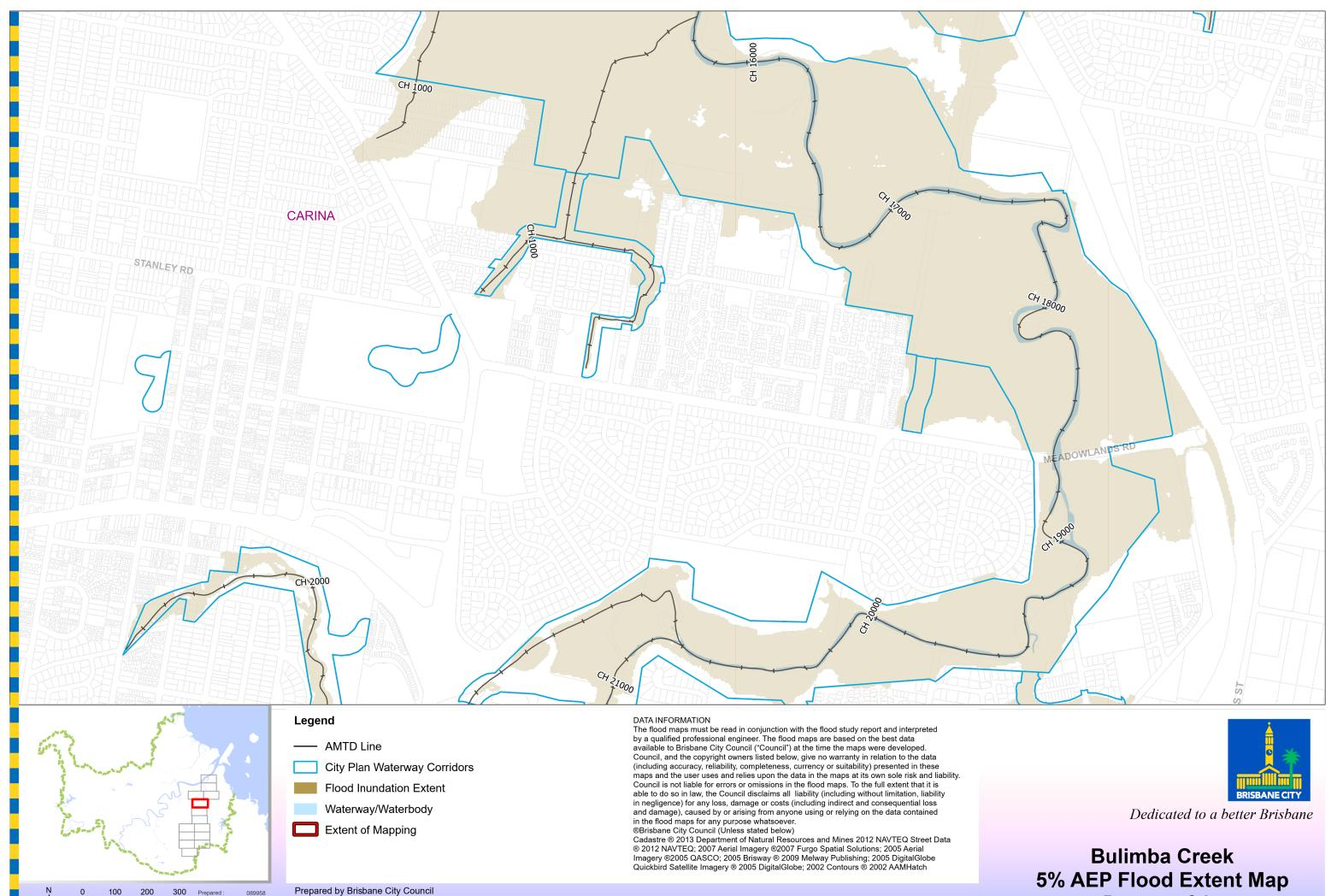
GPO Box 1434 Brisbane Qld 4001 **For Information Only - Not Council Policy**

Page 3 of 14



GPO Box 1434 Brisbane Qld 4001 **For Information Only - Not Council Policy**

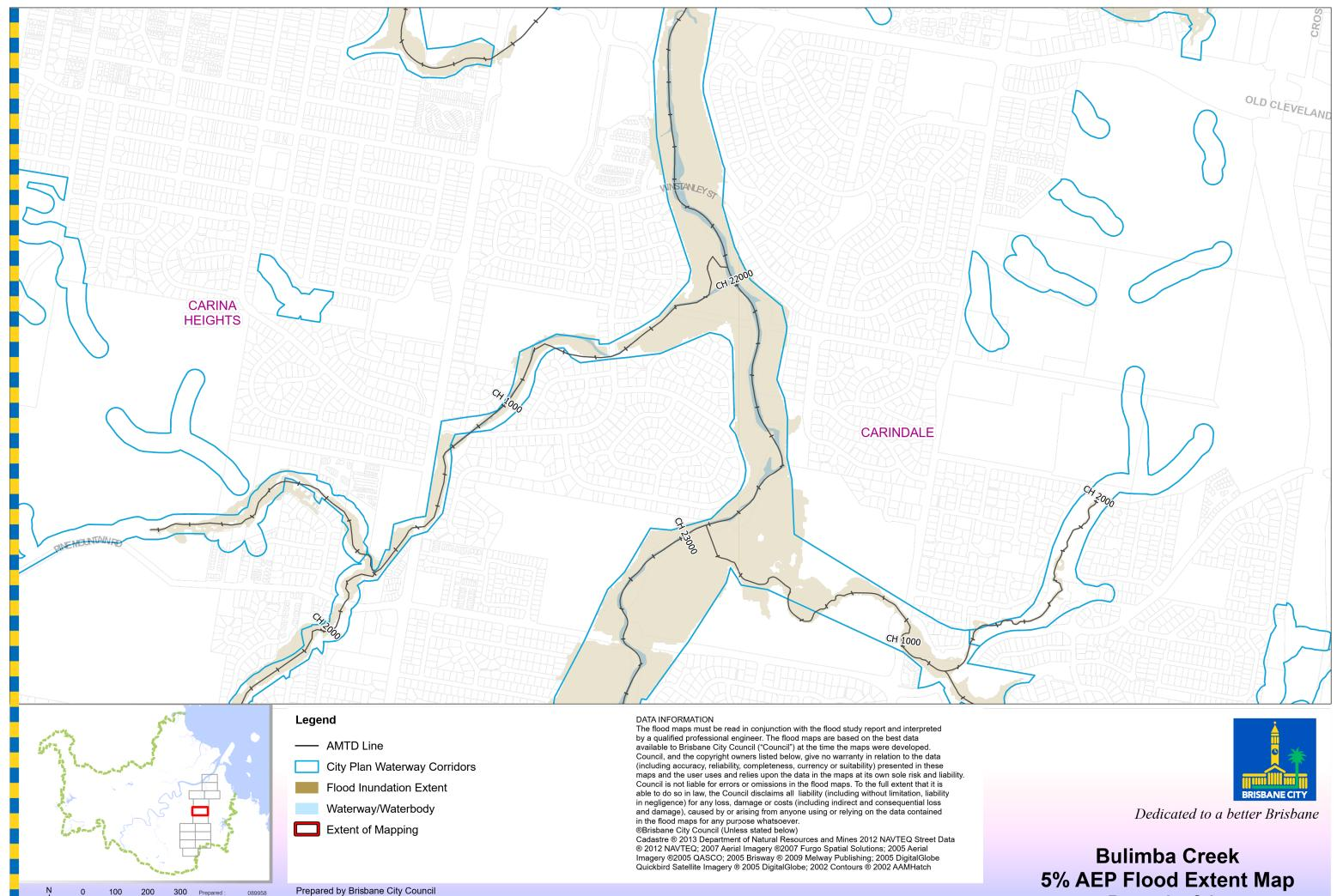
Page 4 of 14



GPO Box 1434 Brisbane Qld 4001 For more information visit www.brisbane.qld.gov.au or call (07) 3403 8888

For Information Only - Not Council Policy

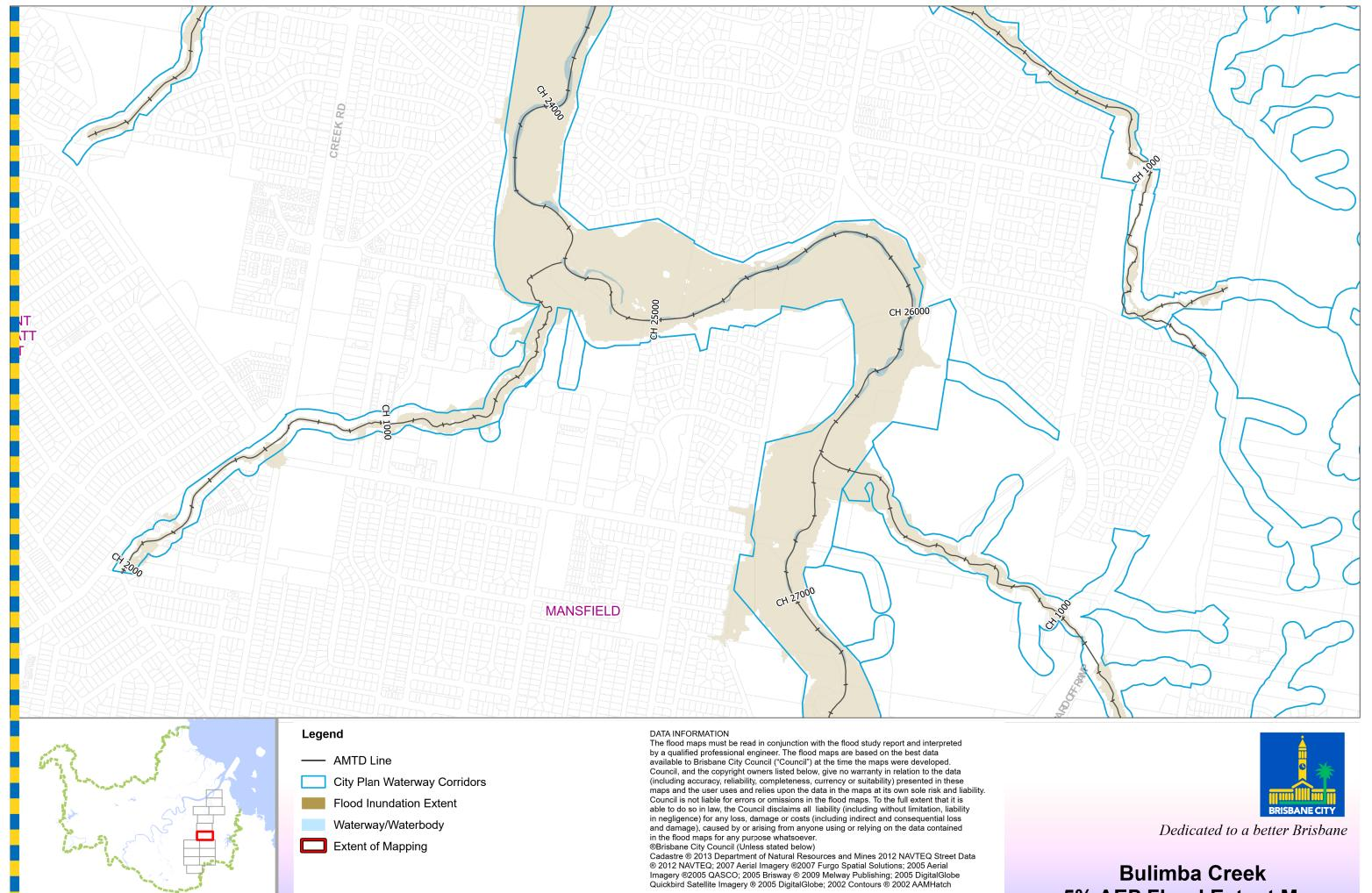
5% AEP Flood Extent Map Page 5 of 14



5% AEP Flood Extent Map Page 6 of 14

For more information visit www.brisbane.qld.gov.au or call (07) 3403 8888

City Projects Office



Prepared by Brisbane City Council

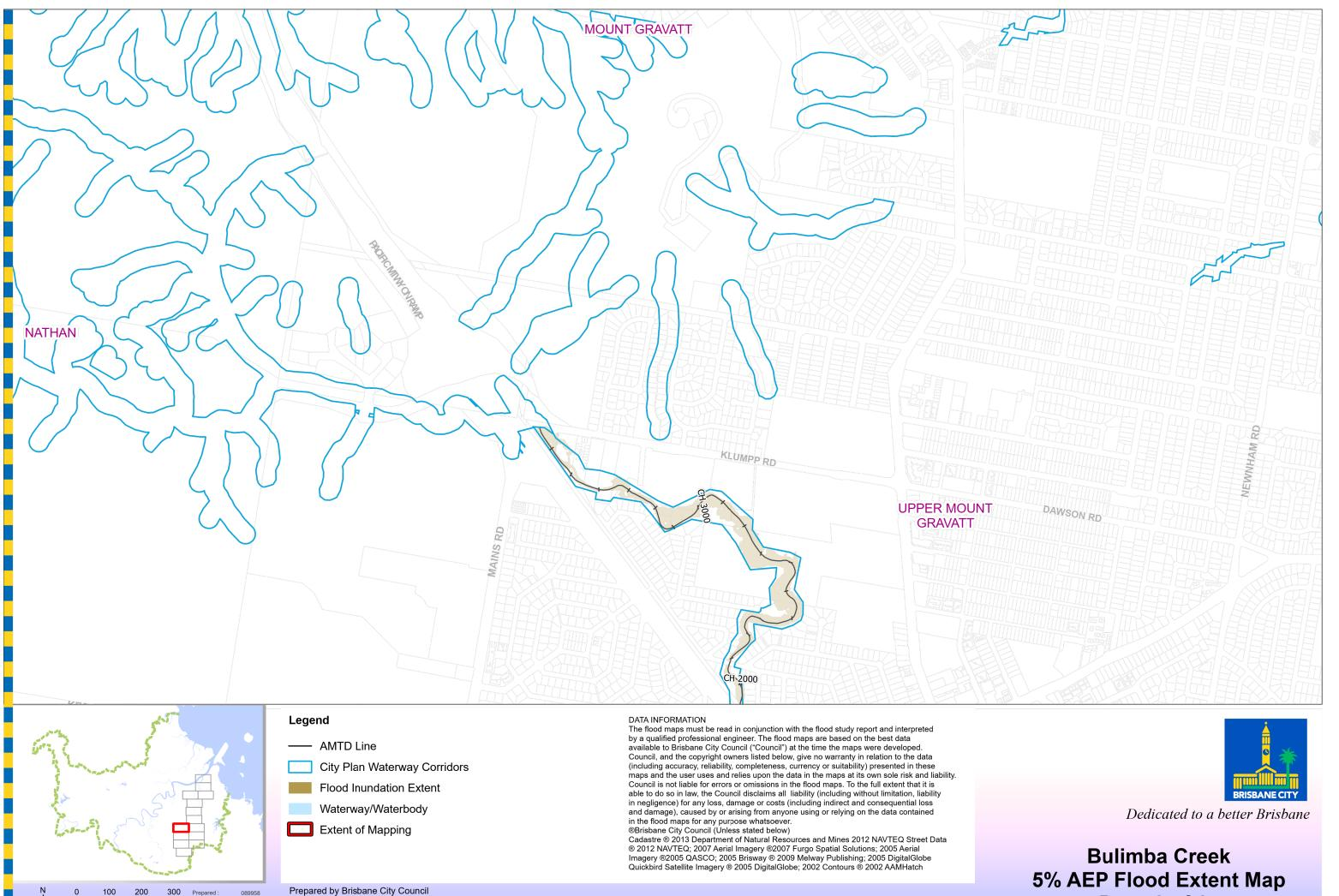
For more information visit www.brisbane.qld.gov.au or call (07) 3403 8888

City Projects Office

GPO Box 1434 Brisbane Qld 4001 **For Information Only - Not Council Policy**

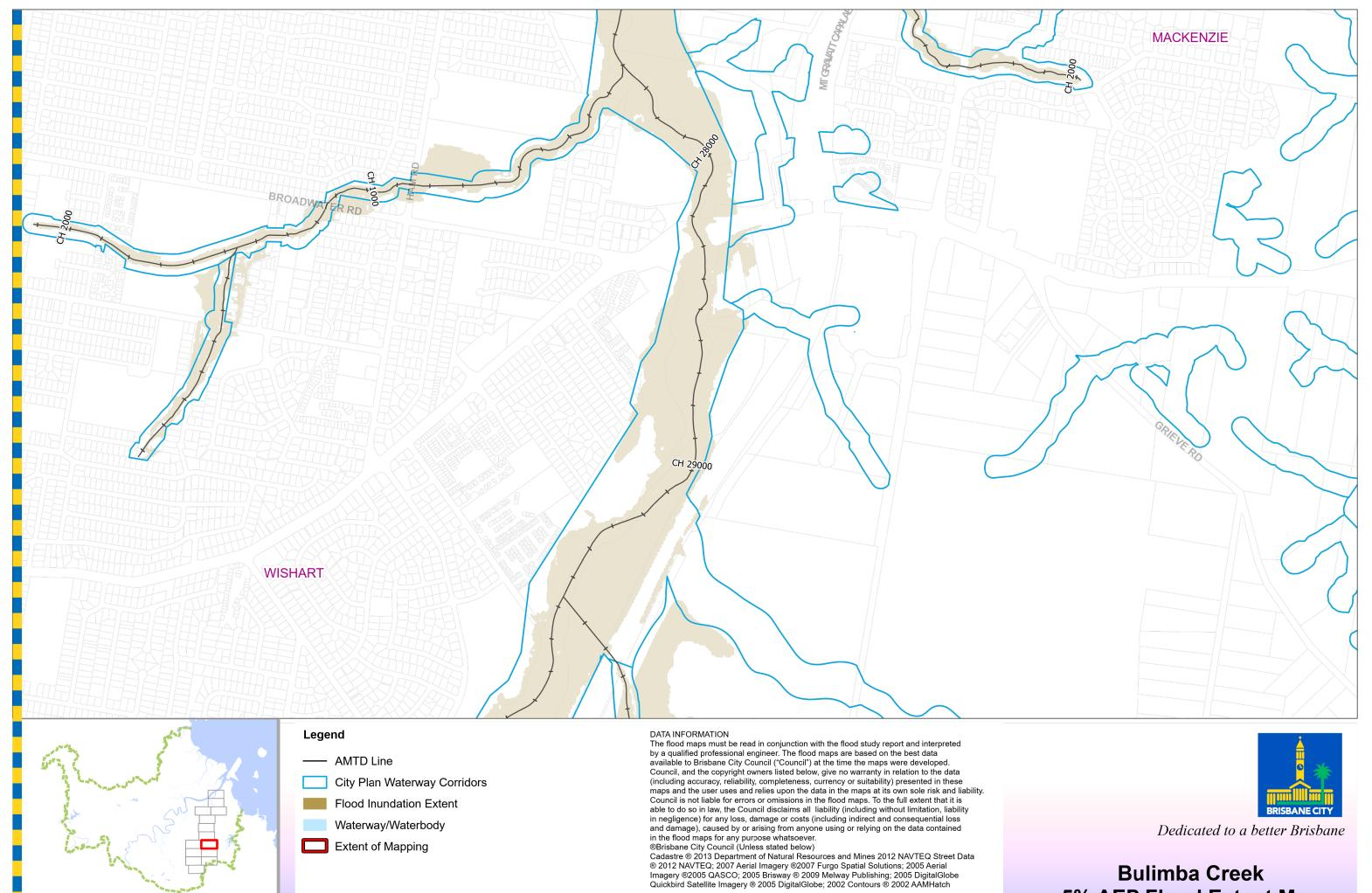
5% AEP Flood Extent Map

Page 7 of 14



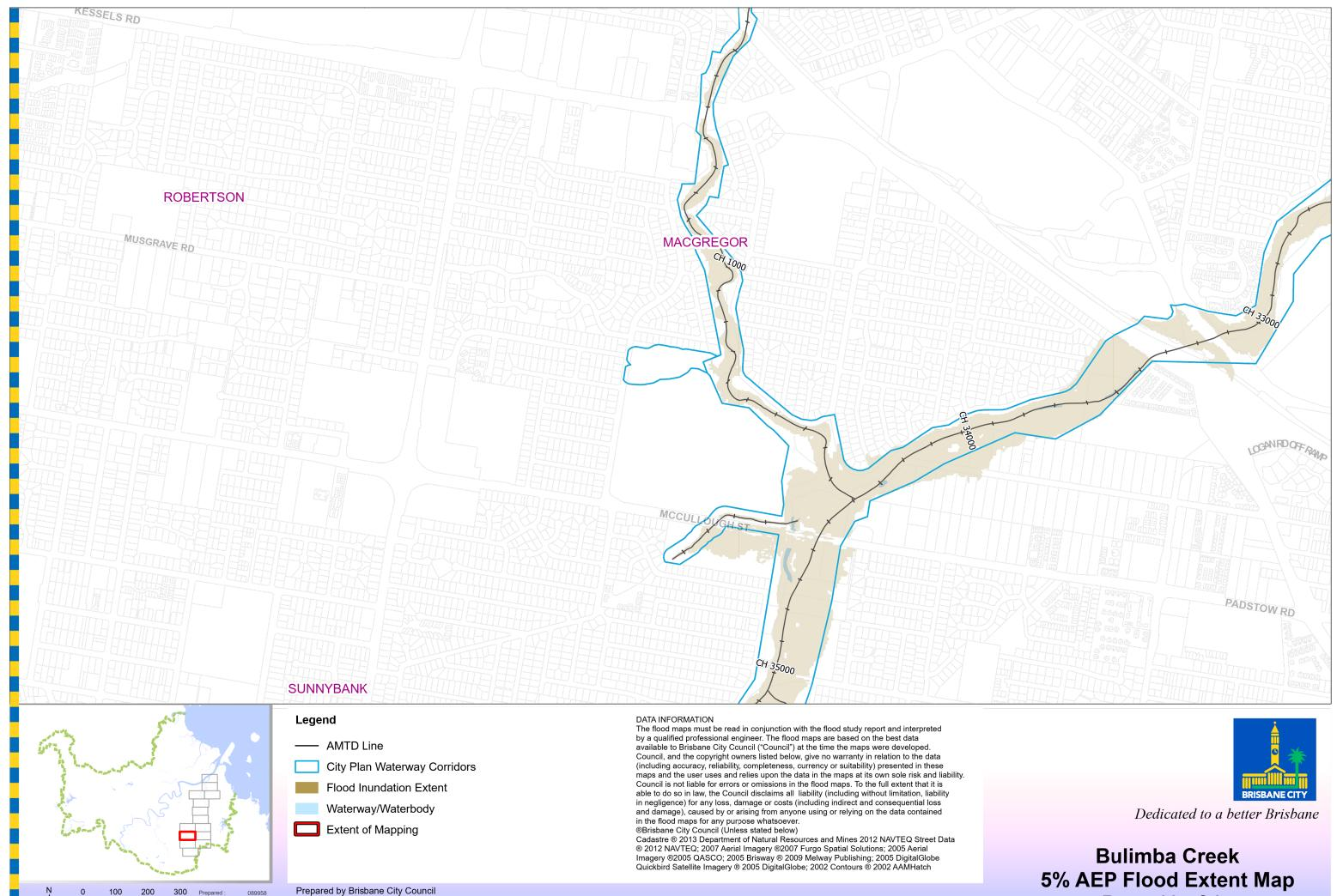
5% AEP Flood Extent Map Page 8 of 14

City Projects Office



5% AEP Flood Extent Map Page 9 of 14

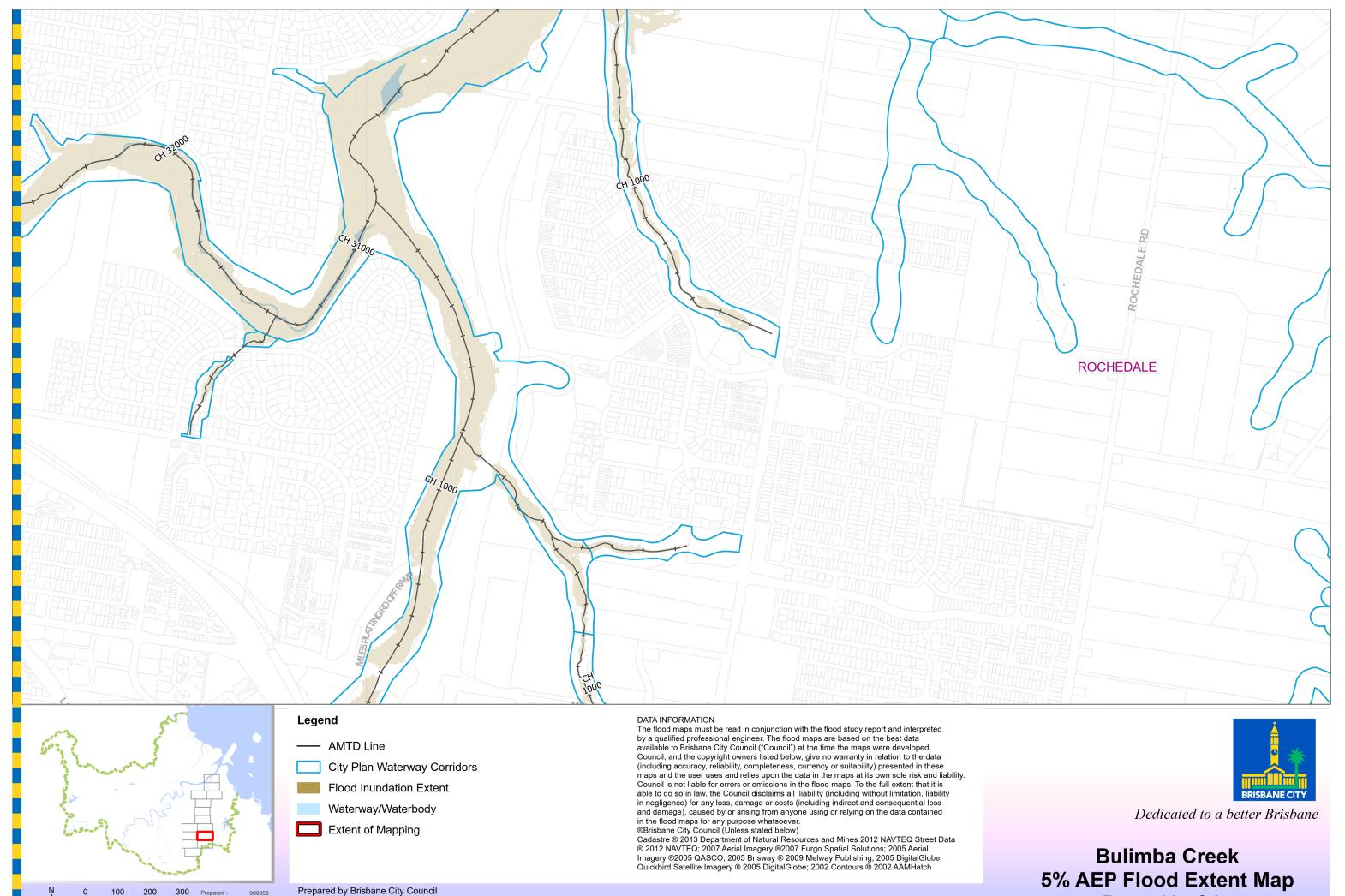
Prepared by Brisbane City Council



GPO Box 1434 Brisbane Qld 4001 For more information visit www.brisbane.qld.gov.au

For Information Only - Not Council Policy

5% AEP Flood Extent Map Page 10 of 14



GPO Box 1434 Brisbane Qld 4001 For more information visit www.brisbane.qld.gov.au or call (07) 3403 8888

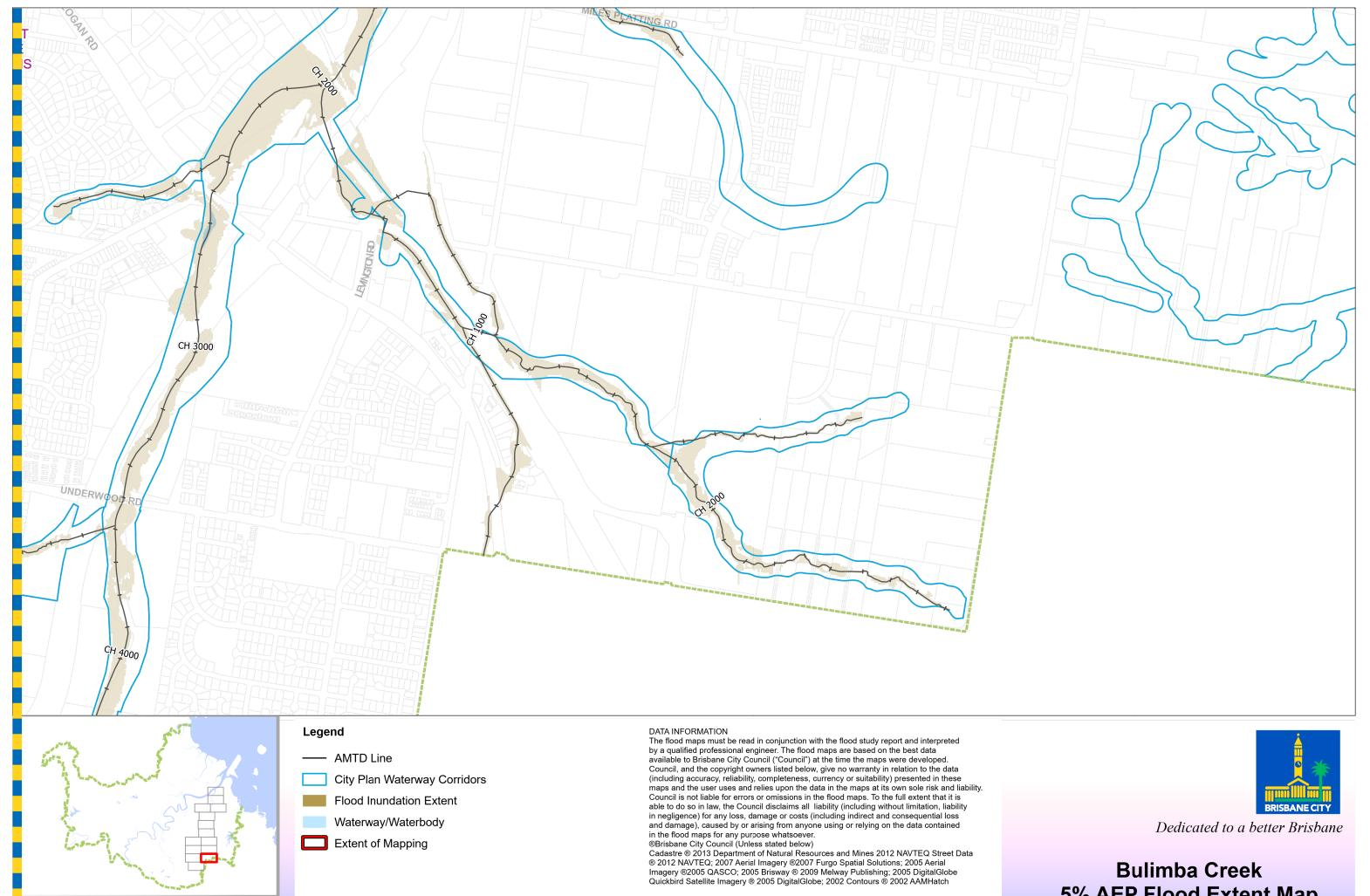
For Information Only - Not Council Policy

Page 11 of 14



5% AEP Flood Extent Map Page 12 of 14

City Projects Office



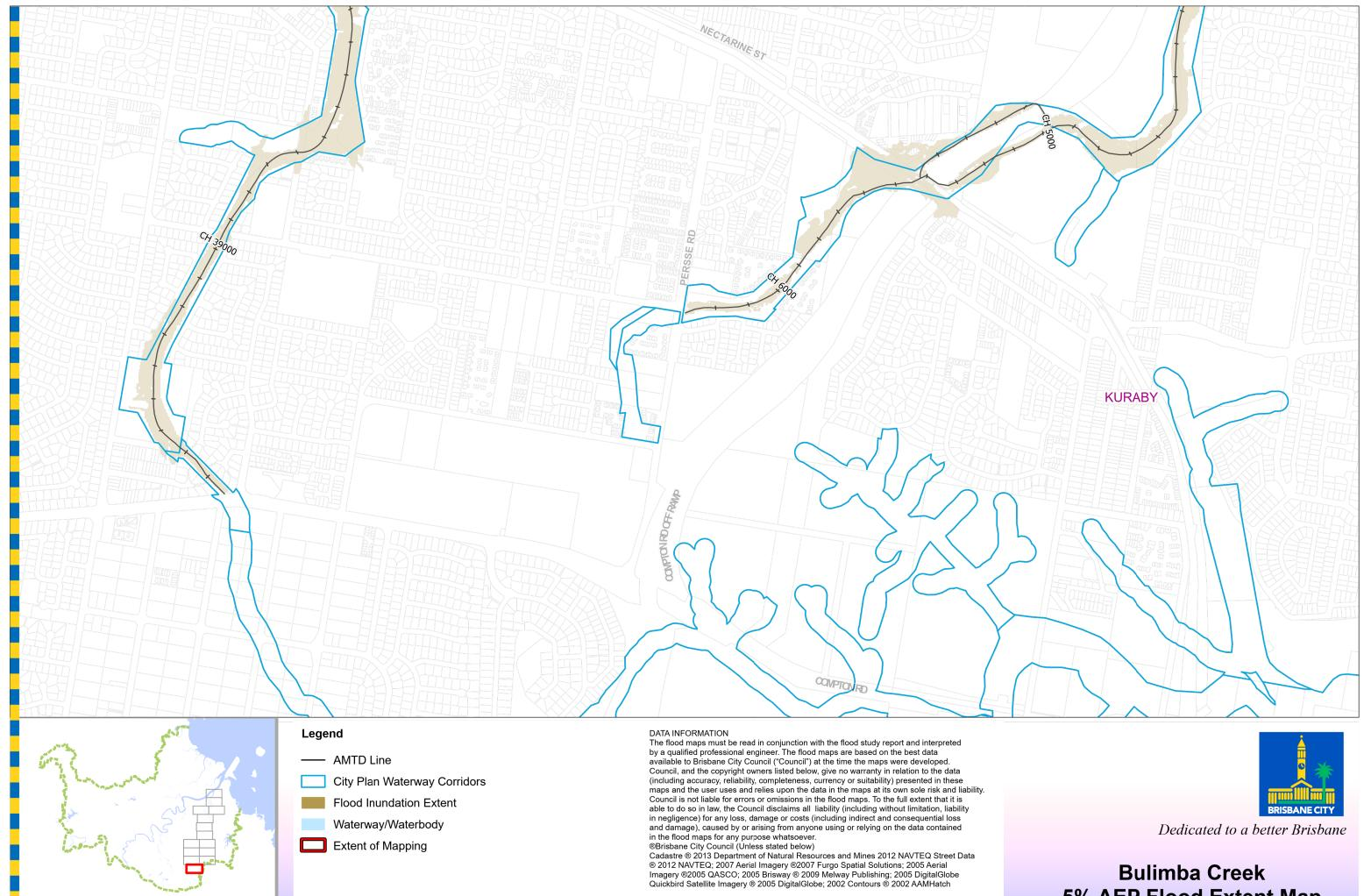
Prepared by Brisbane City Council

For more information visit www.brisbane.qld.gov.au or call (07) 3403 8888

City Projects Office

GPO Box 1434 Brisbane Qld 4001 For Information Only - Not Council Policy

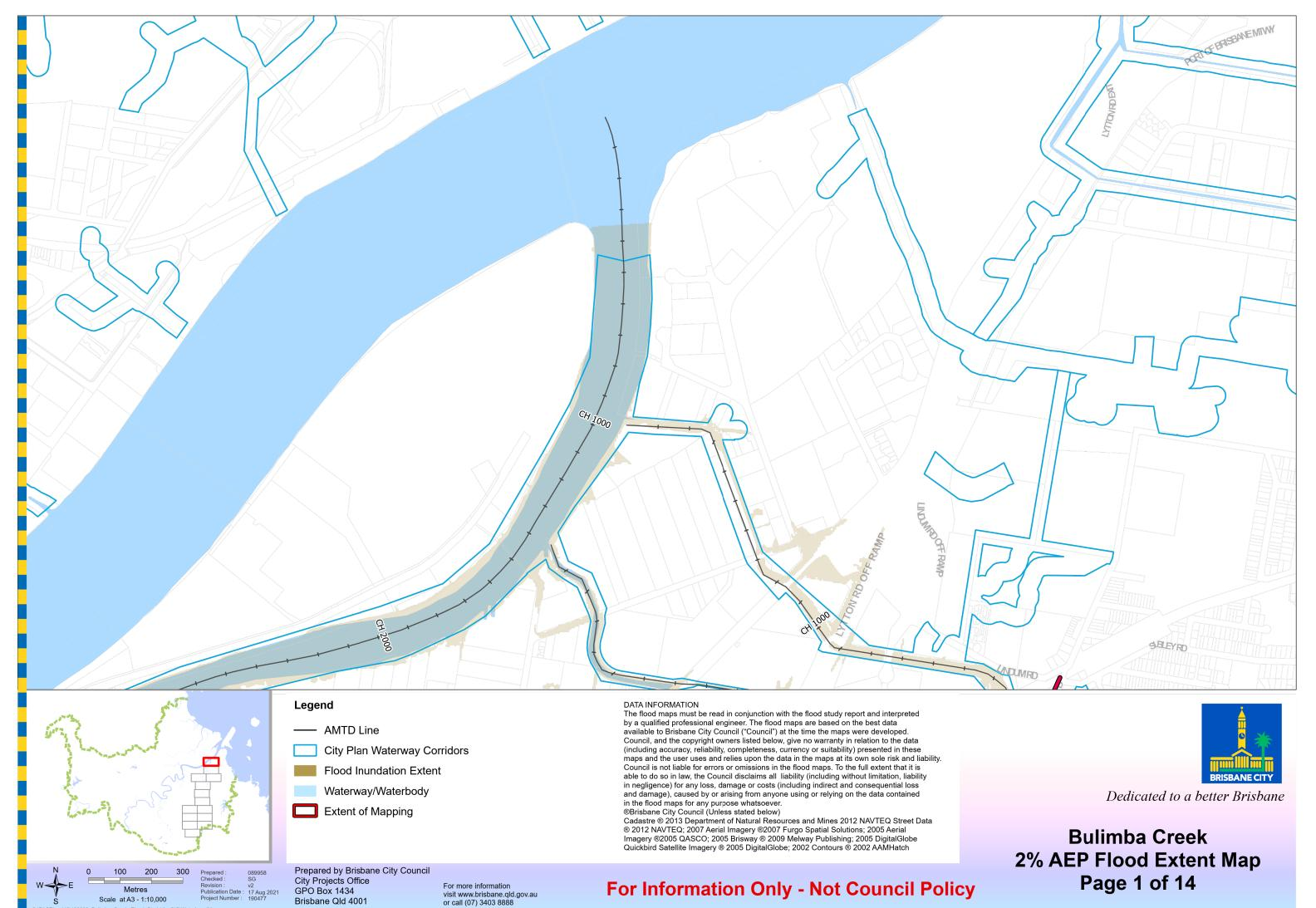
5% AEP Flood Extent Map
Page 13 of 14



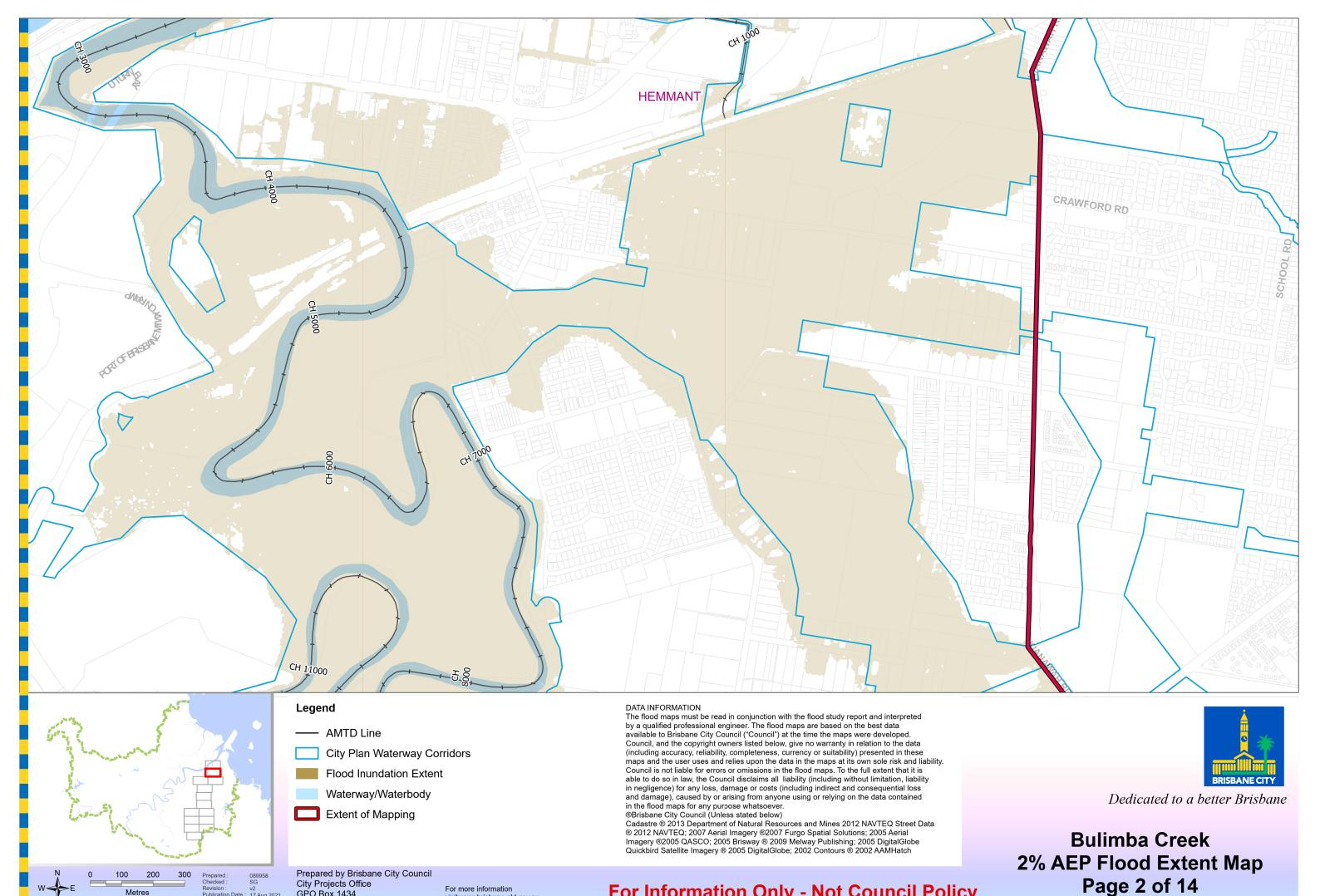
5% AEP Flood Extent Map
Page 14 of 14

Prepared by Brisbane City Council

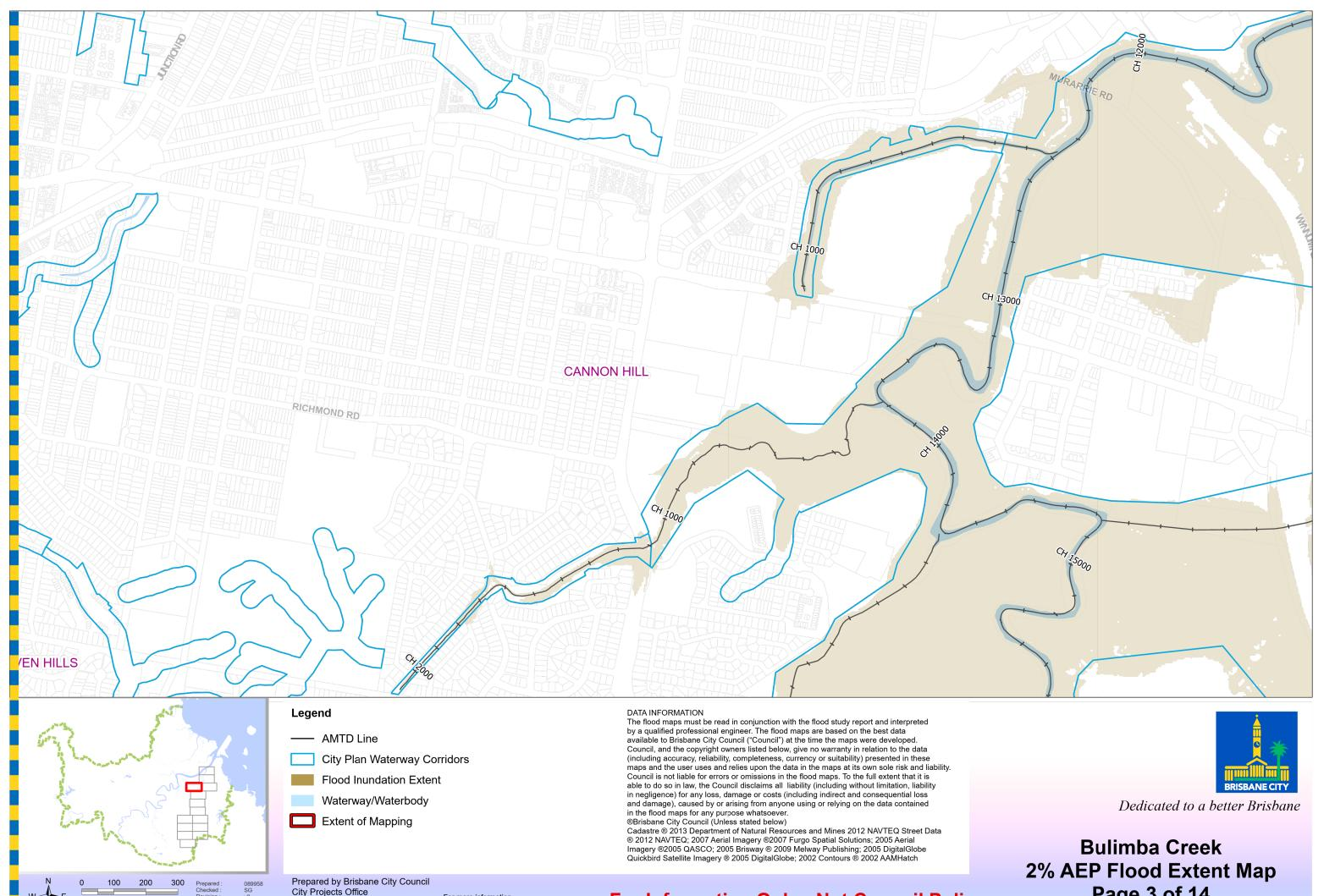
City Projects Office



GPO Box 1434 Brisbane Qld 4001 **For Information Only - Not Council Policy**

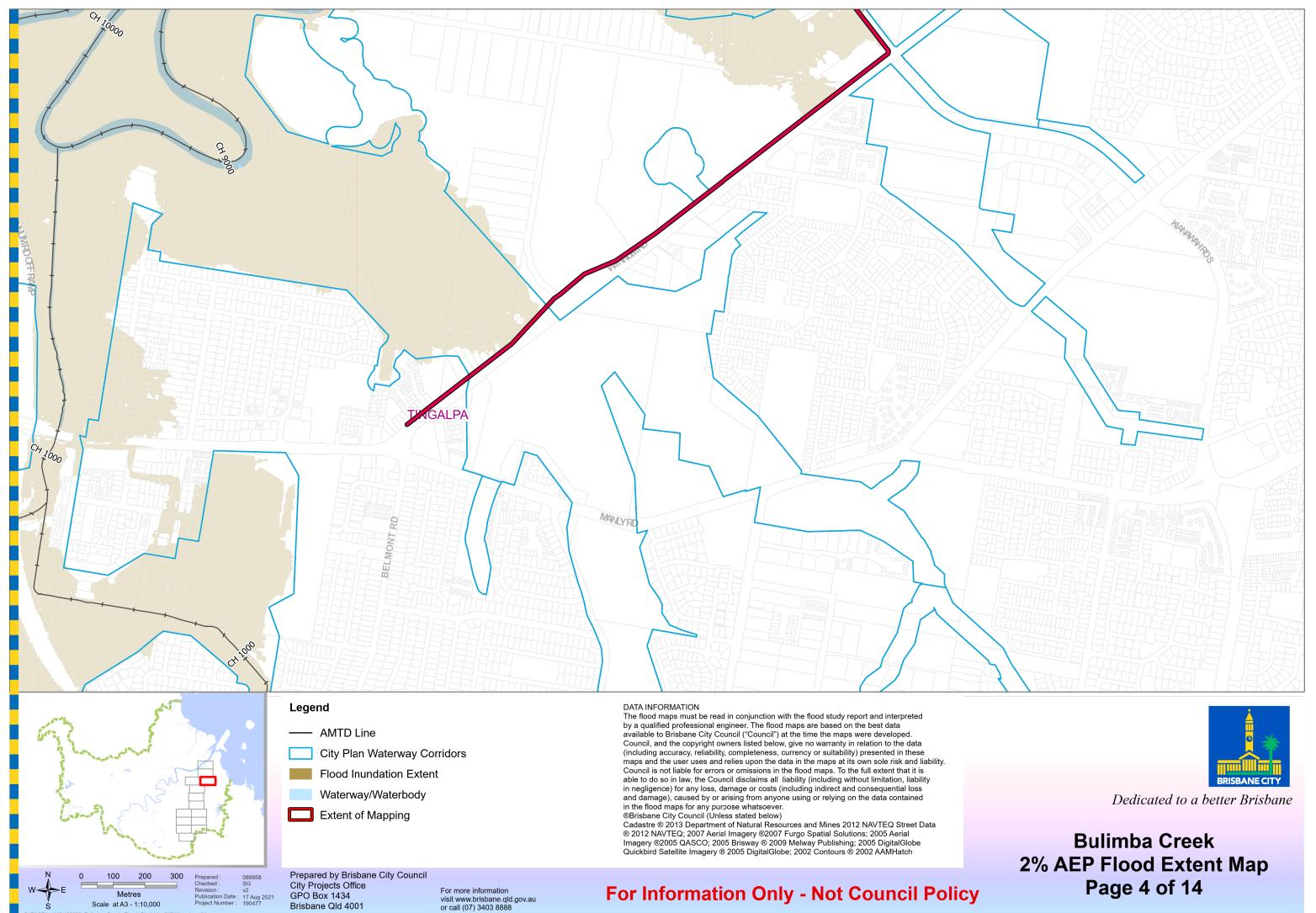


GPO Box 1434 Brisbane Qld 4001 **For Information Only - Not Council Policy**



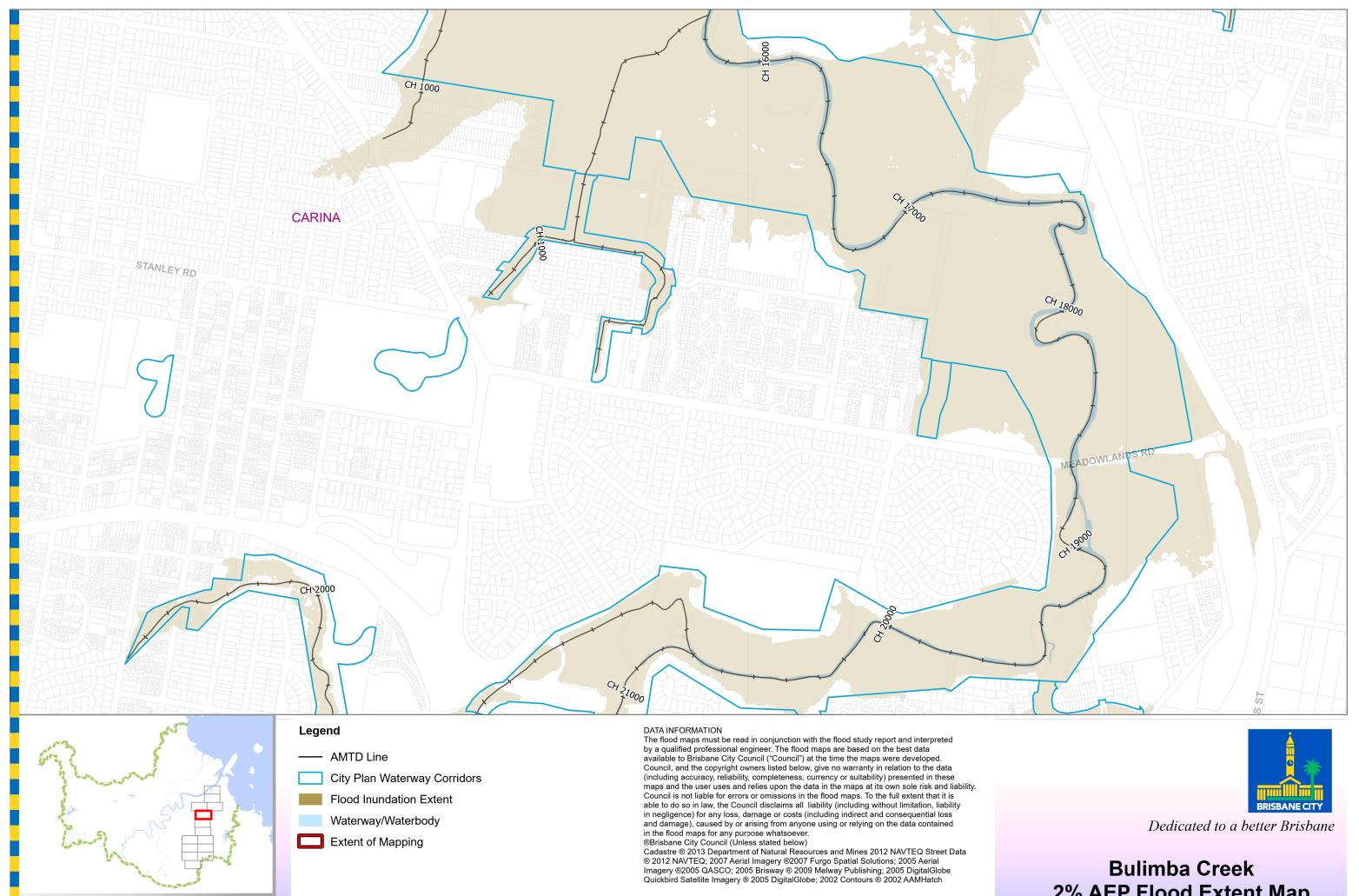
GPO Box 1434 Brisbane Qld 4001 **For Information Only - Not Council Policy**

Page 3 of 14



GPO Box 1434 Brisbane Qld 4001 **For Information Only - Not Council Policy**

Page 4 of 14



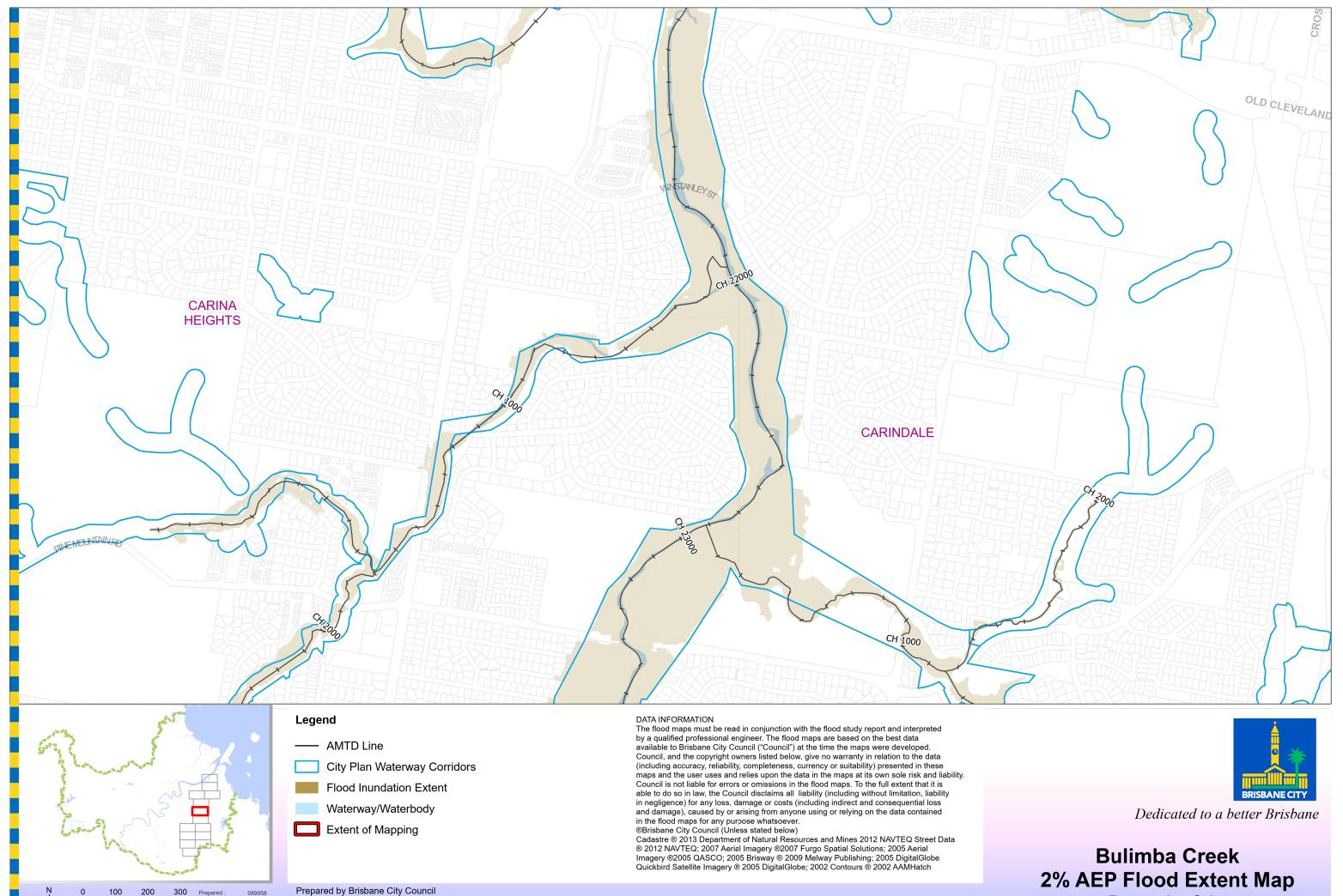
Prepared by Brisbane City Council

For more information visit www.brisbane.qld.gov.au or call (07) 3403 8888

City Projects Office

GPO Box 1434 Brisbane Qld 4001 **For Information Only - Not Council Policy**

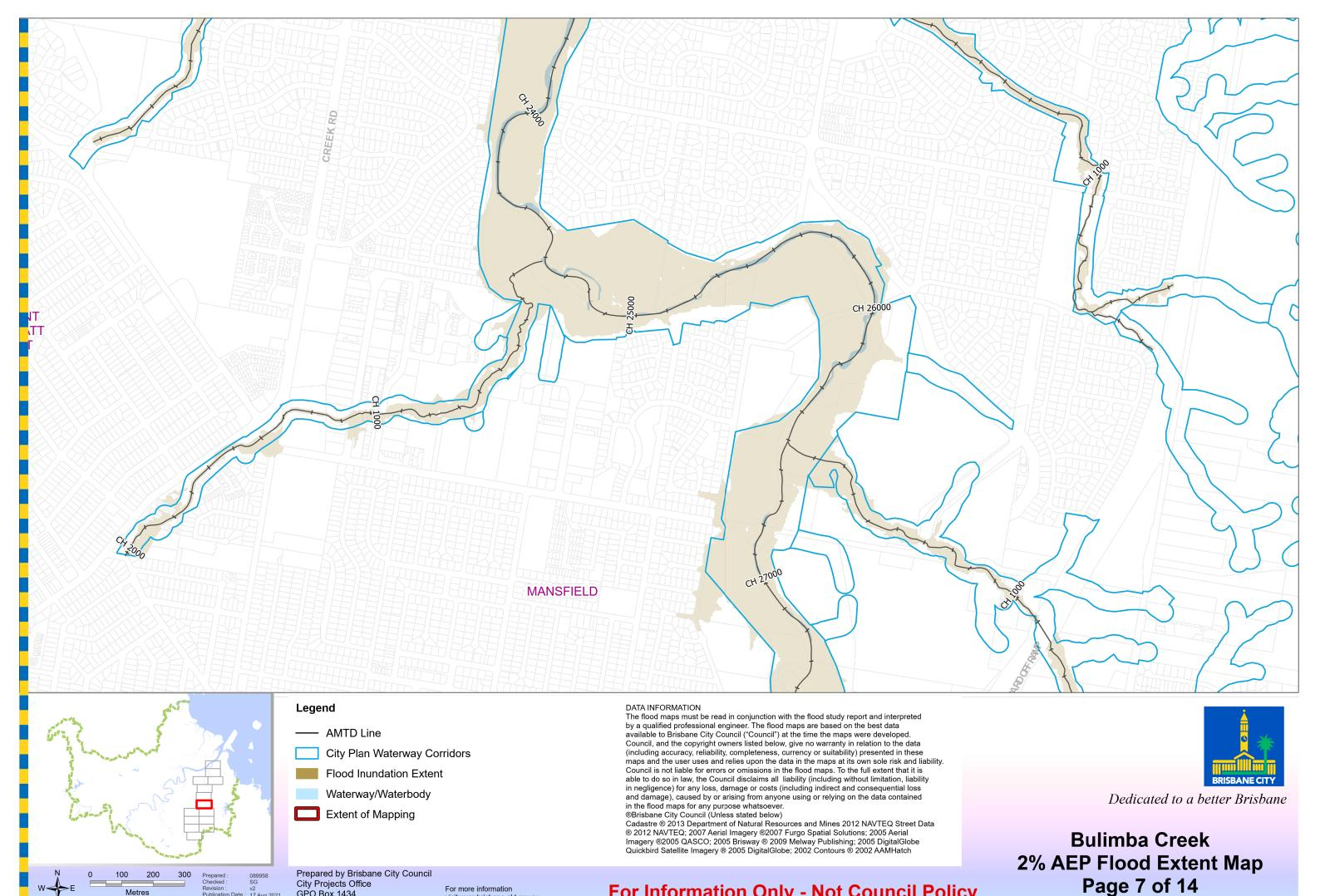
2% AEP Flood Extent Map **Page 5 of 14**



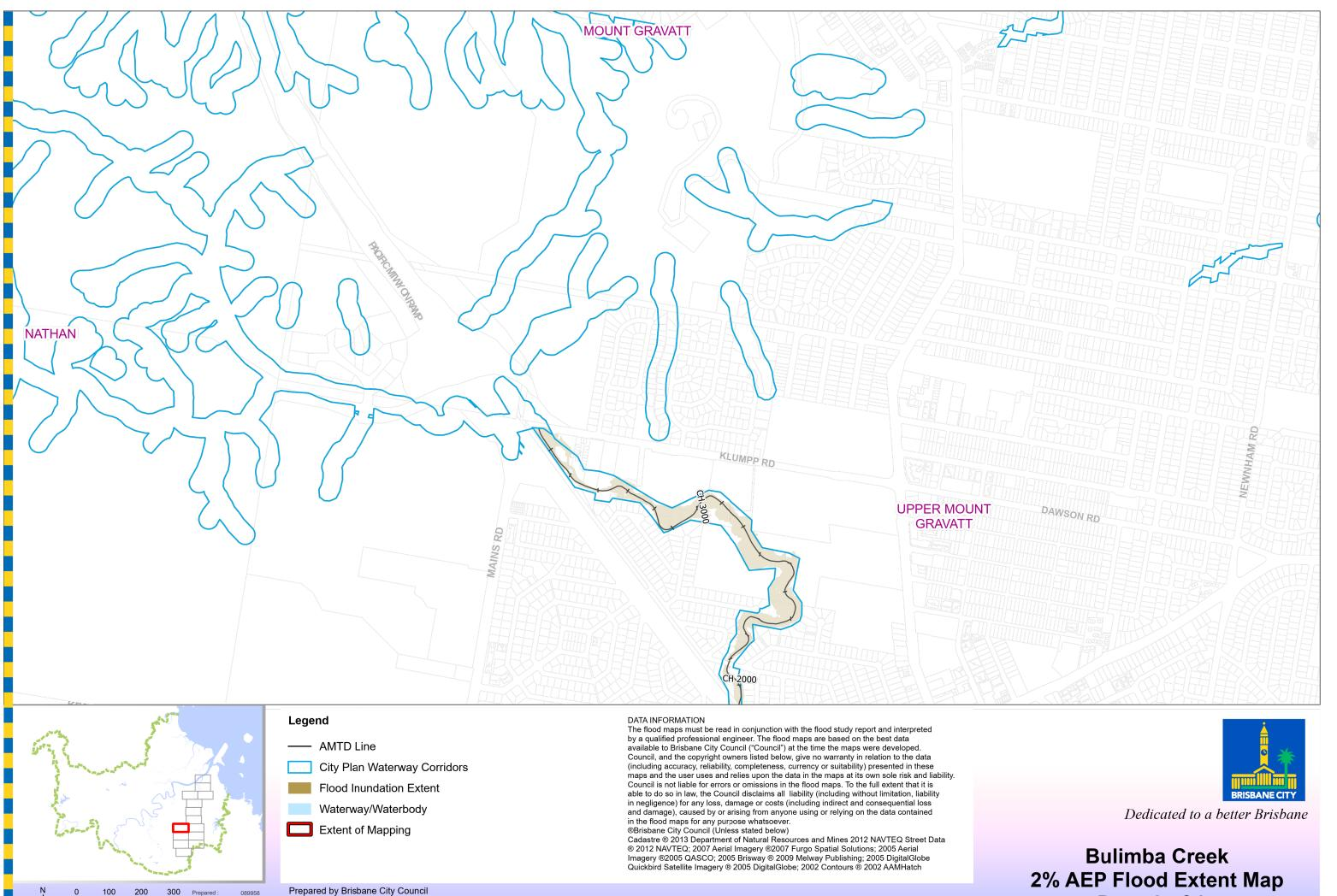
2% AEP Flood Extent Map Page 6 of 14

For more information visit www.brisbane.qld.gov.au or call (07) 3403 8888

City Projects Office



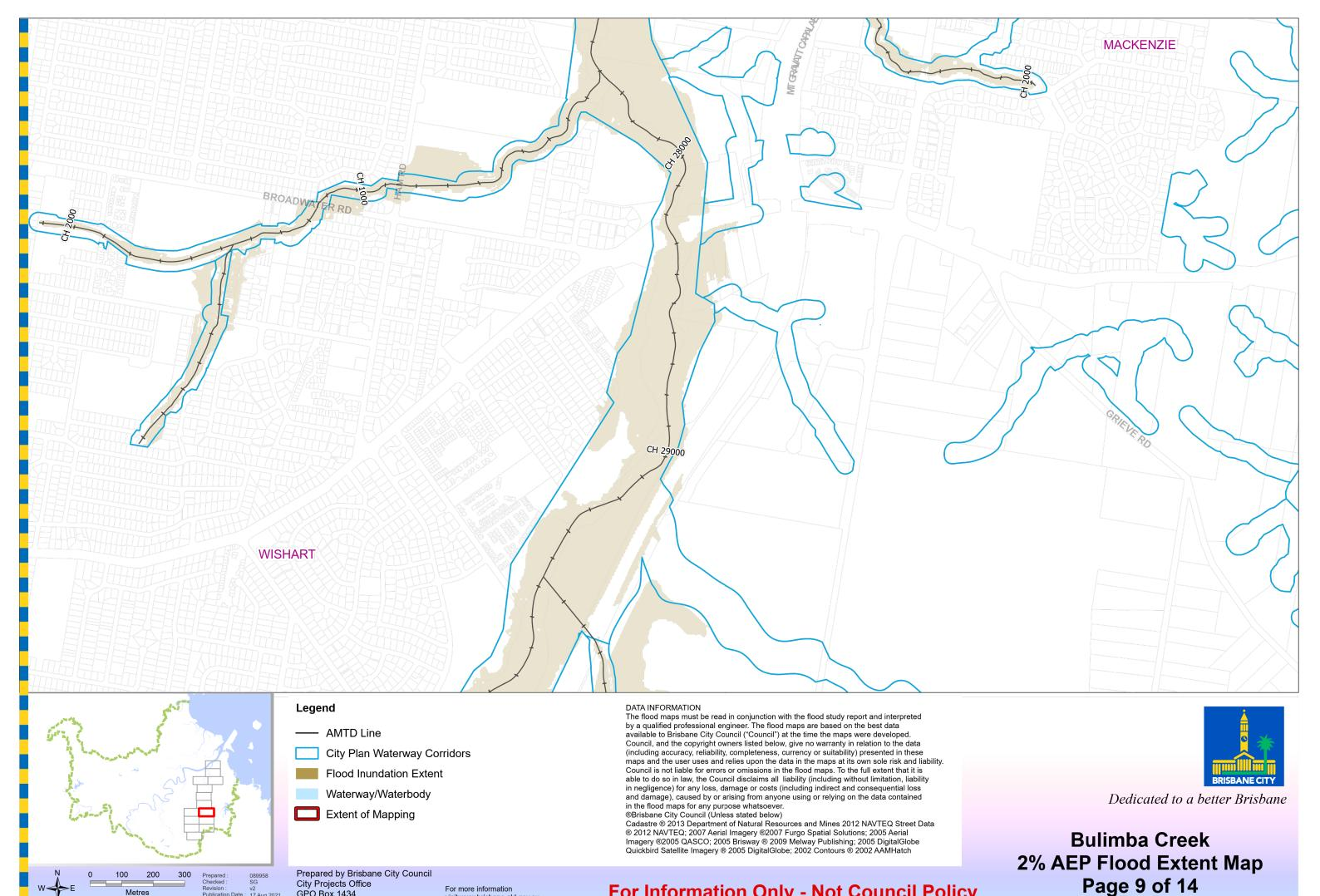
GPO Box 1434 Brisbane Qld 4001 **For Information Only - Not Council Policy**



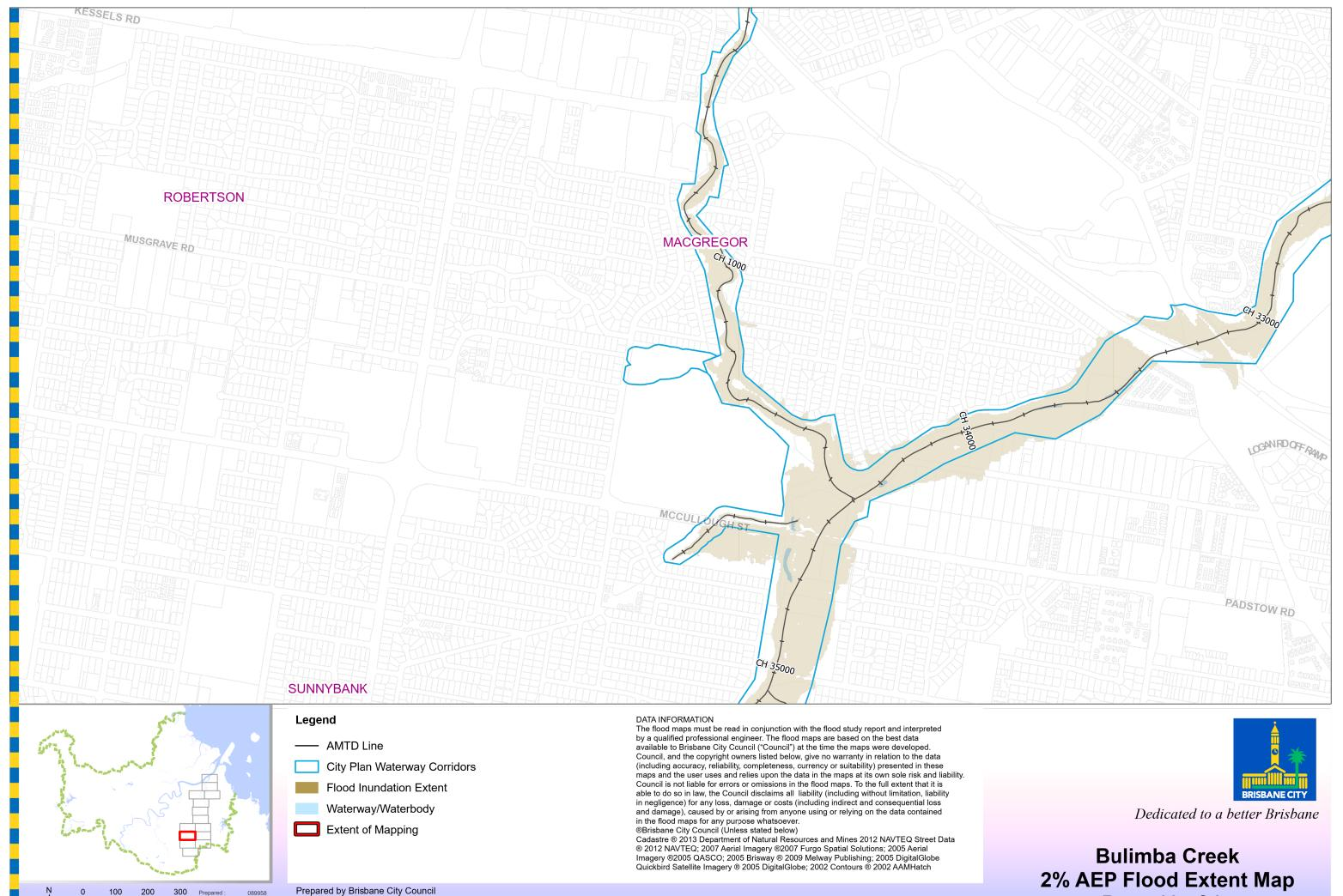
GPO Box 1434 Brisbane Qld 4001 For more information visit www.brisbane.qld.gov.au or call (07) 3403 8888

For Information Only - Not Council Policy

2% AEP Flood Extent Map **Page 8 of 14**

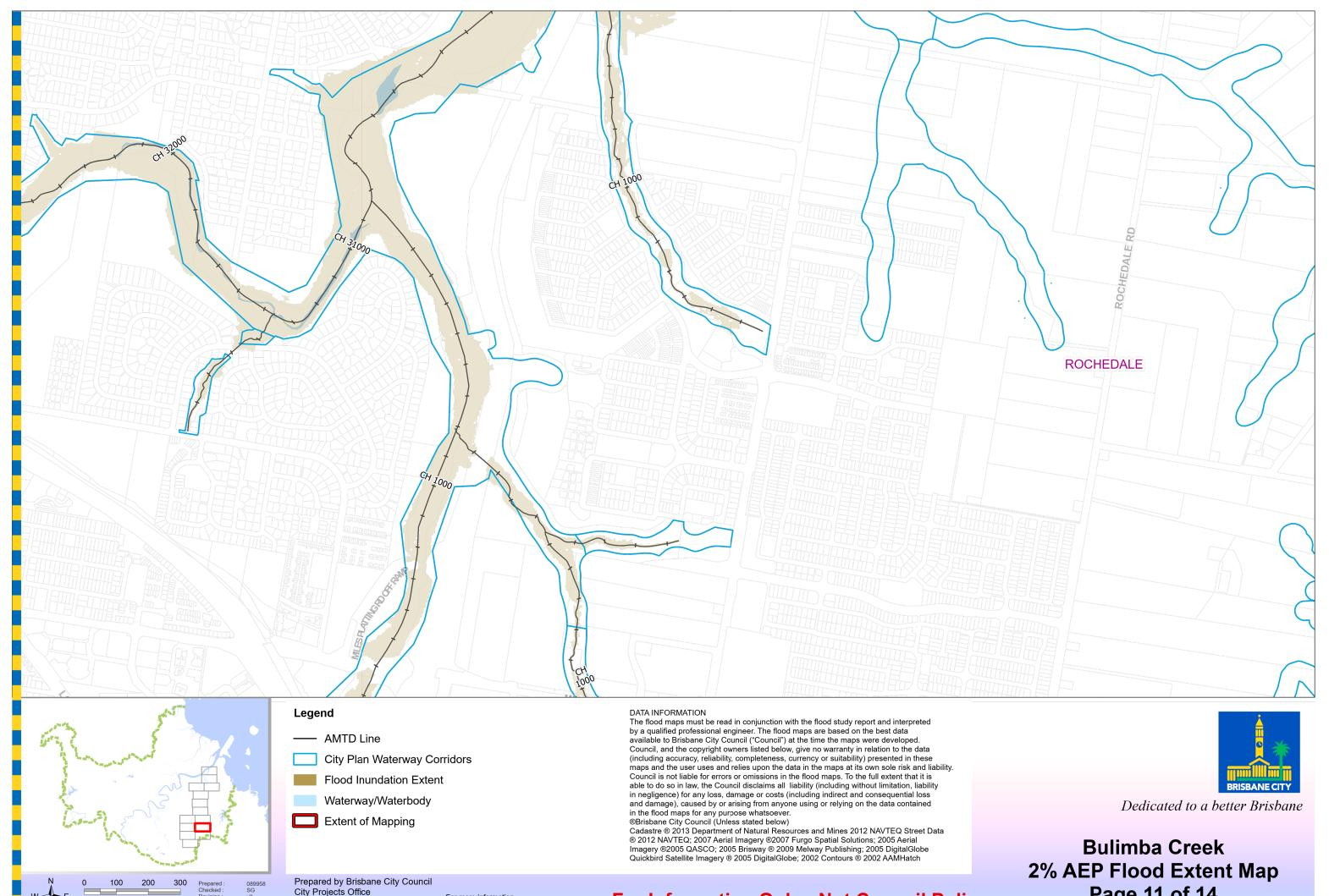


GPO Box 1434 Brisbane Qld 4001 **For Information Only - Not Council Policy**



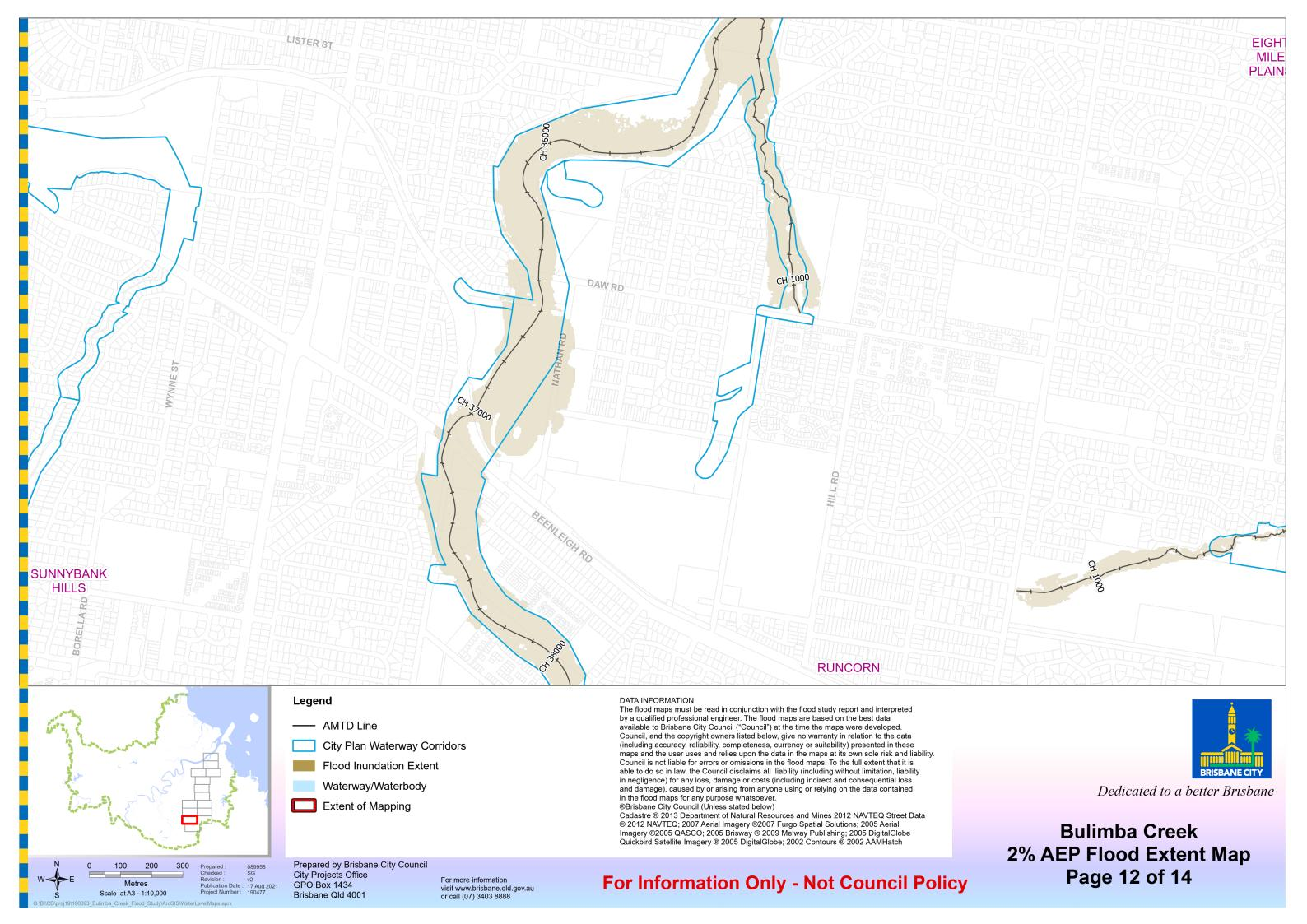
2% AEP Flood Extent Map Page 10 of 14

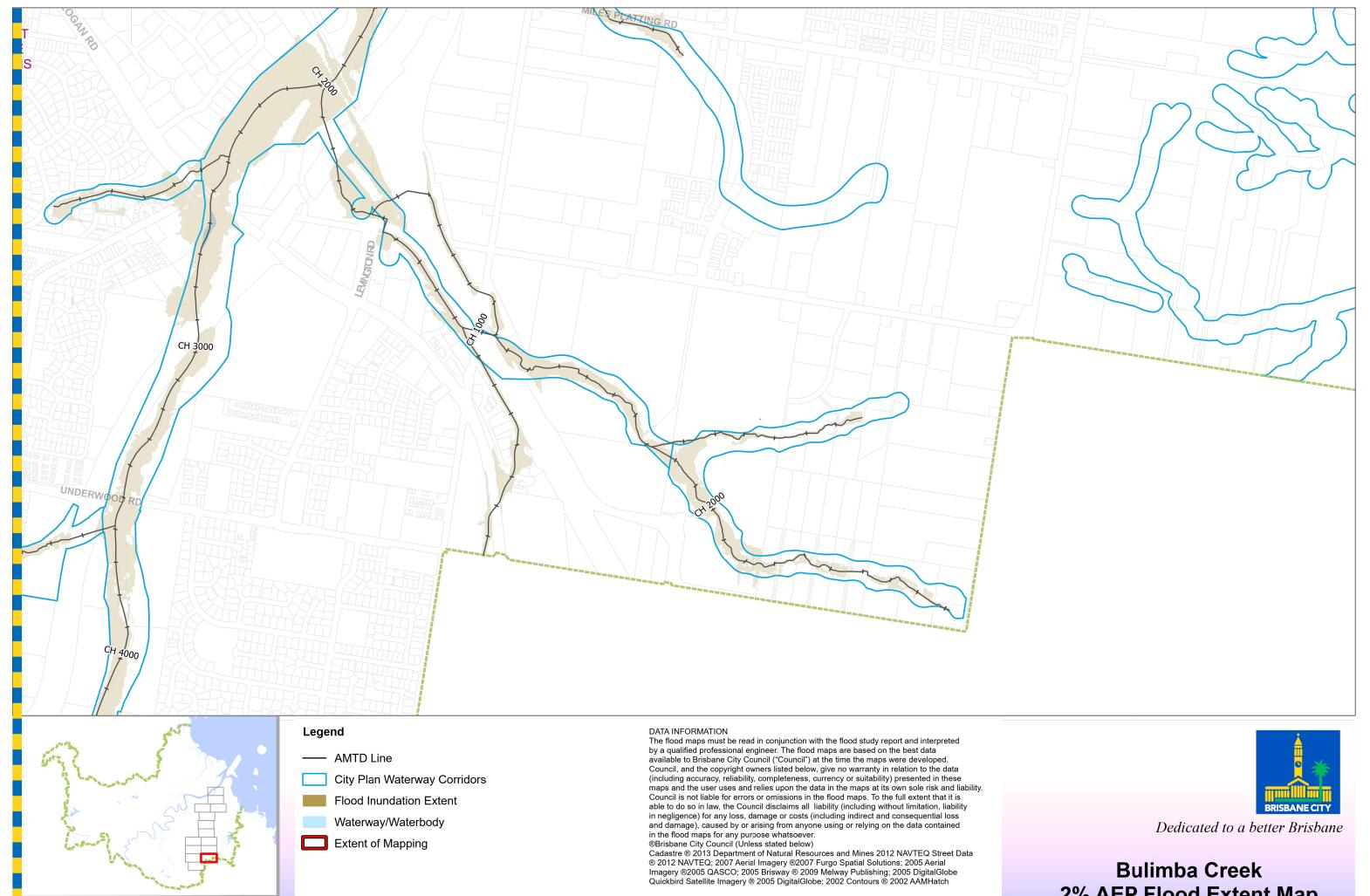
City Projects Office



GPO Box 1434 Brisbane Qld 4001 **For Information Only - Not Council Policy**

Page 11 of 14



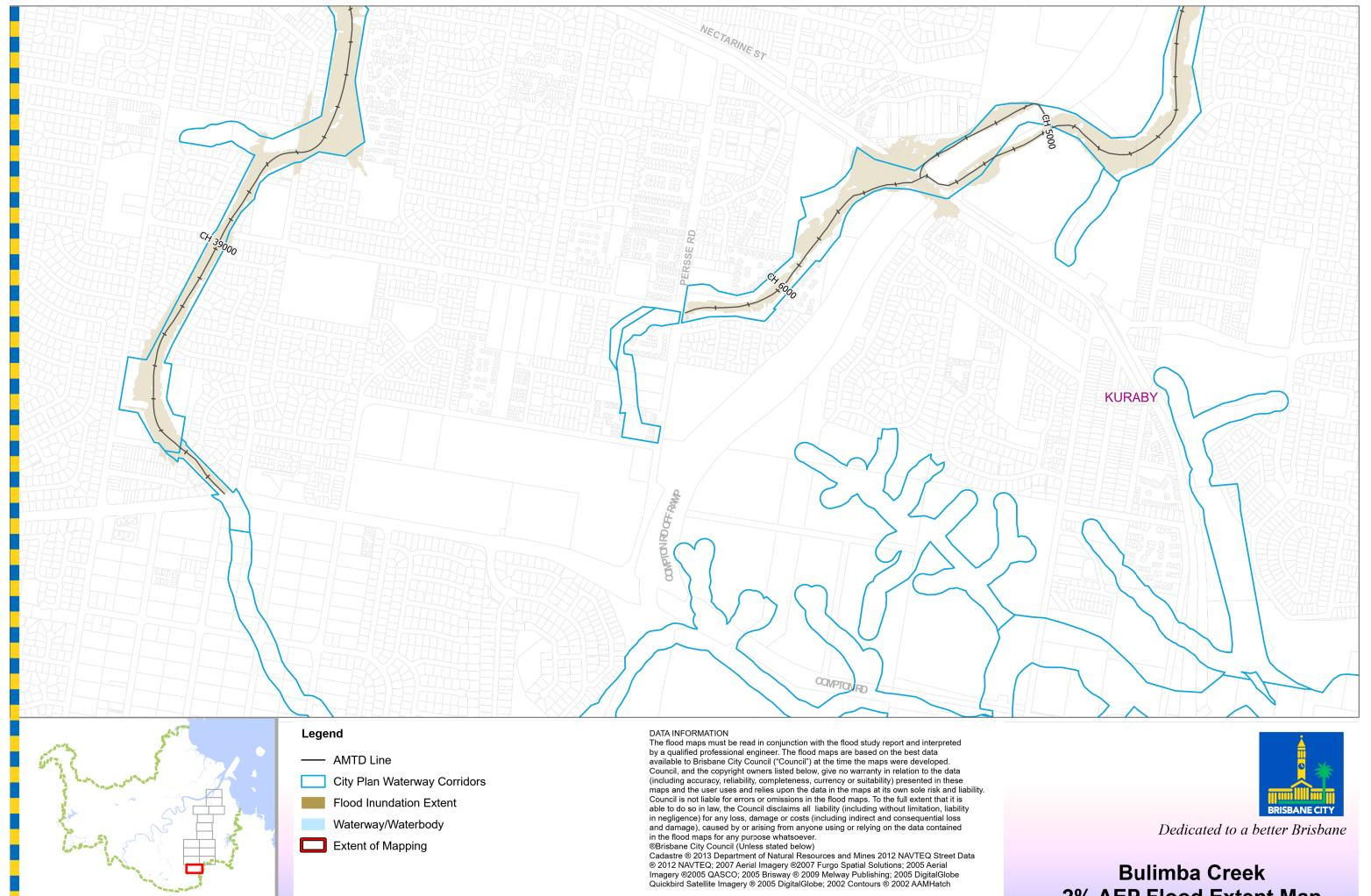


For more information visit www.brisbane.qld.gov.au or call (07) 3403 8888

City Projects Office

GPO Box 1434 Brisbane Qld 4001 For Information Only - Not Council Policy

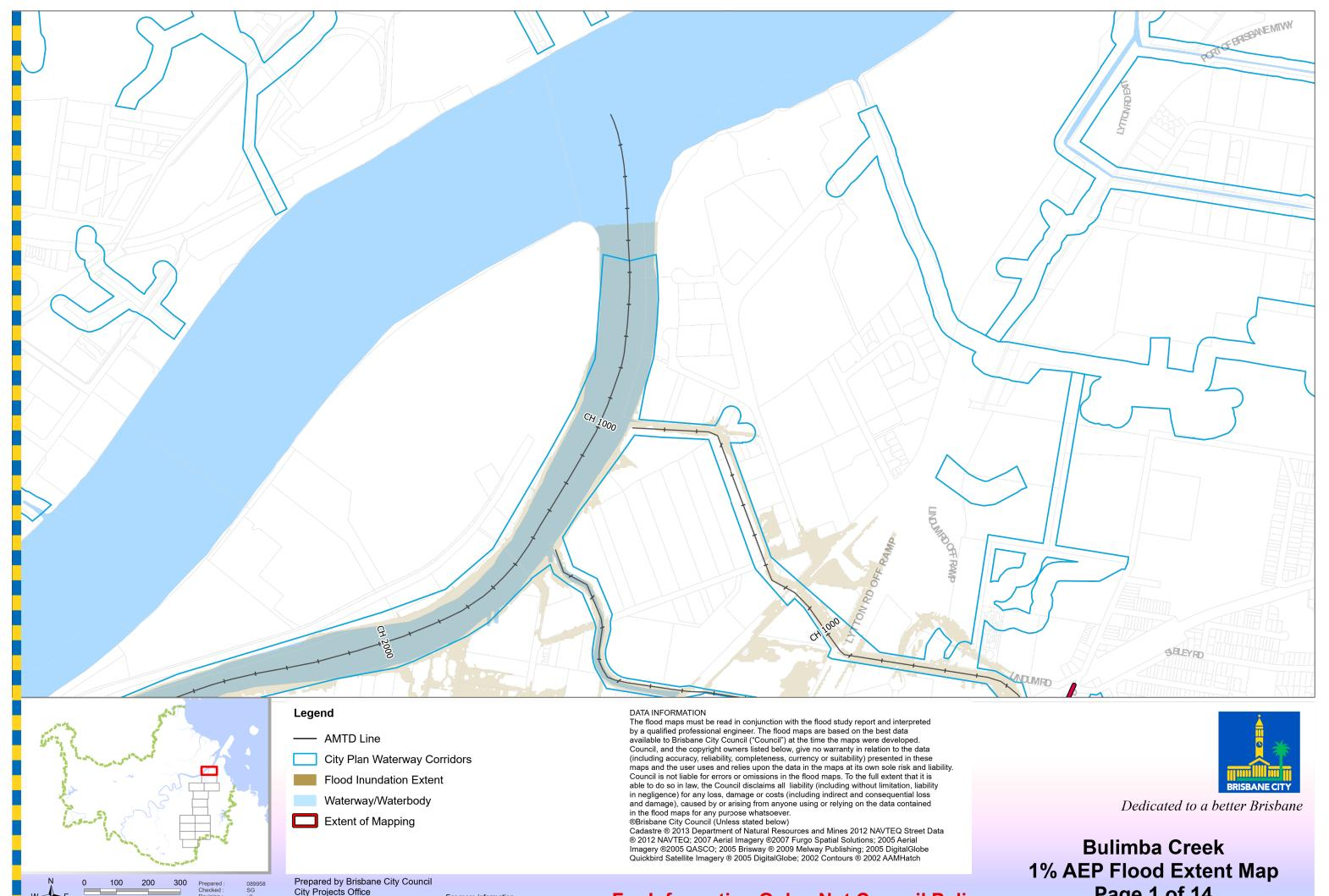
Bulimba Creek
2% AEP Flood Extent Map
Page 13 of 14



2% AEP Flood Extent Map
Page 14 of 14

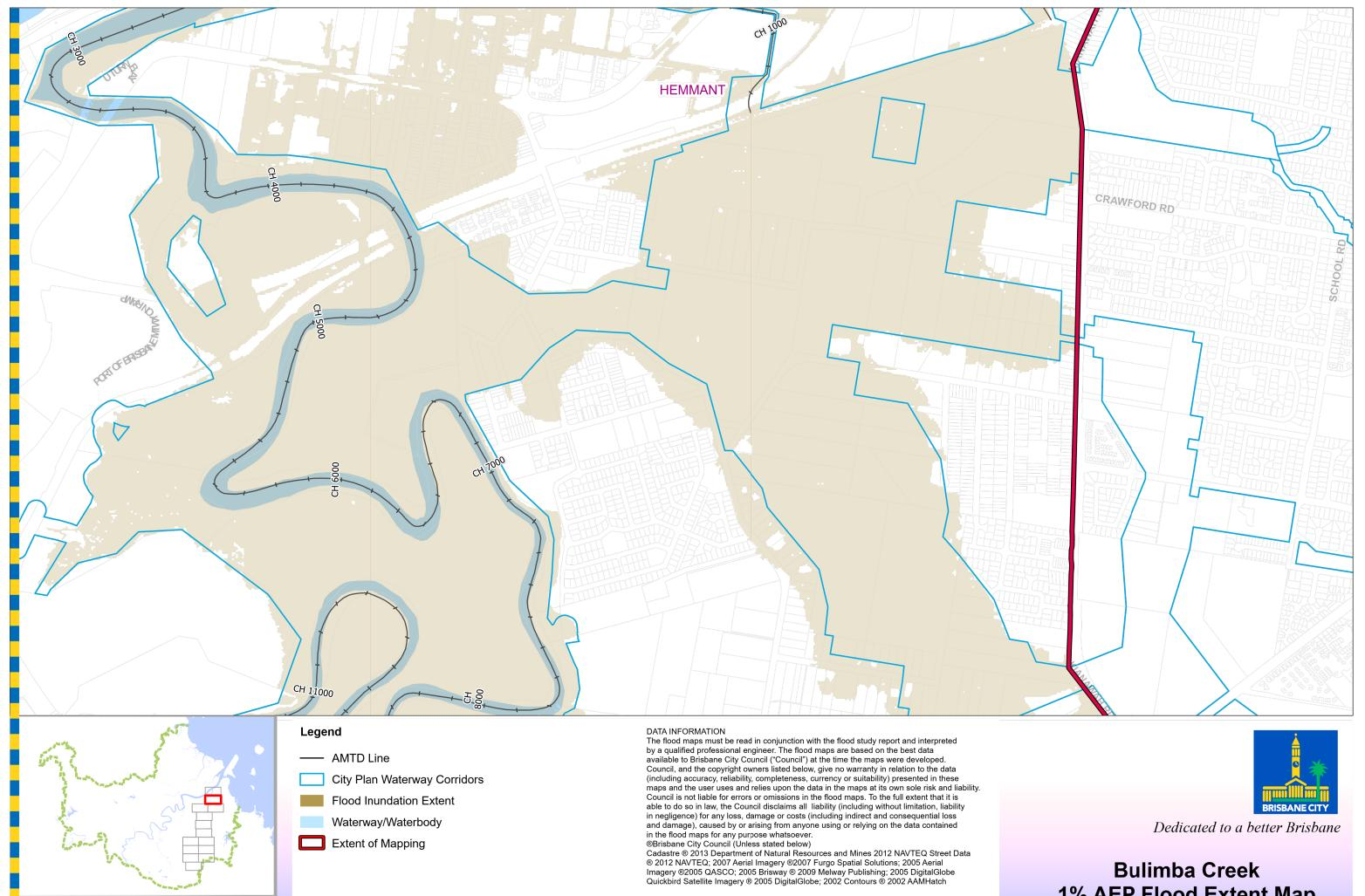
Prepared by Brisbane City Council

City Projects Office



GPO Box 1434 Brisbane Qld 4001 **For Information Only - Not Council Policy**

Page 1 of 14

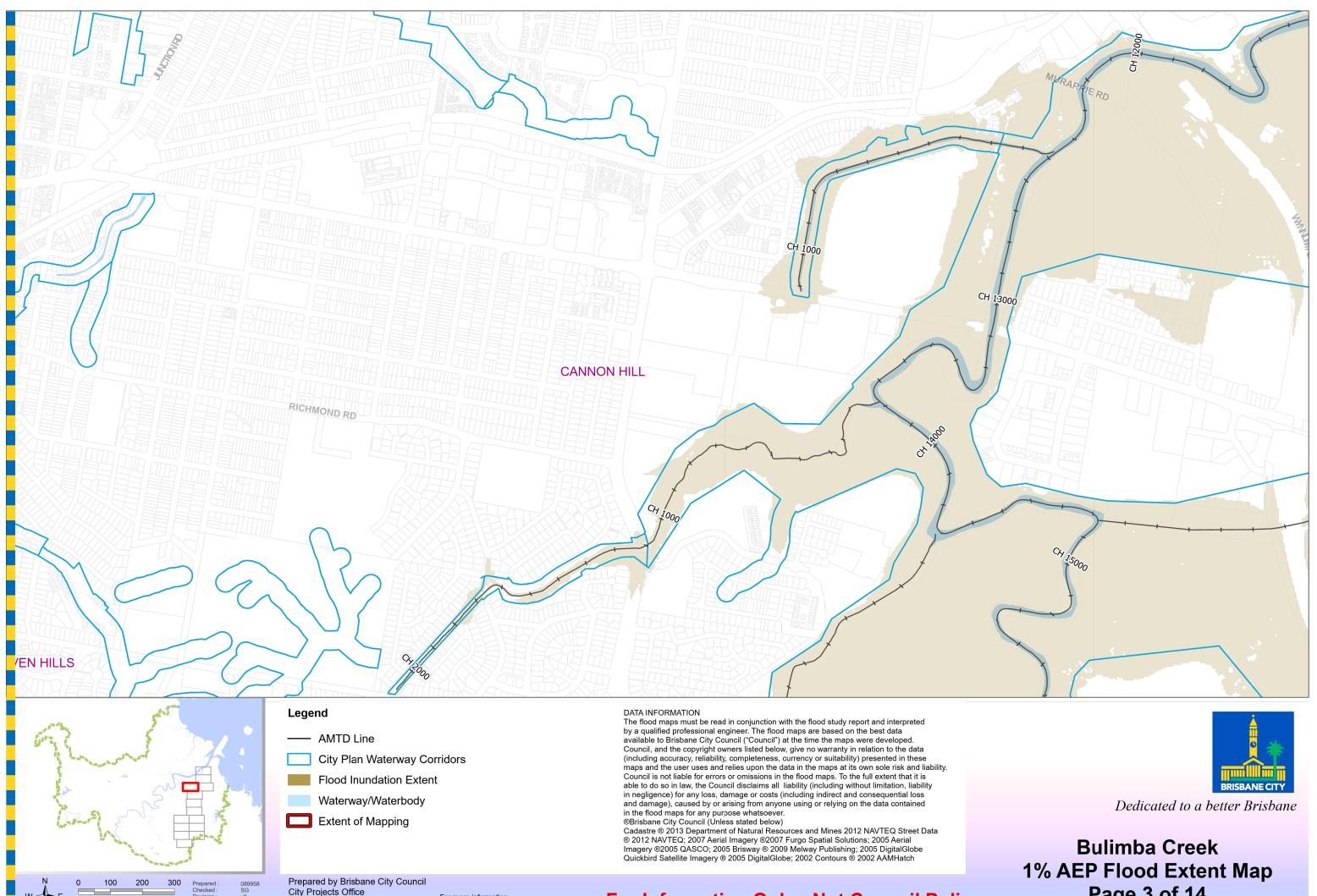


For more information visit www.brisbane.qld.gov.au or call (07) 3403 8888

City Projects Office

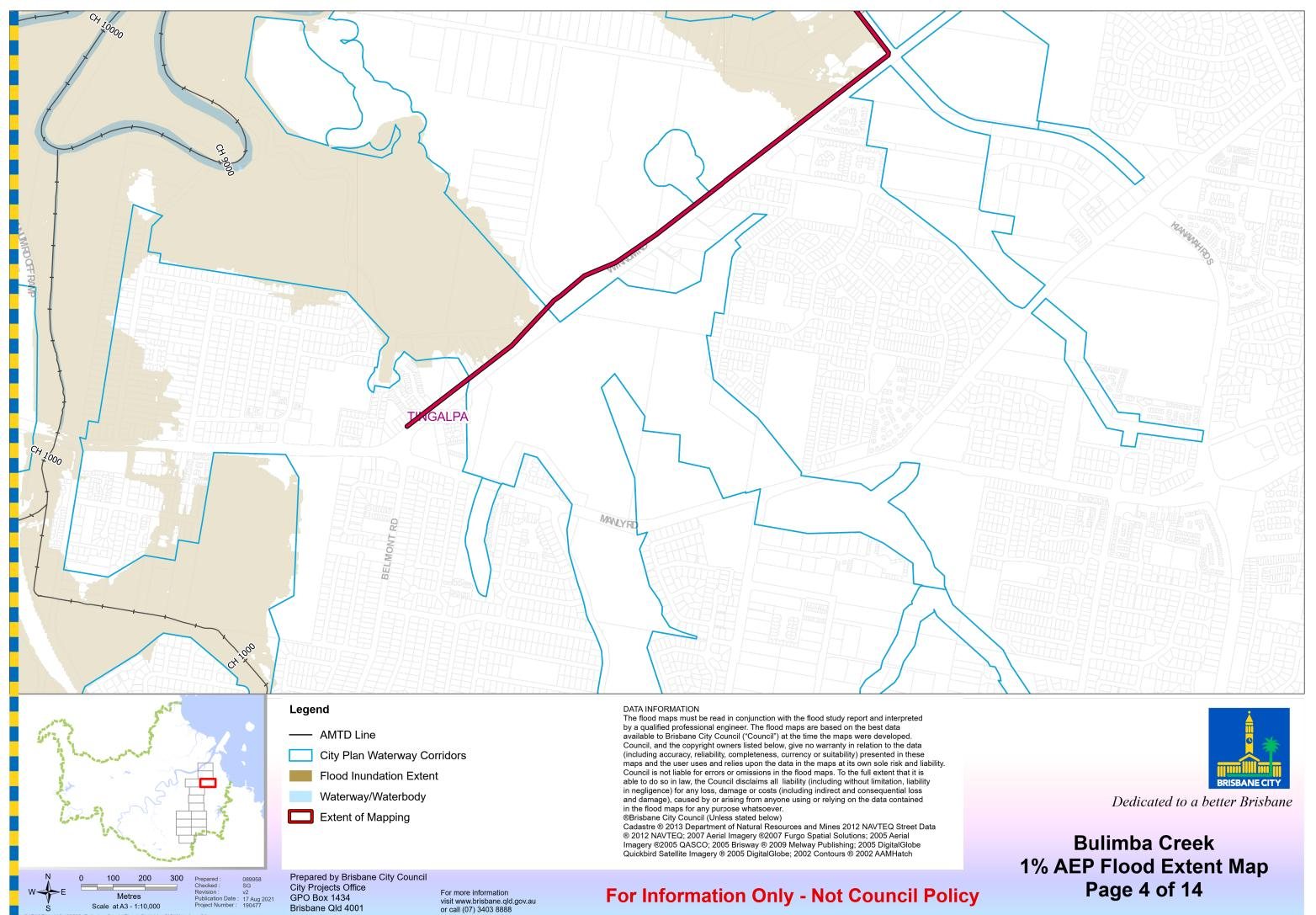
GPO Box 1434 Brisbane Qld 4001 For Information Only - Not Council Policy

Bulimba Creek
1% AEP Flood Extent Map
Page 2 of 14



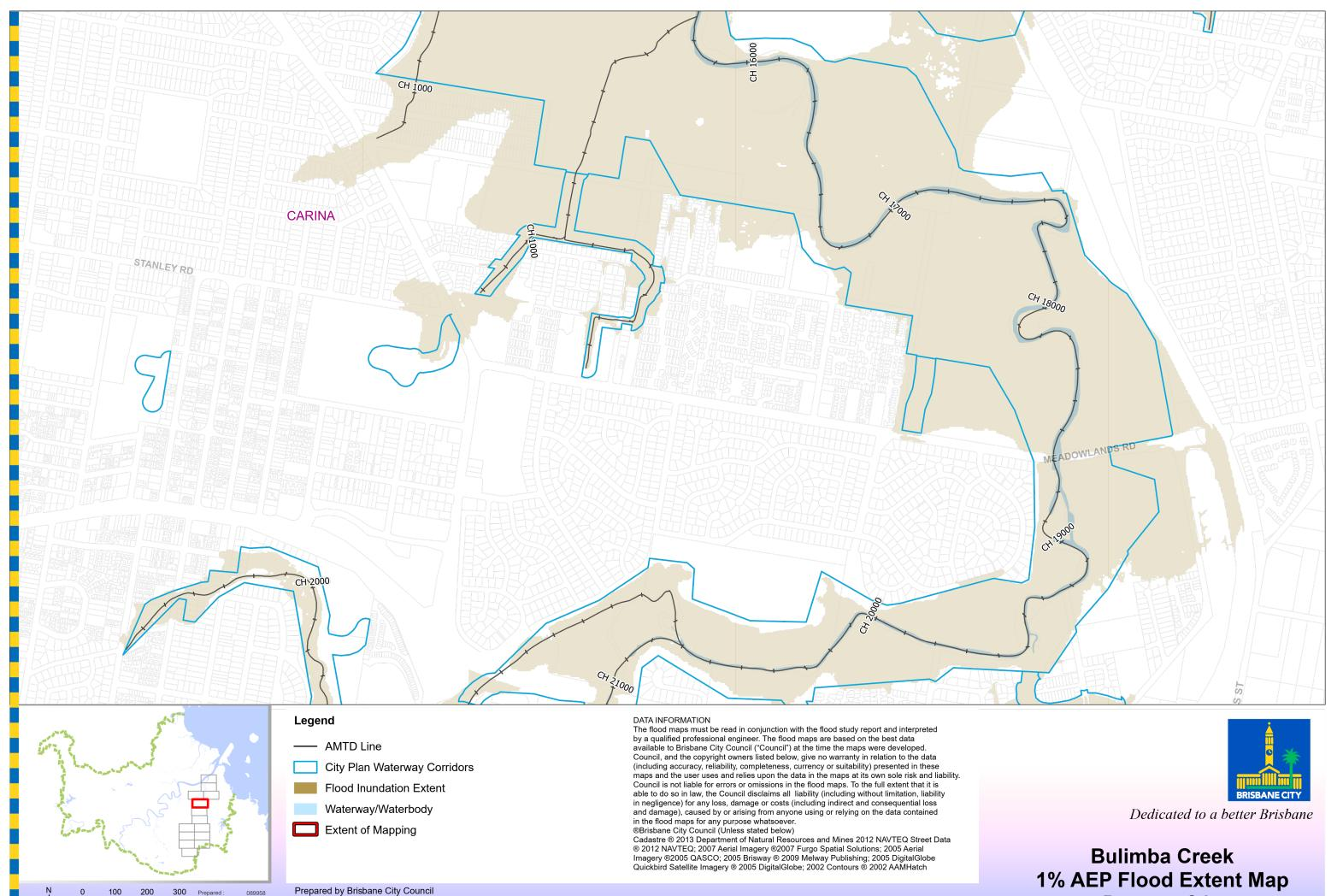
GPO Box 1434 Brisbane Qld 4001 **For Information Only - Not Council Policy**

Page 3 of 14



GPO Box 1434 Brisbane Qld 4001 **For Information Only - Not Council Policy**

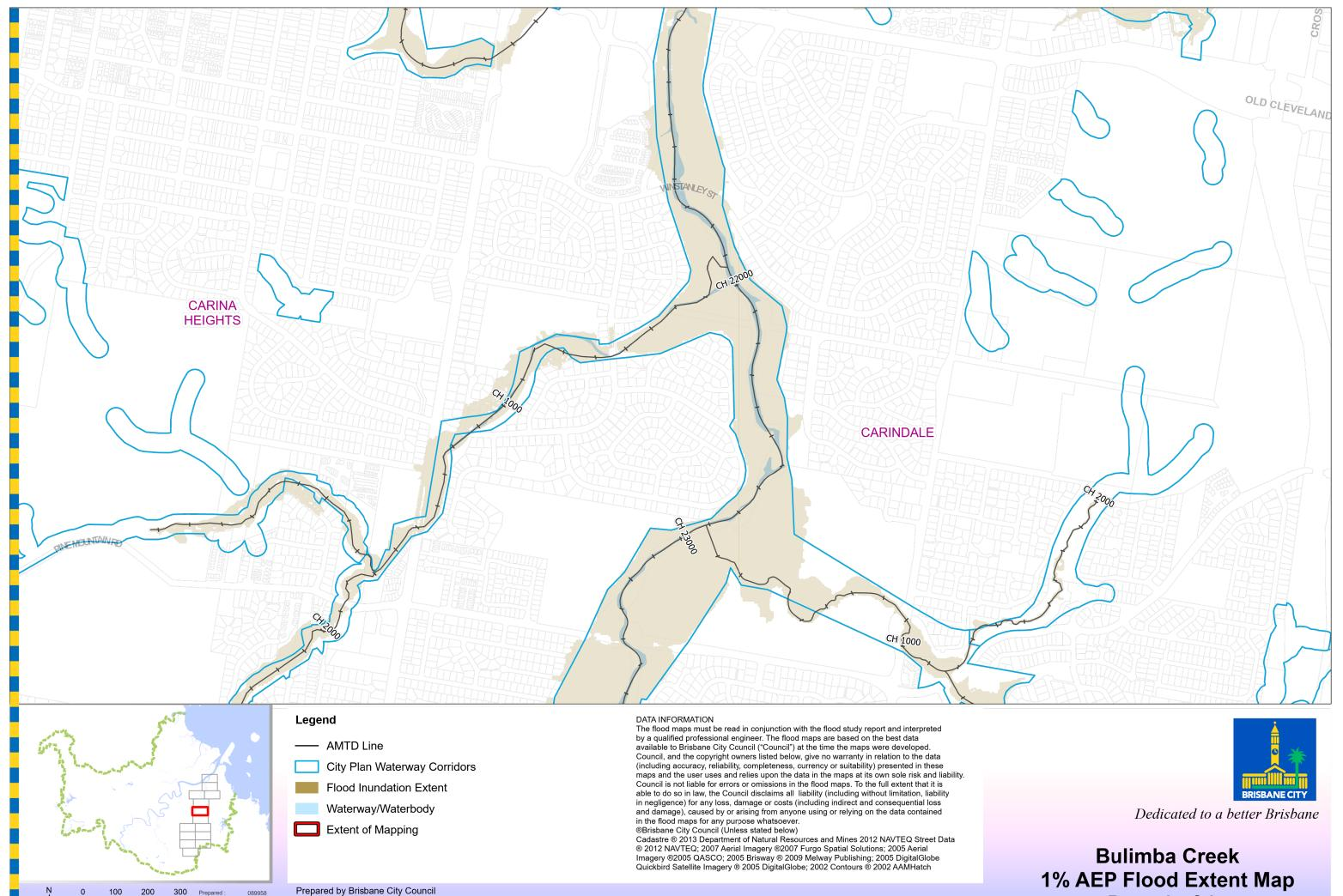
Page 4 of 14



1% AEP Flood Extent Map **Page 5 of 14**

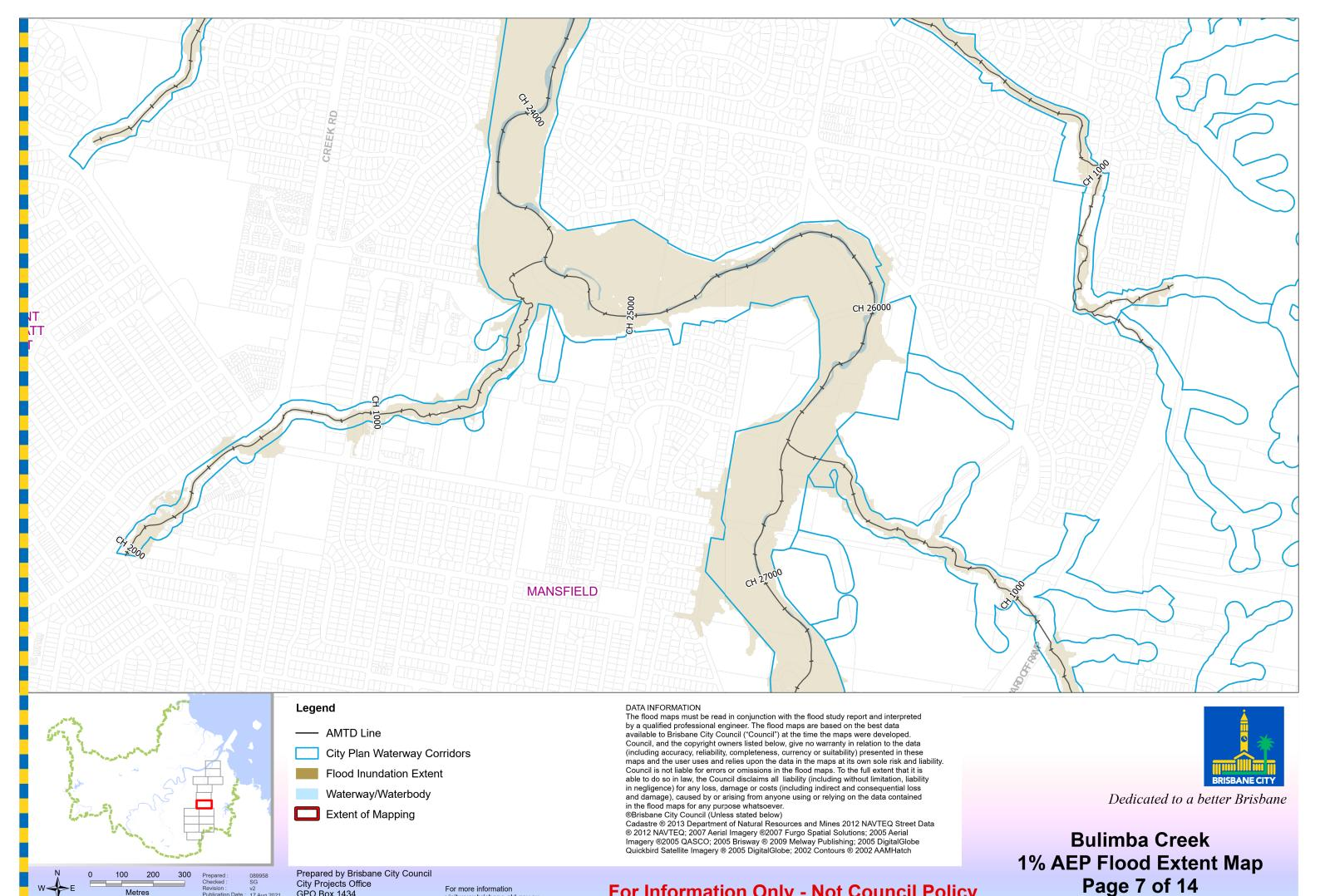
For more information visit www.brisbane.qld.gov.au or call (07) 3403 8888

City Projects Office

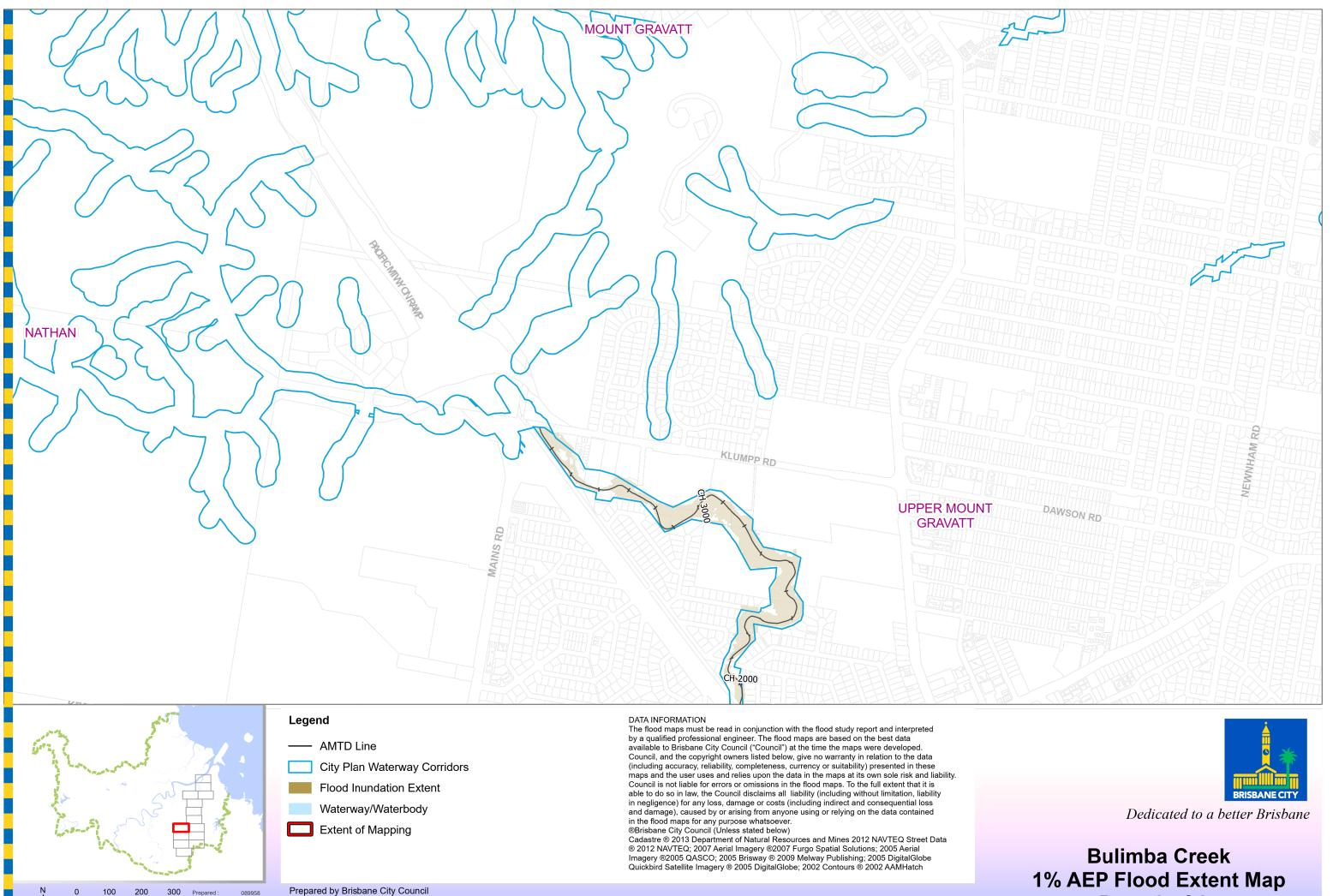


1% AEP Flood Extent Map Page 6 of 14

City Projects Office



GPO Box 1434 Brisbane Qld 4001 **For Information Only - Not Council Policy**

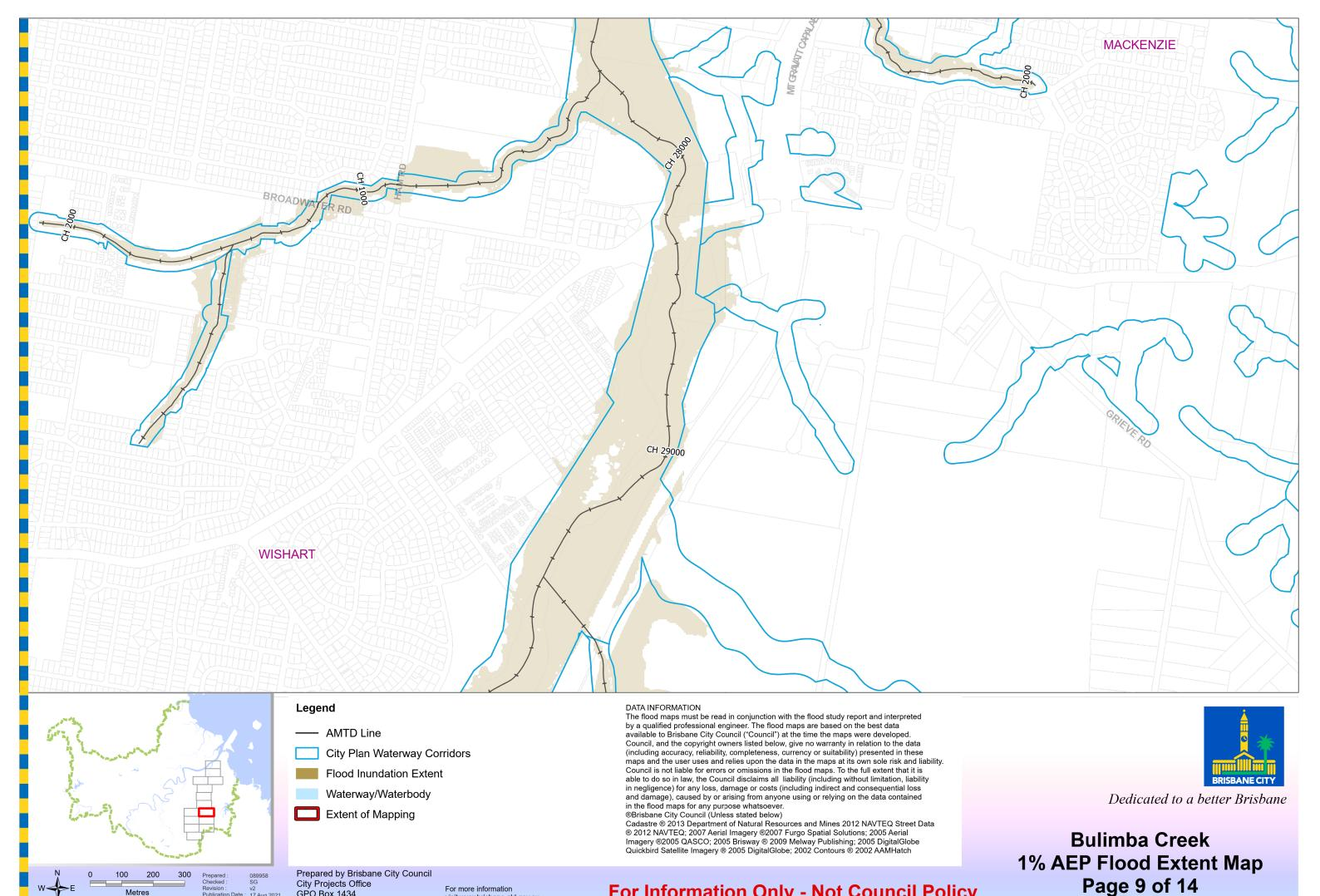


City Projects Office

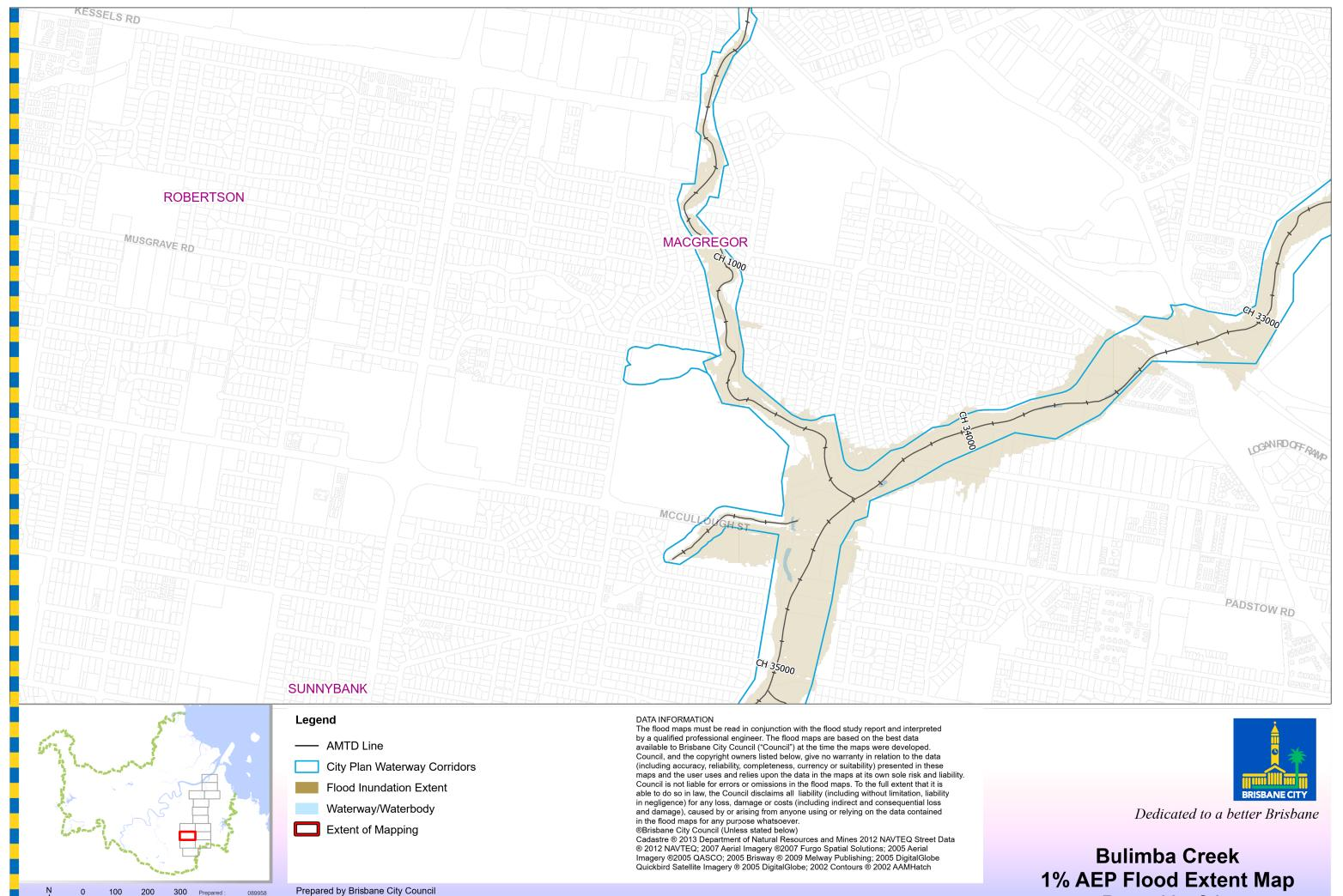
GPO Box 1434 Brisbane Qld 4001 For more information visit www.brisbane.qld.gov.au or call (07) 3403 8888

For Information Only - Not Council Policy

1% AEP Flood Extent Map **Page 8 of 14**

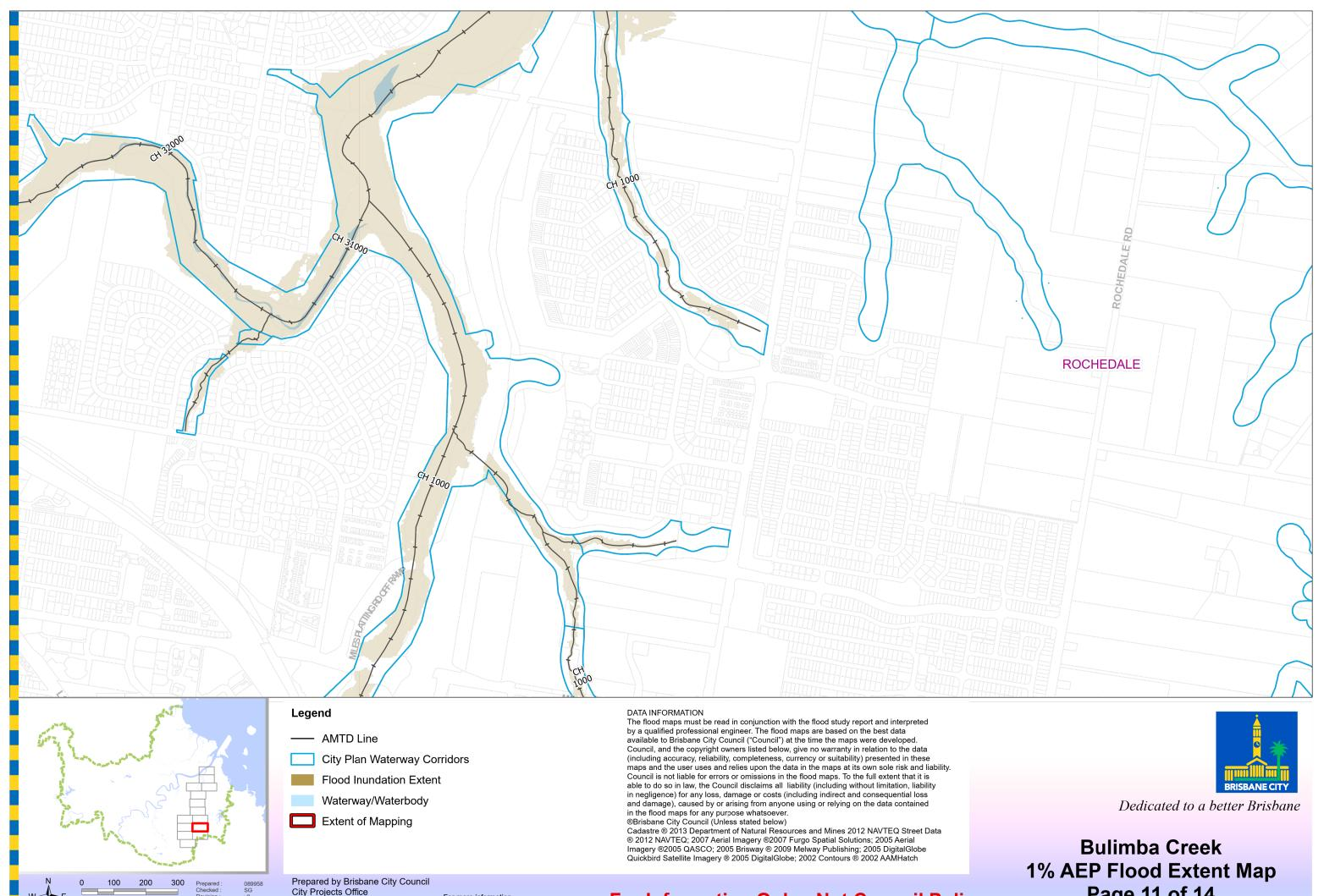


GPO Box 1434 Brisbane Qld 4001 **For Information Only - Not Council Policy**



1% AEP Flood Extent Map Page 10 of 14

City Projects Office



GPO Box 1434 Brisbane Qld 4001 **For Information Only - Not Council Policy**

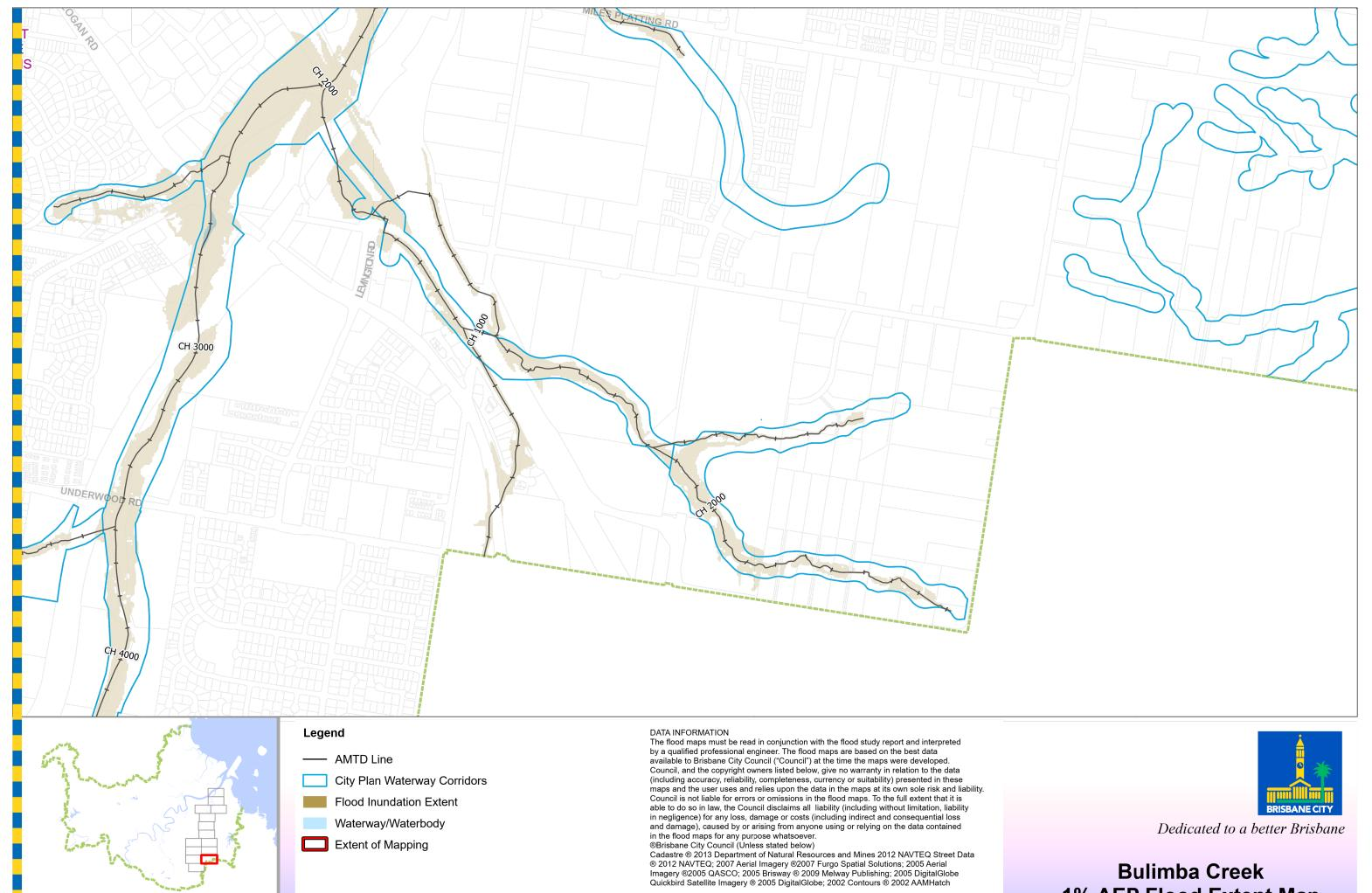
Page 11 of 14



Brisbane Qld 4001

For Information Only - Not Council Policy

Page 12 of 14



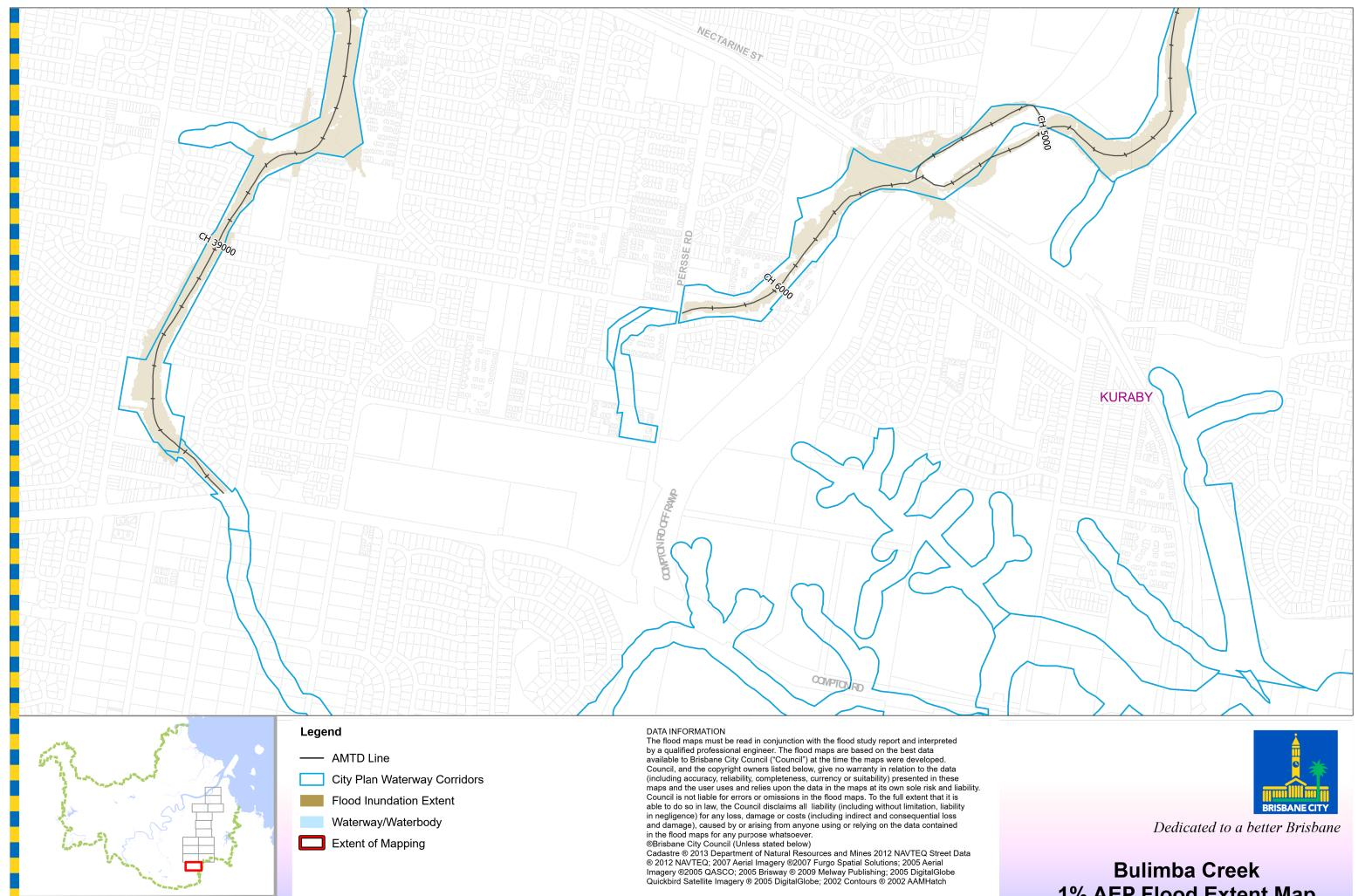
Bulimba Creek
1% AEP Flood Extent Map
Page 13 of 14

Metres Publication Date : V2 Publication Date : 17 Aug 2021 Project Number : 190477 Brisbane Qld 4001

Prepared by Brisbane City Council

City Projects Office

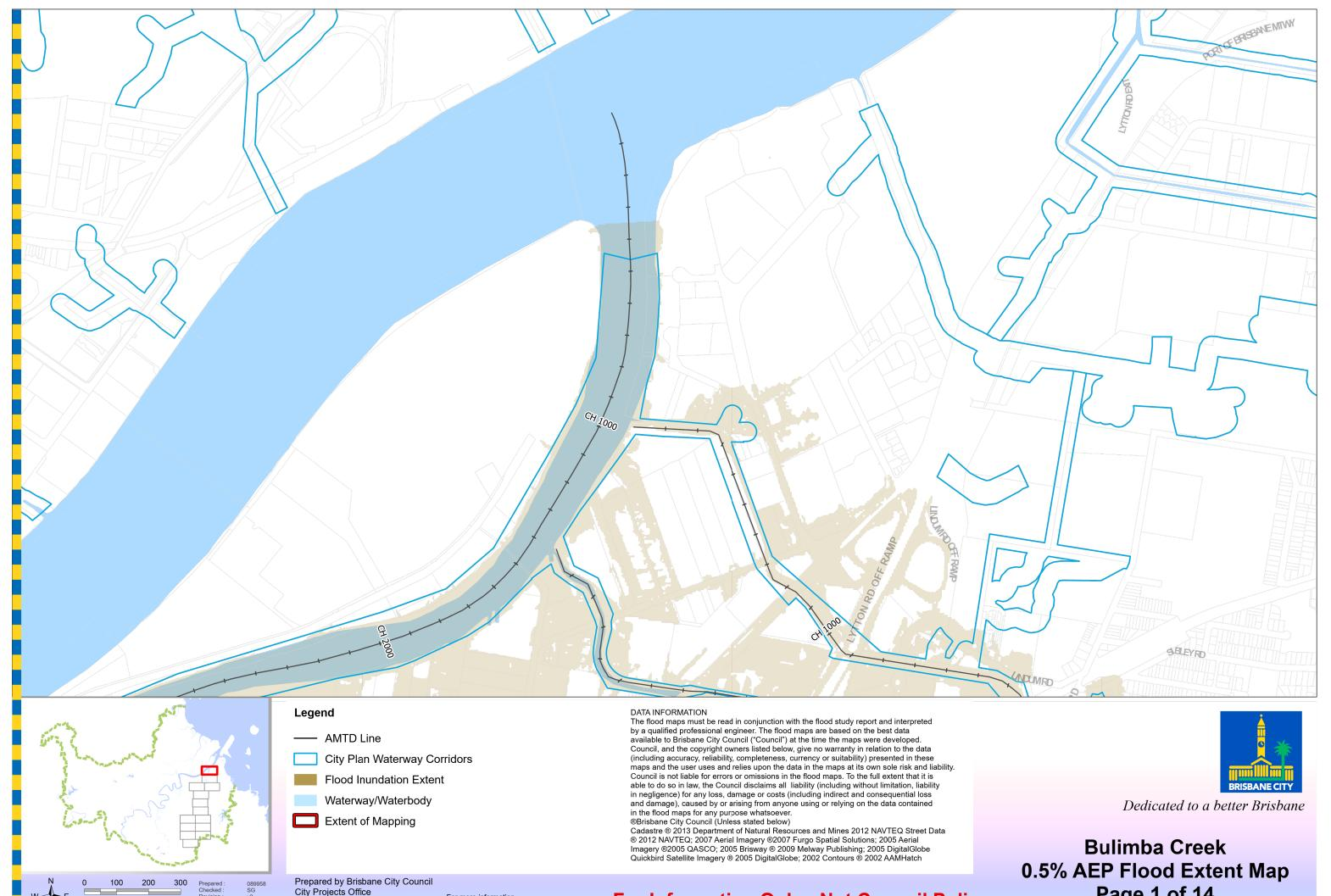
For more information visit www.brisbane.qld.gov.au or call (07) 3403 8888



1% AEP Flood Extent Map
Page 14 of 14

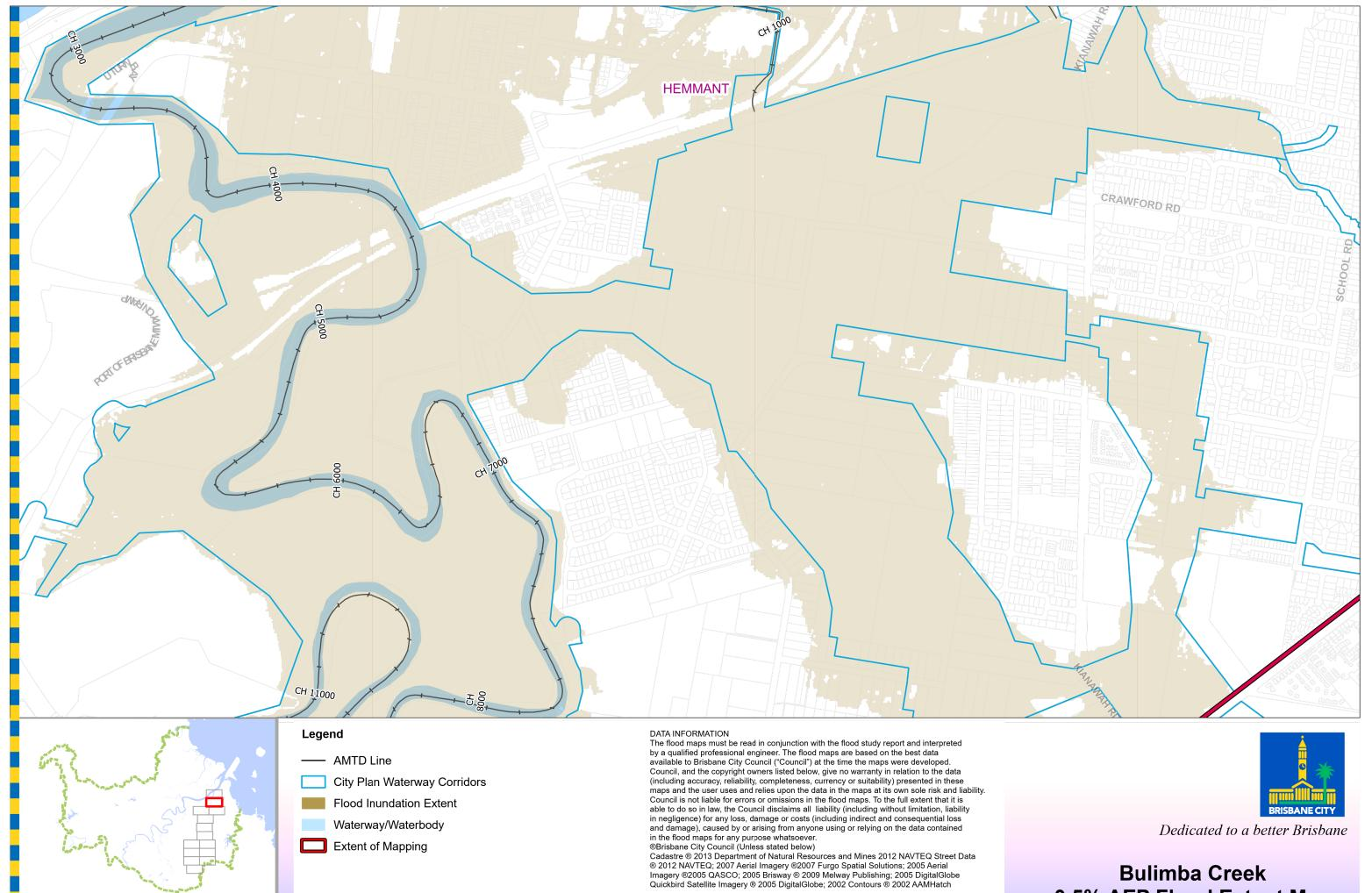
Prepared by Brisbane City Council

City Projects Office



GPO Box 1434 Brisbane Qld 4001 **For Information Only - Not Council Policy**

Page 1 of 14

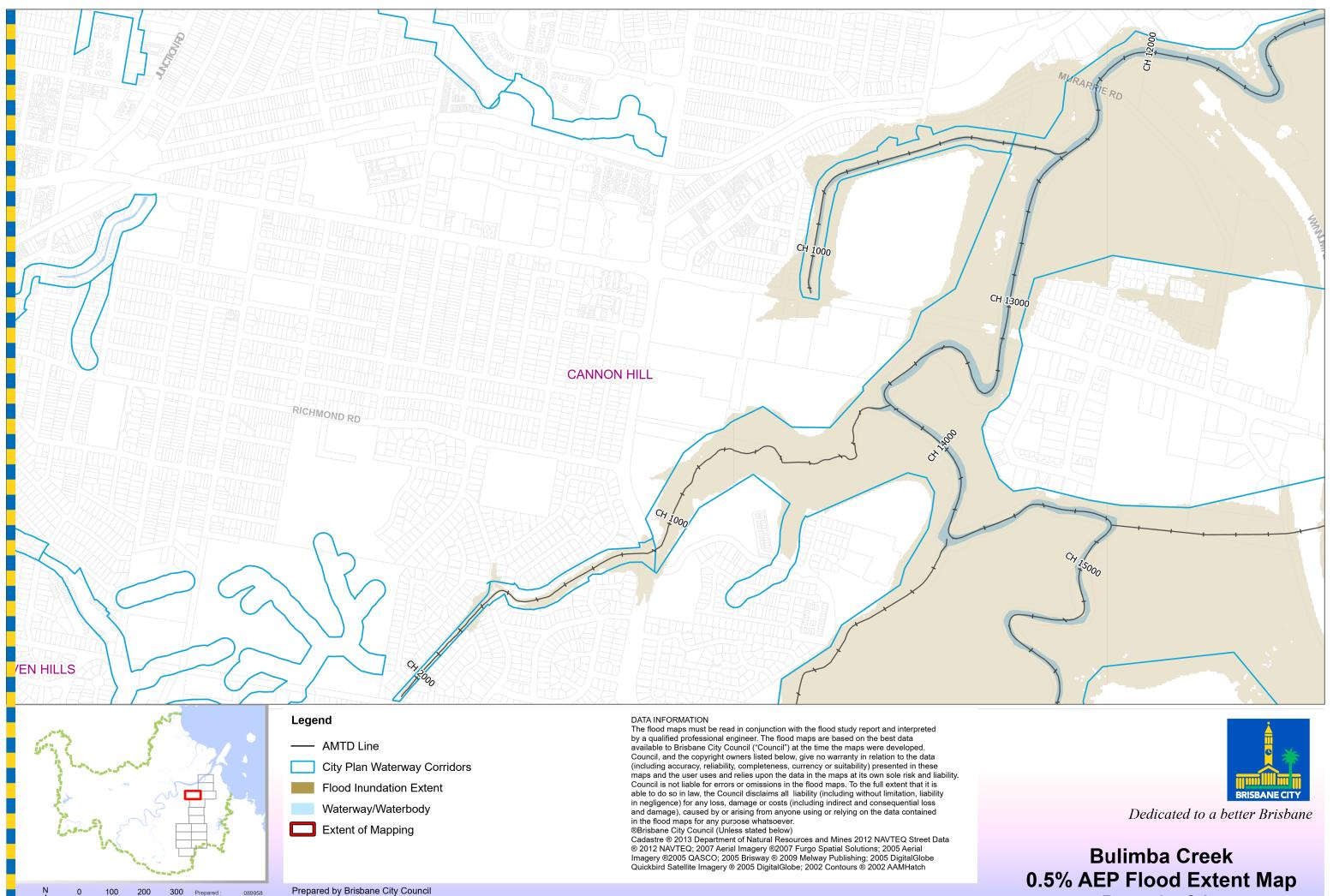


For more information visit www.brisbane.qld.gov.au or call (07) 3403 8888

City Projects Office

GPO Box 1434 Brisbane Qld 4001 **For Information Only - Not Council Policy**

Bulimba Creek
0.5% AEP Flood Extent Map
Page 2 of 14



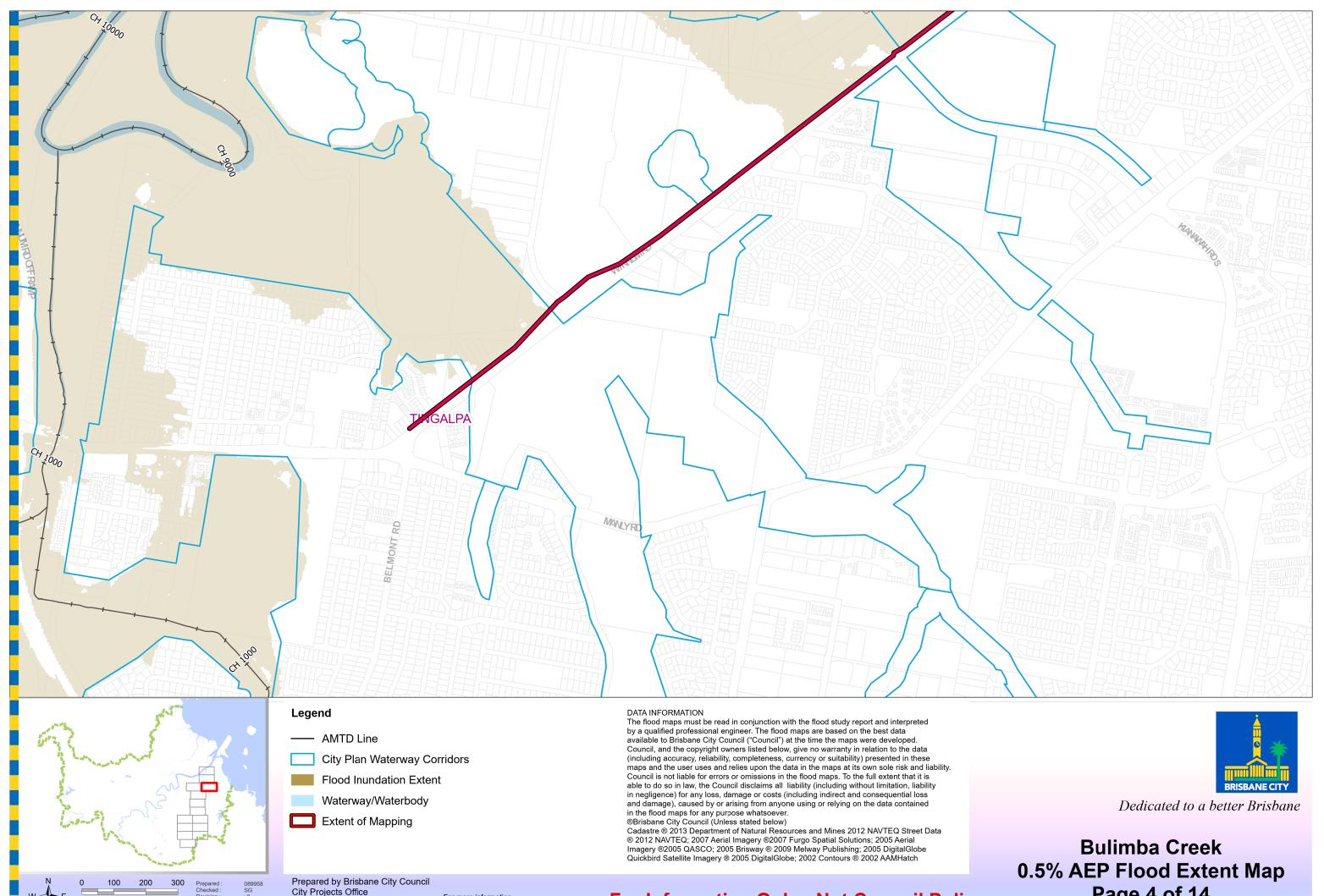
City Projects Office

GPO Box 1434 Brisbane Qld 4001 For more information visit www.brisbane.qld.gov.au or call (07) 3403 8888

For Information Only - Not Council Policy

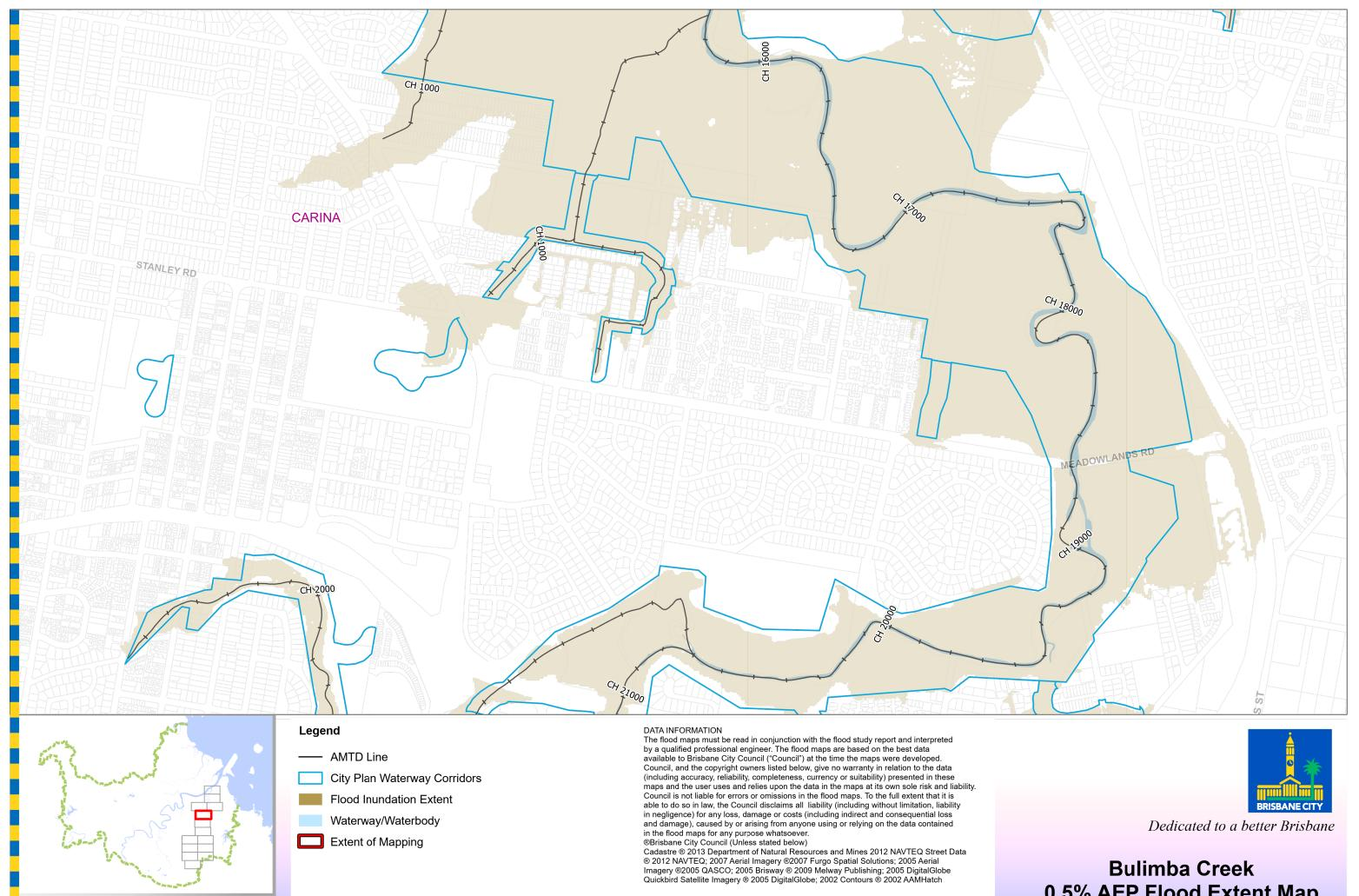
0.5% AEP Flood Extent Map

Page 3 of 14



GPO Box 1434 Brisbane Qld 4001 **For Information Only - Not Council Policy**

Page 4 of 14

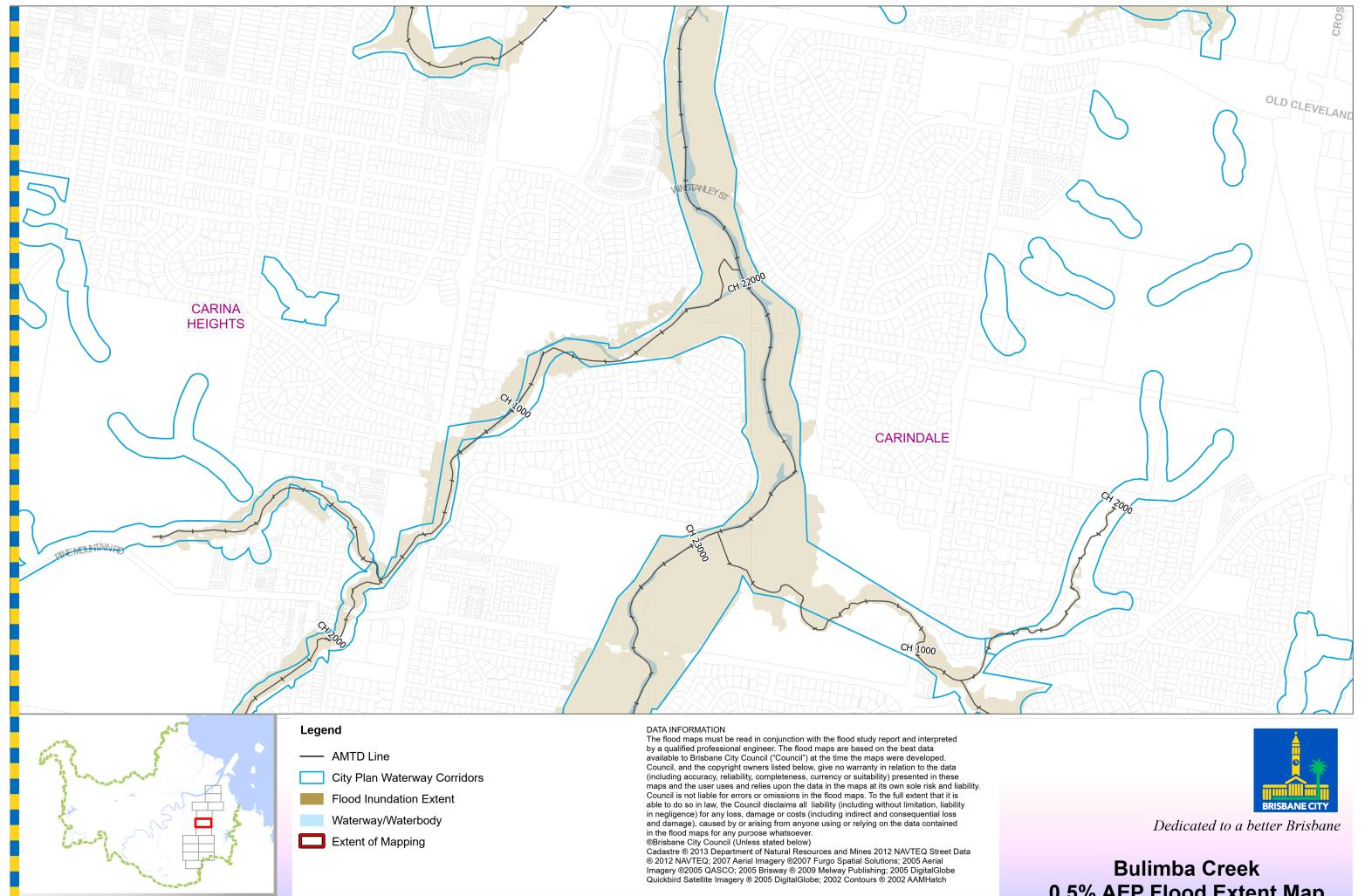


For more information visit www.brisbane.qld.gov.au or call (07) 3403 8888

City Projects Office

GPO Box 1434 Brisbane Qld 4001 **For Information Only - Not Council Policy**

0.5% AEP Flood Extent Map **Page 5 of 14**

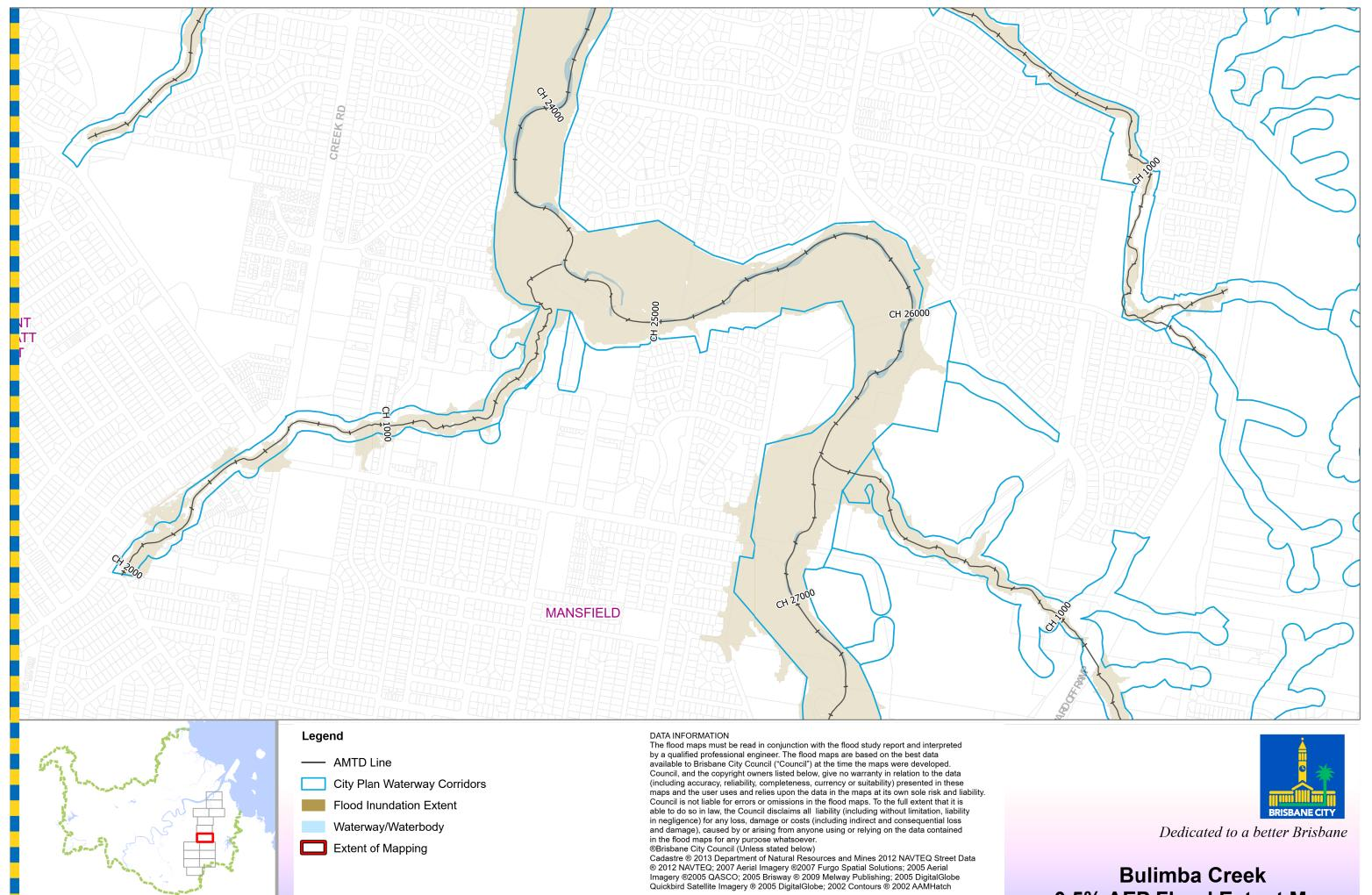


0.5% AEP Flood Extent Map Page 6 of 14

Prepared by Brisbane City Council

For more information visit www.brisbane.qld.gov.au or call (07) 3403 8888

City Projects Office

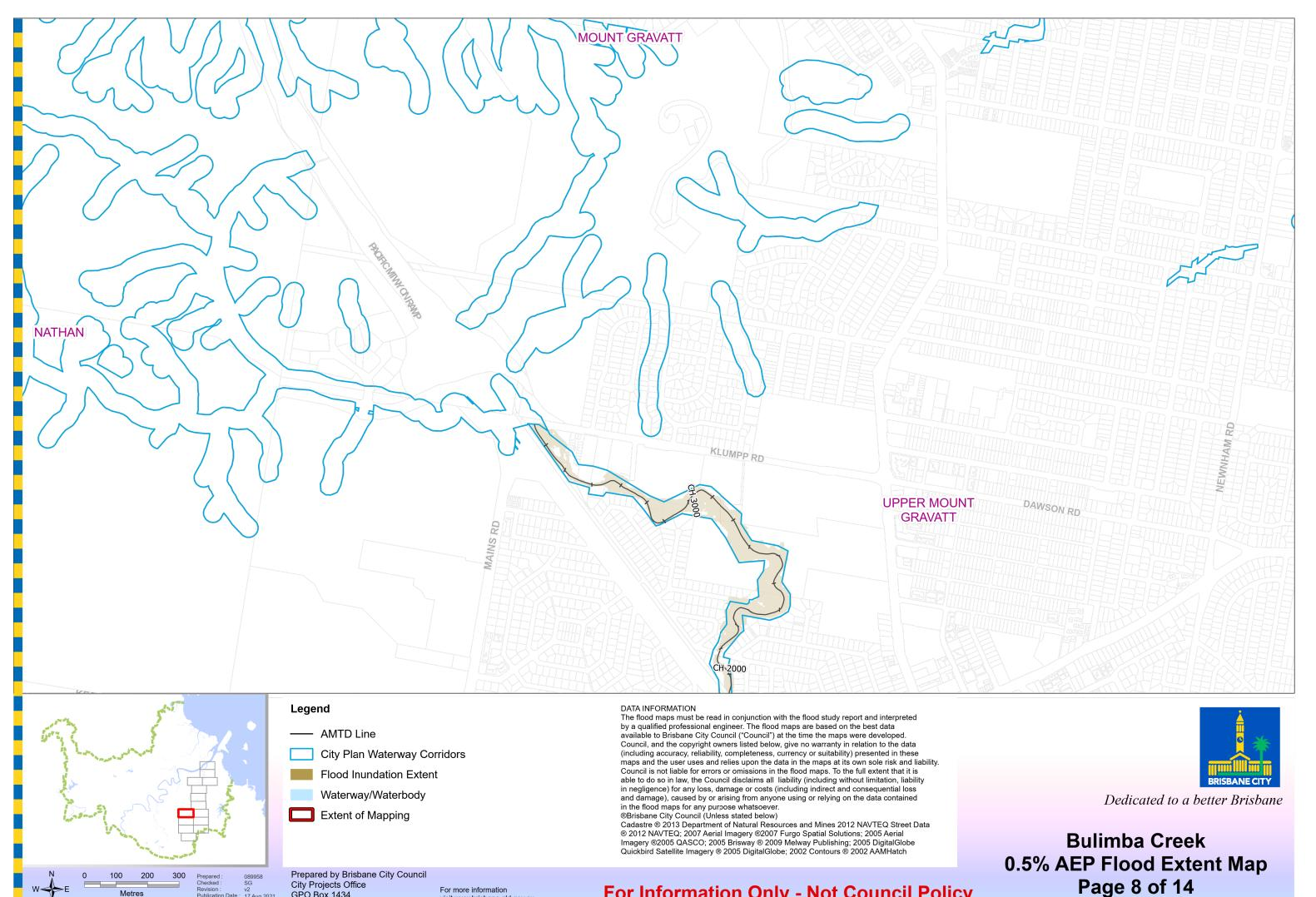


0.5% AEP Flood Extent Map **Page 7 of 14**

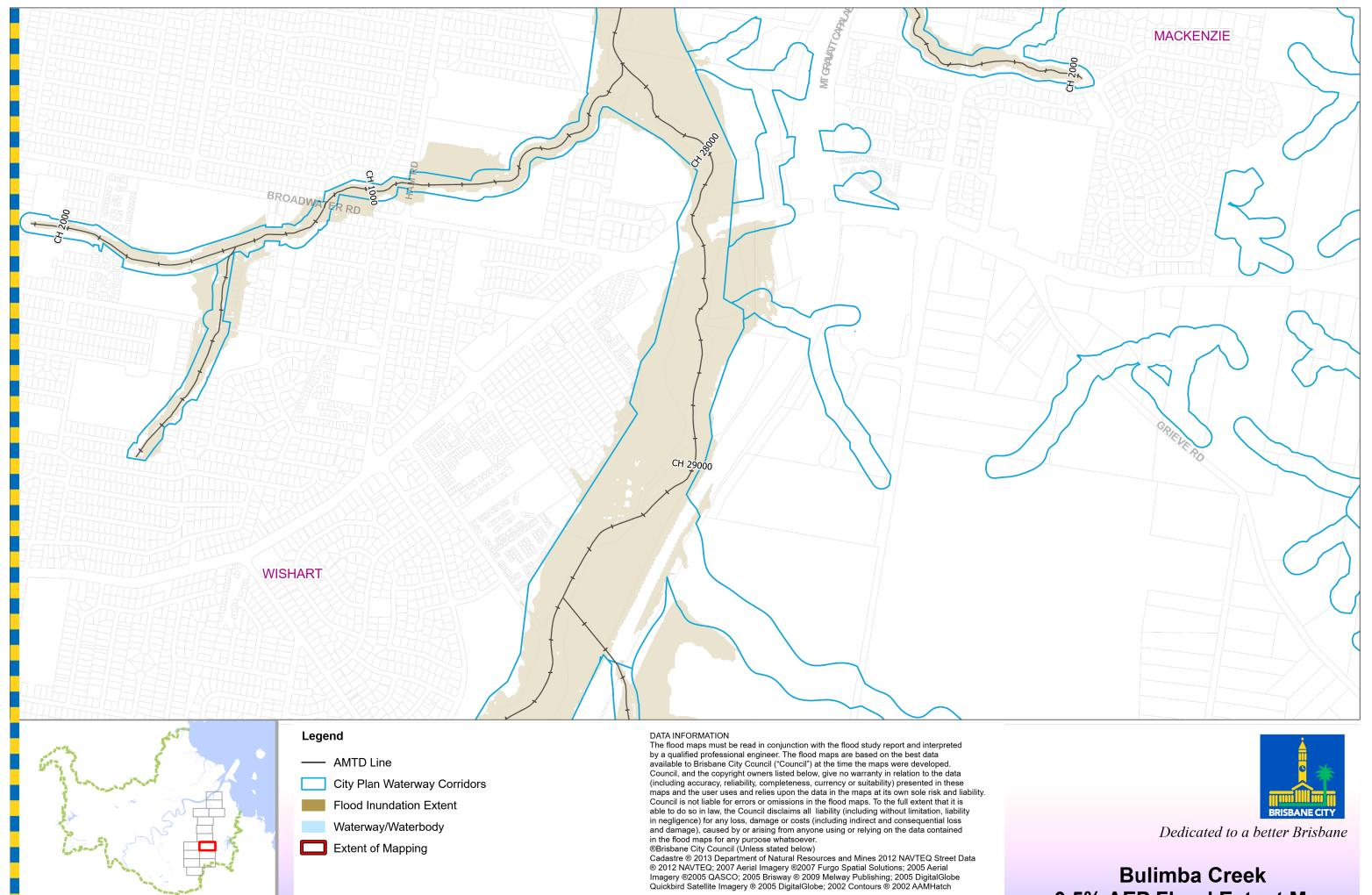
Prepared by Brisbane City Council

For more information visit www.brisbane.qld.gov.au or call (07) 3403 8888

City Projects Office



GPO Box 1434 Brisbane Qld 4001 **For Information Only - Not Council Policy**

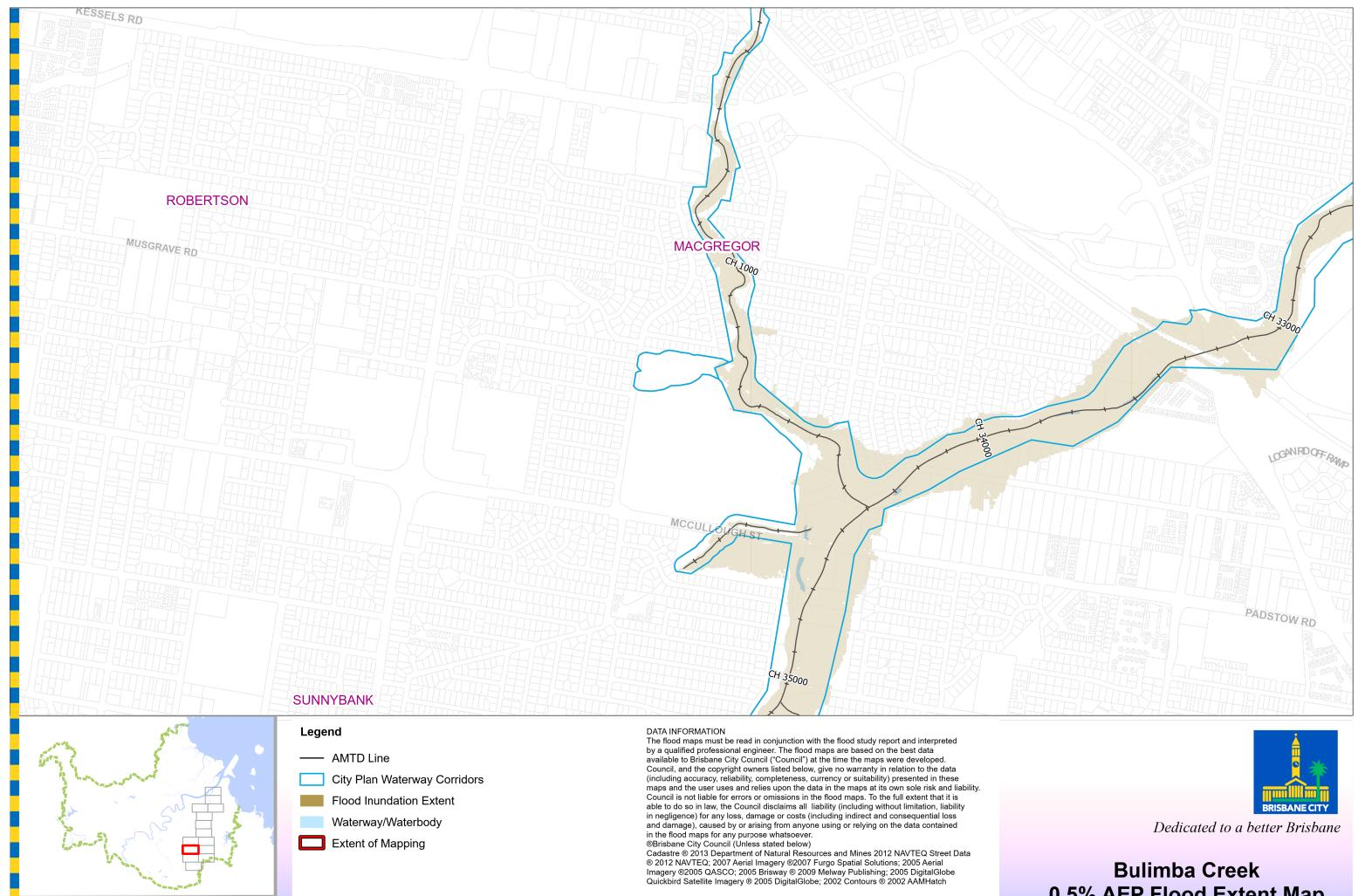


For more information visit www.brisbane.qld.gov.au or call (07) 3403 8888

City Projects Office

GPO Box 1434 Brisbane Qld 4001 For Information Only - Not Council Policy

0.5% AEP Flood Extent Map
Page 9 of 14

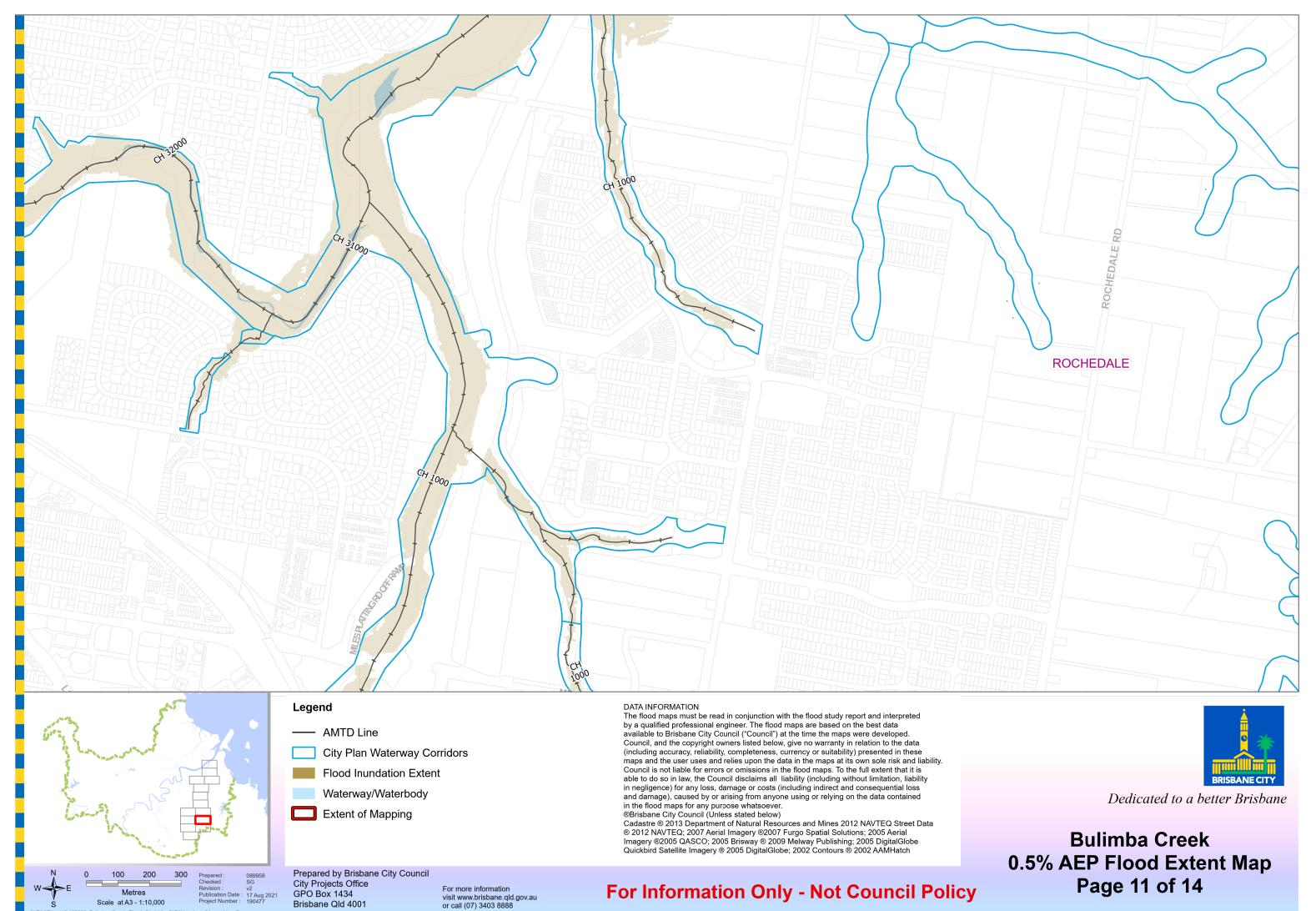


For more information visit www.brisbane.qld.gov.au

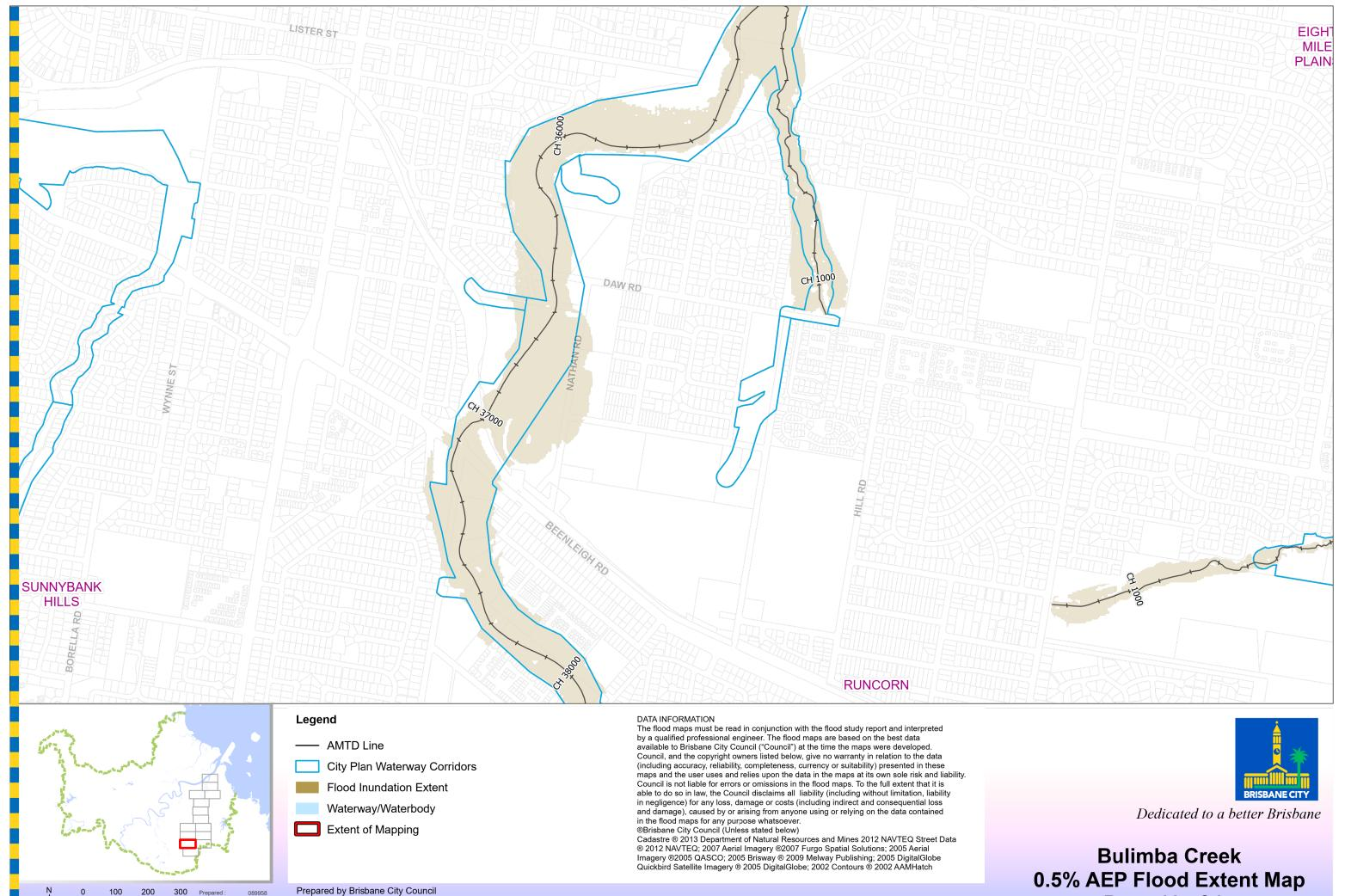
City Projects Office

GPO Box 1434 Brisbane Qld 4001 For Information Only - Not Council Policy

0.5% AEP Flood Extent Map
Page 10 of 14

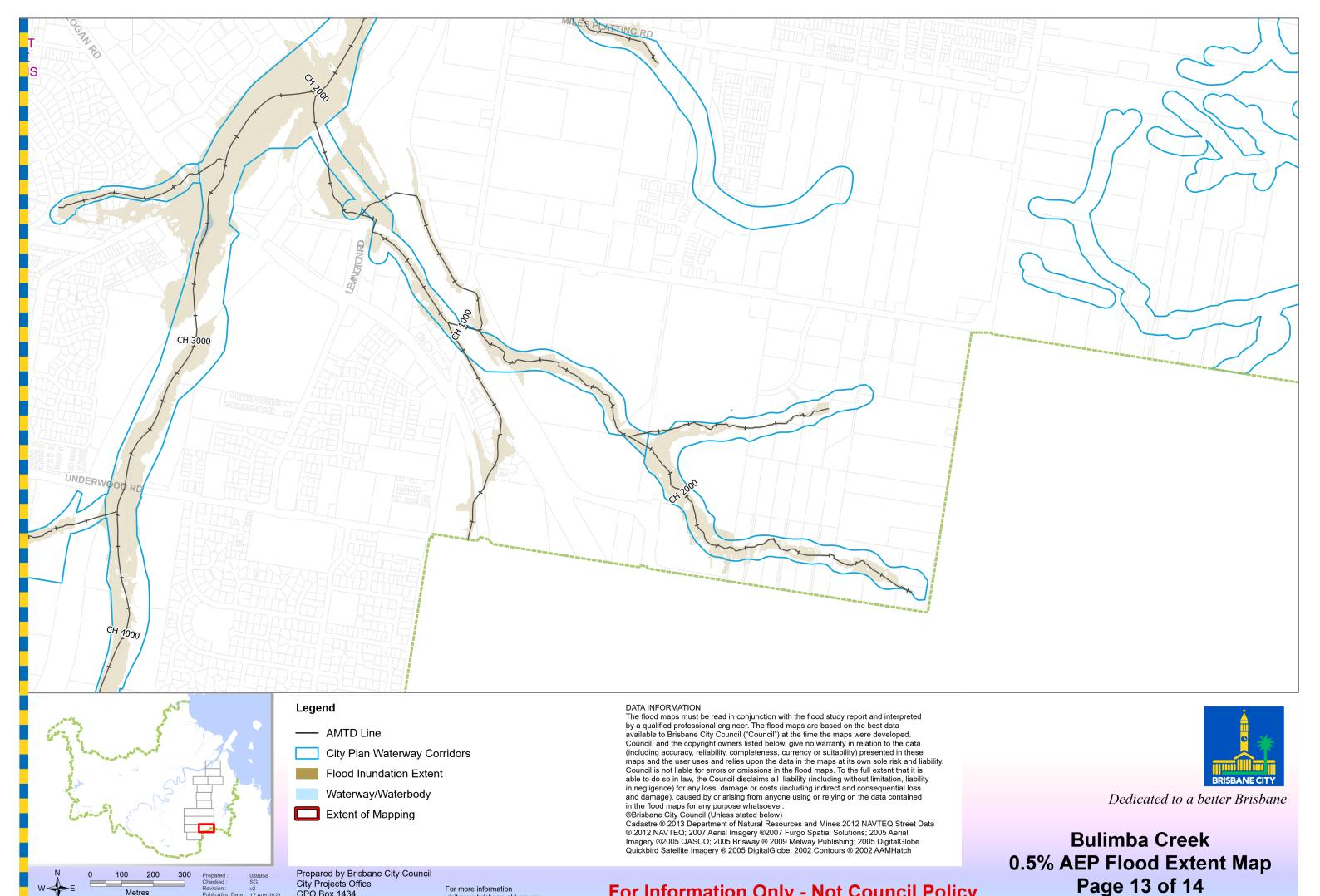


GPO Box 1434 Brisbane Qld 4001 **For Information Only - Not Council Policy**

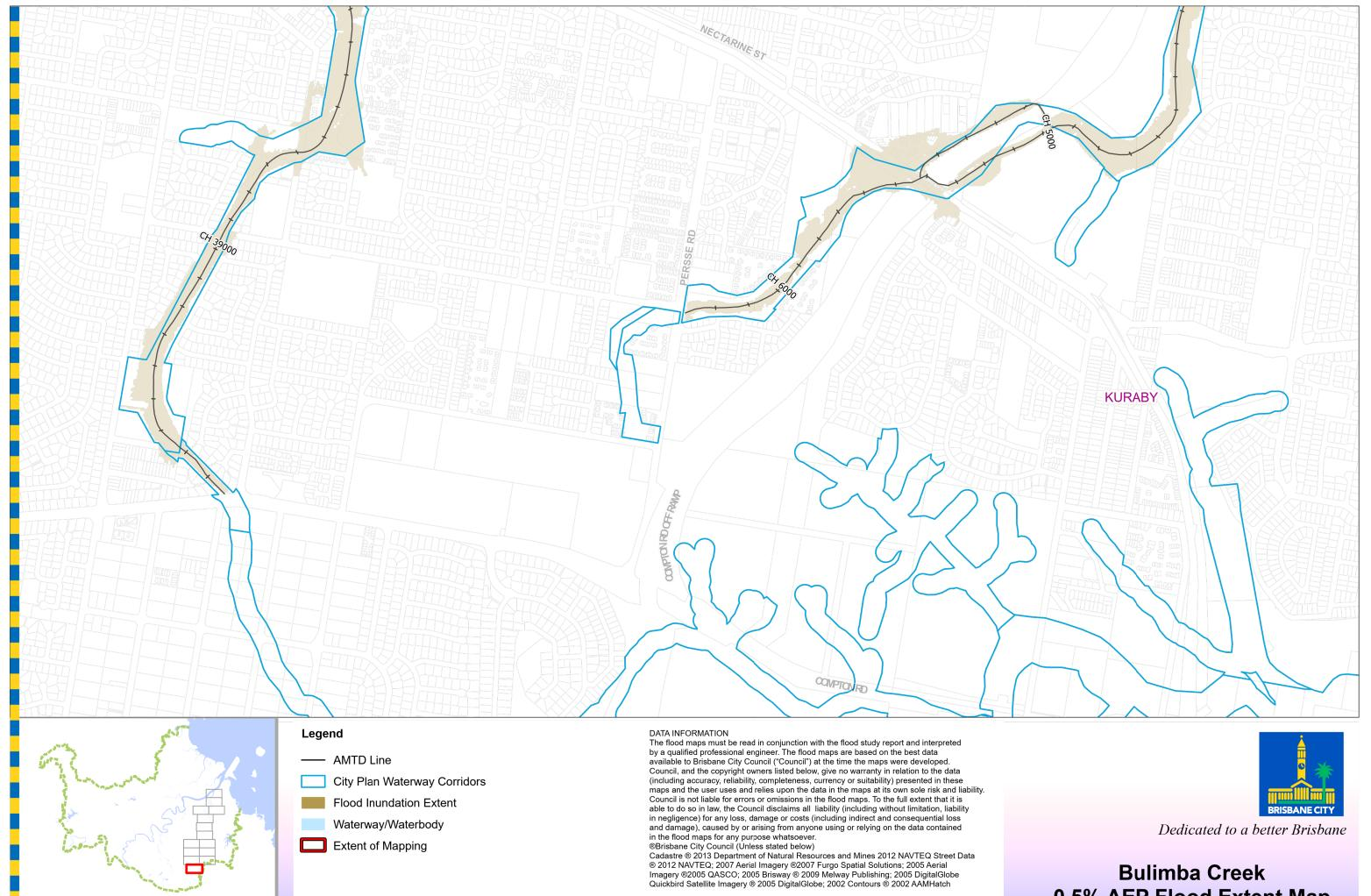


0.5% AEP Flood Extent Map Page 12 of 14

City Projects Office



GPO Box 1434 Brisbane Qld 4001 **For Information Only - Not Council Policy**



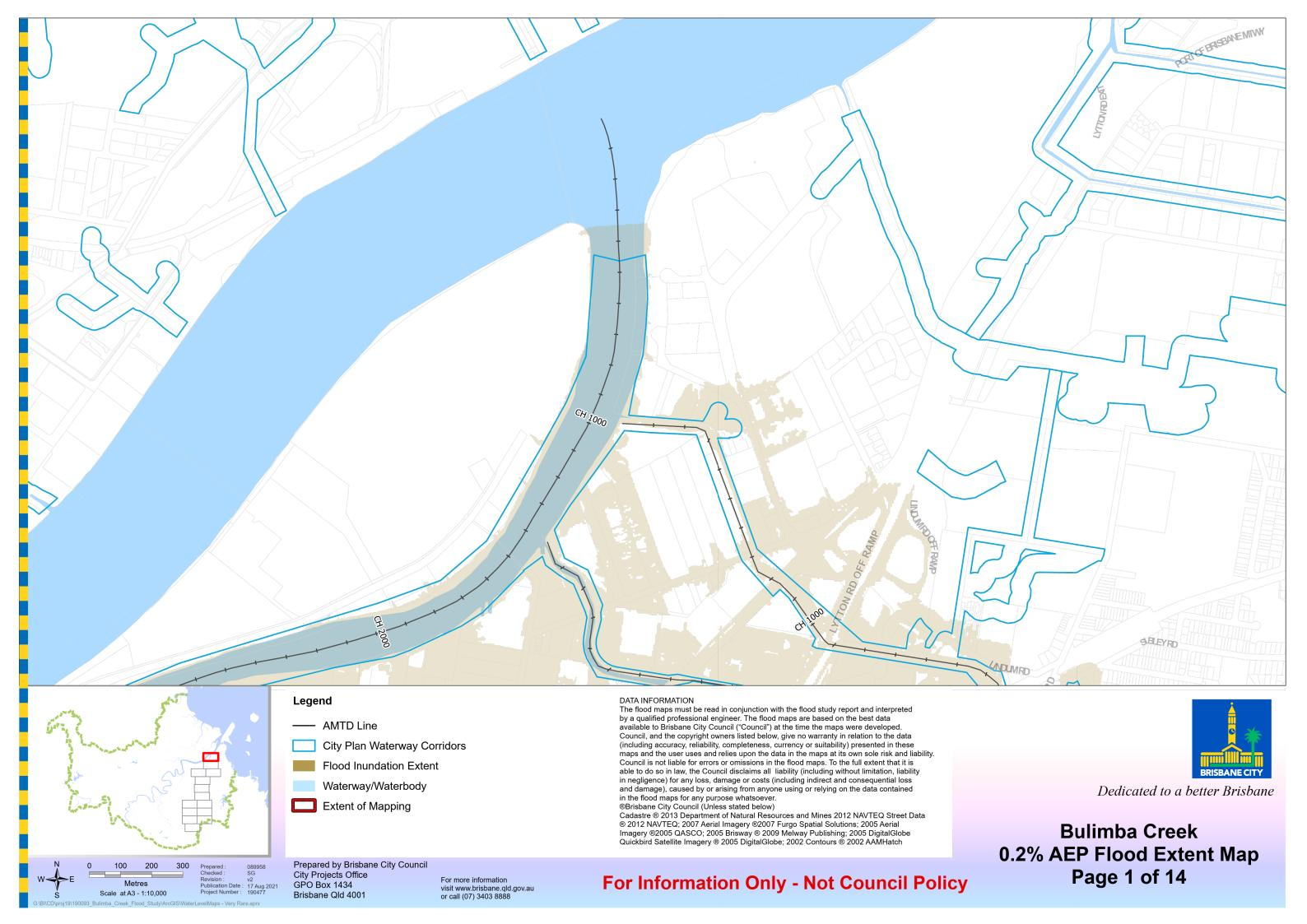
For more information visit www.brisbane.qld.gov.au or call (07) 3403 8888

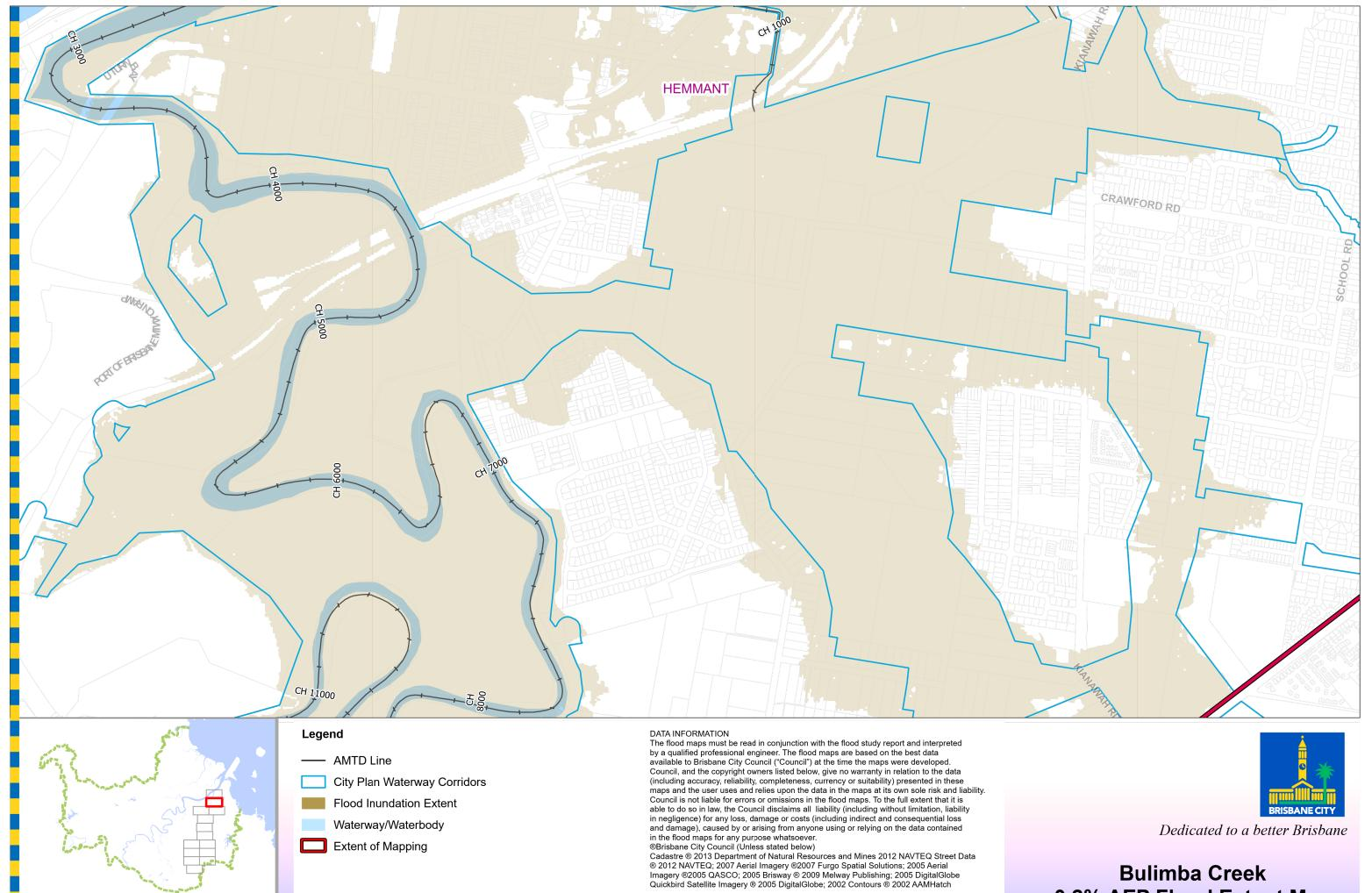
City Projects Office

GPO Box 1434 Brisbane Qld 4001 **For Information Only - Not Council Policy**

0.5% AEP Flood Extent Map

Page 14 of 14



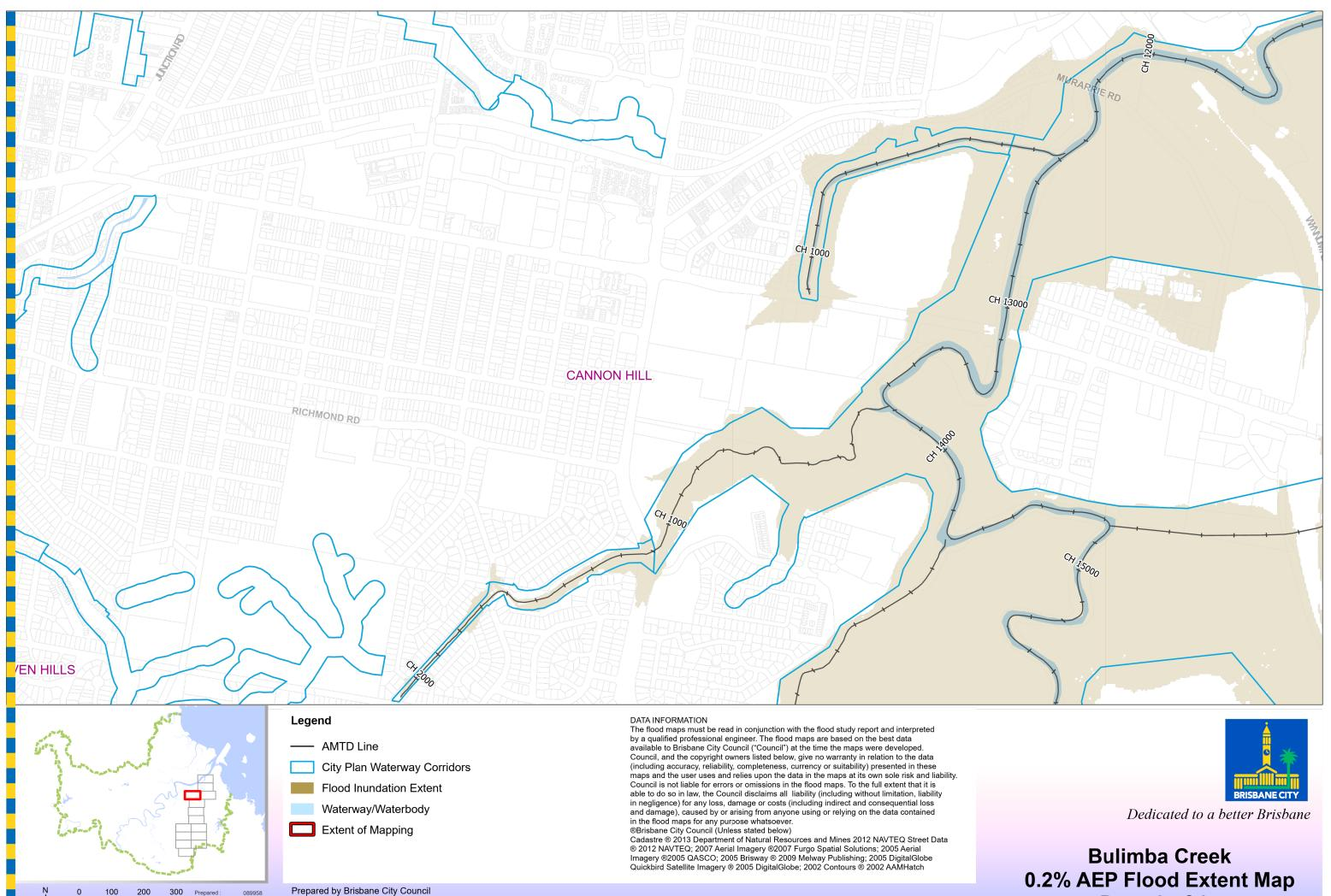


For more information visit www.brisbane.qld.gov.au or call (07) 3403 8888

City Projects Office

GPO Box 1434 Brisbane Qld 4001 **For Information Only - Not Council Policy**

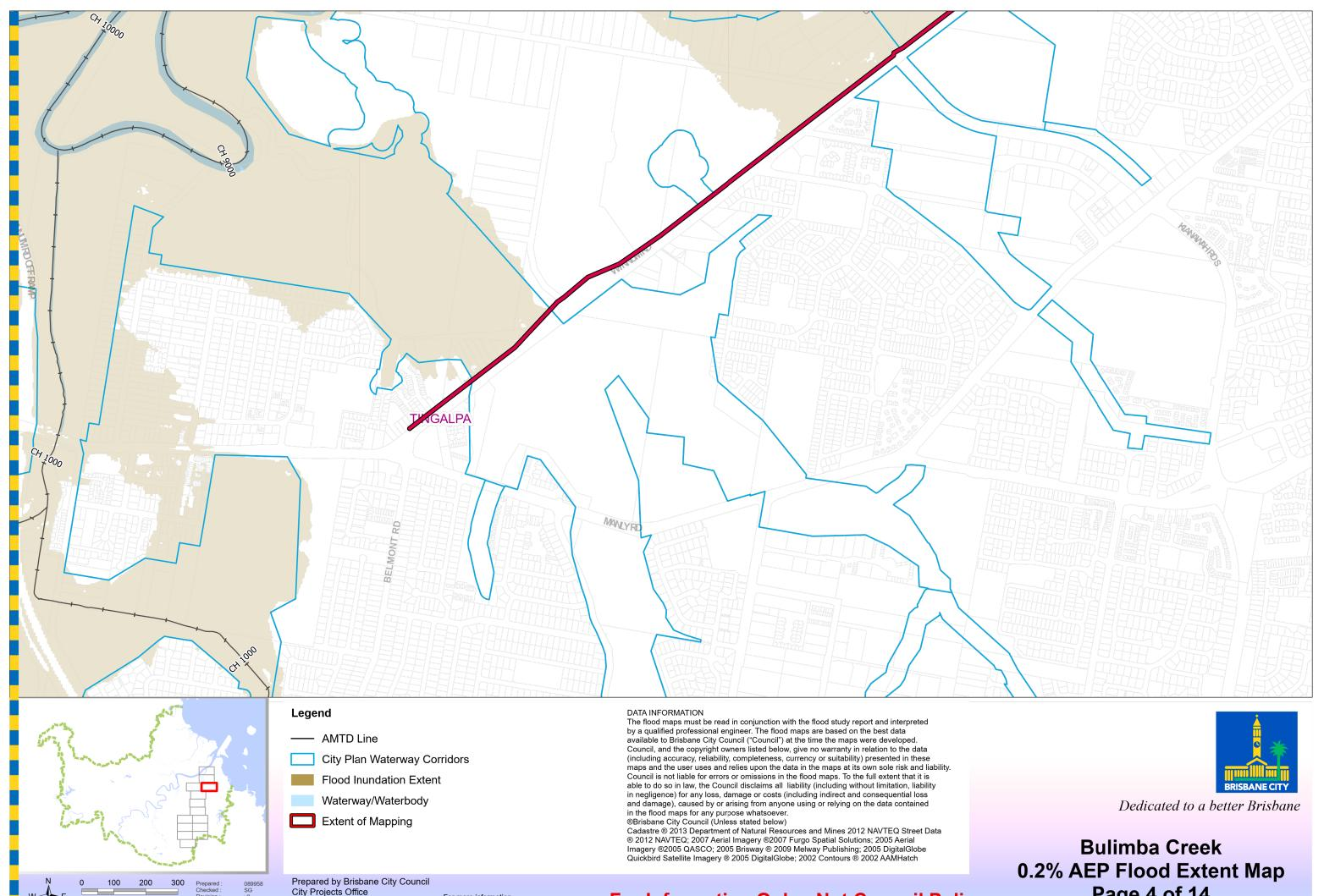
Bulimba Creek
0.2% AEP Flood Extent Map
Page 2 of 14



Page 3 of 14

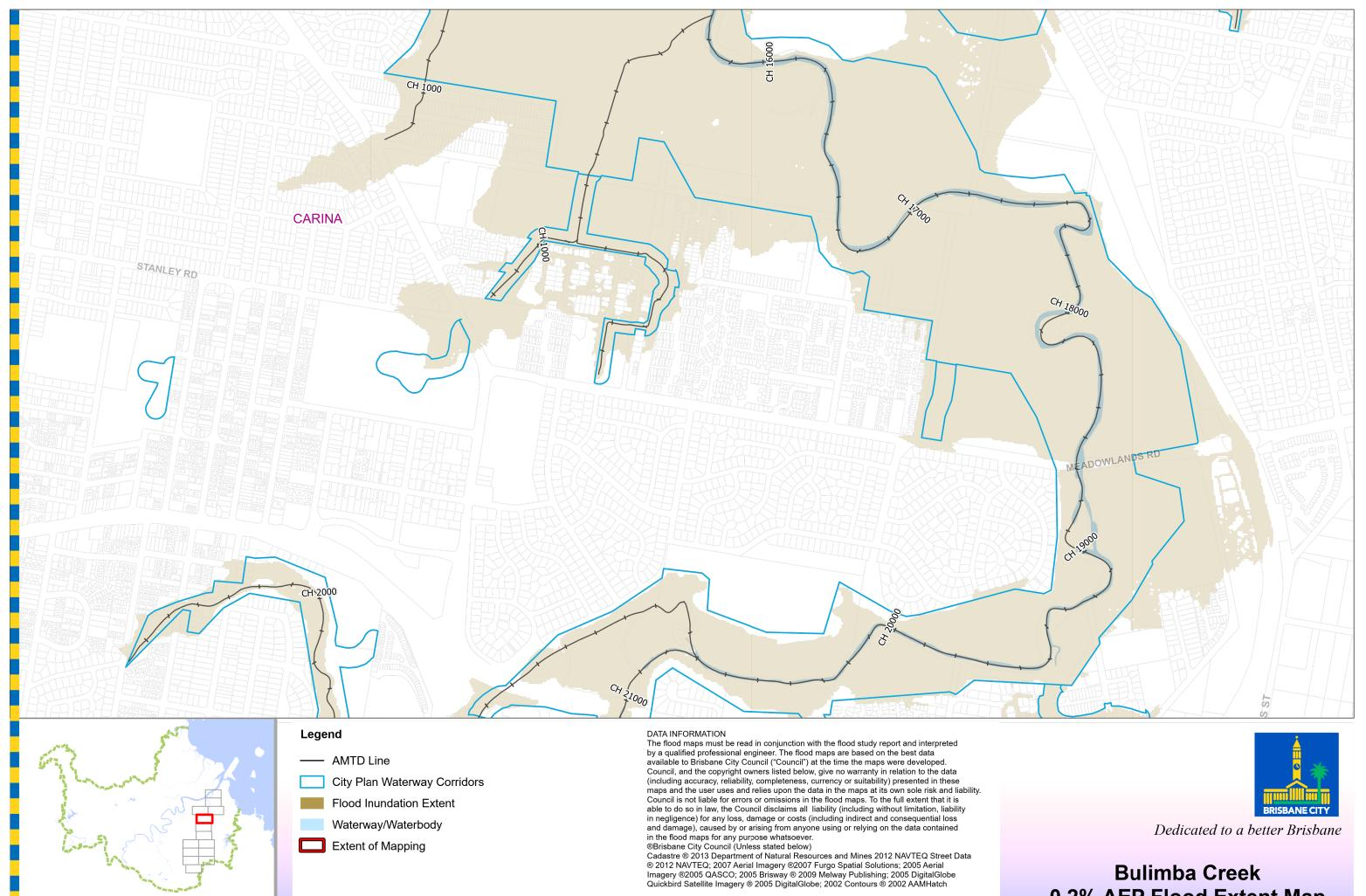
City Projects Office

GPO Box 1434 Brisbane Qld 4001 For more information visit www.brisbane.qld.gov.au or call (07) 3403 8888



GPO Box 1434 Brisbane Qld 4001 **For Information Only - Not Council Policy**

Page 4 of 14

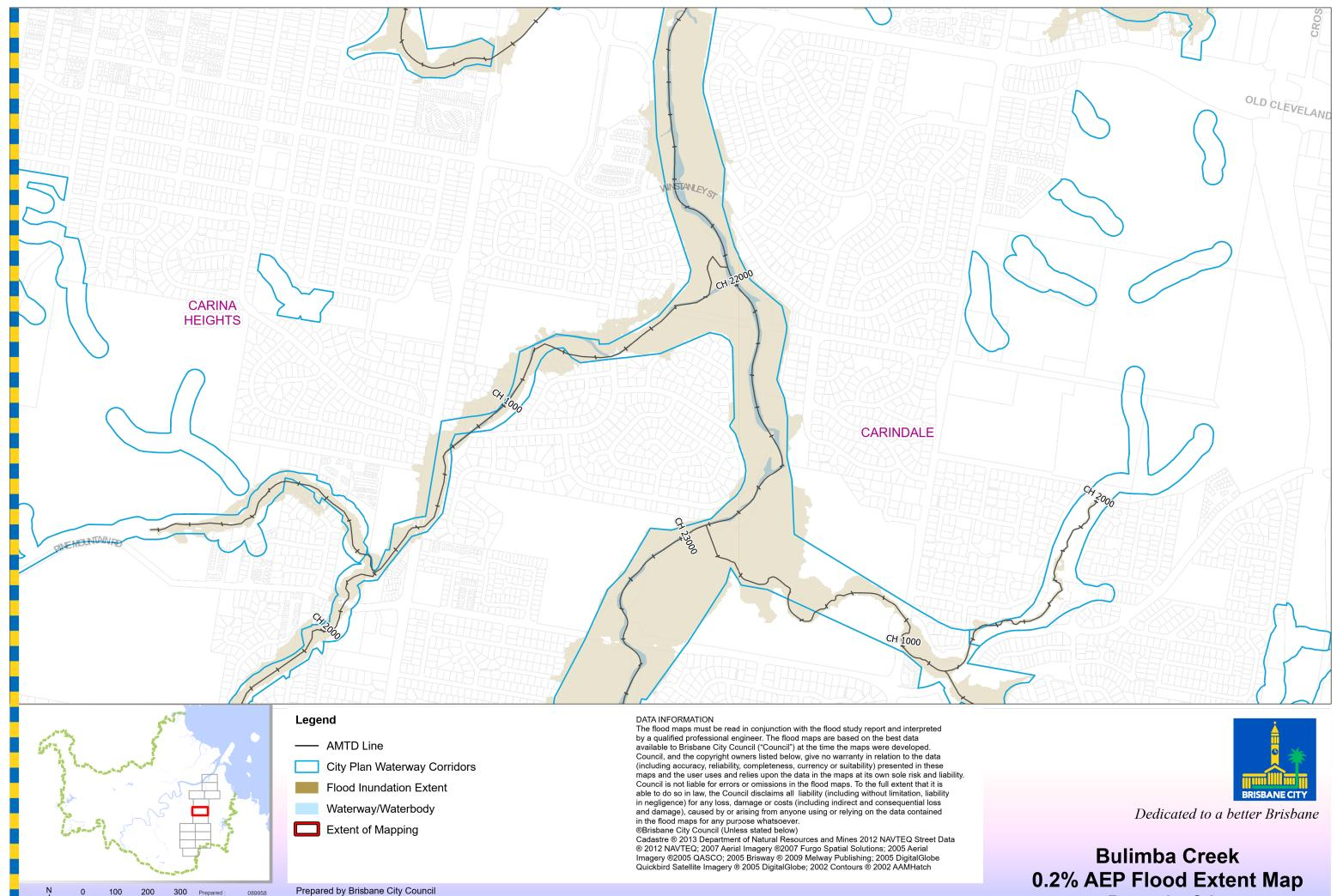


For more information visit www.brisbane.qld.gov.au or call (07) 3403 8888

City Projects Office

GPO Box 1434 Brisbane Qld 4001 **For Information Only - Not Council Policy**

Bulimba Creek
0.2% AEP Flood Extent Map
Page 5 of 14

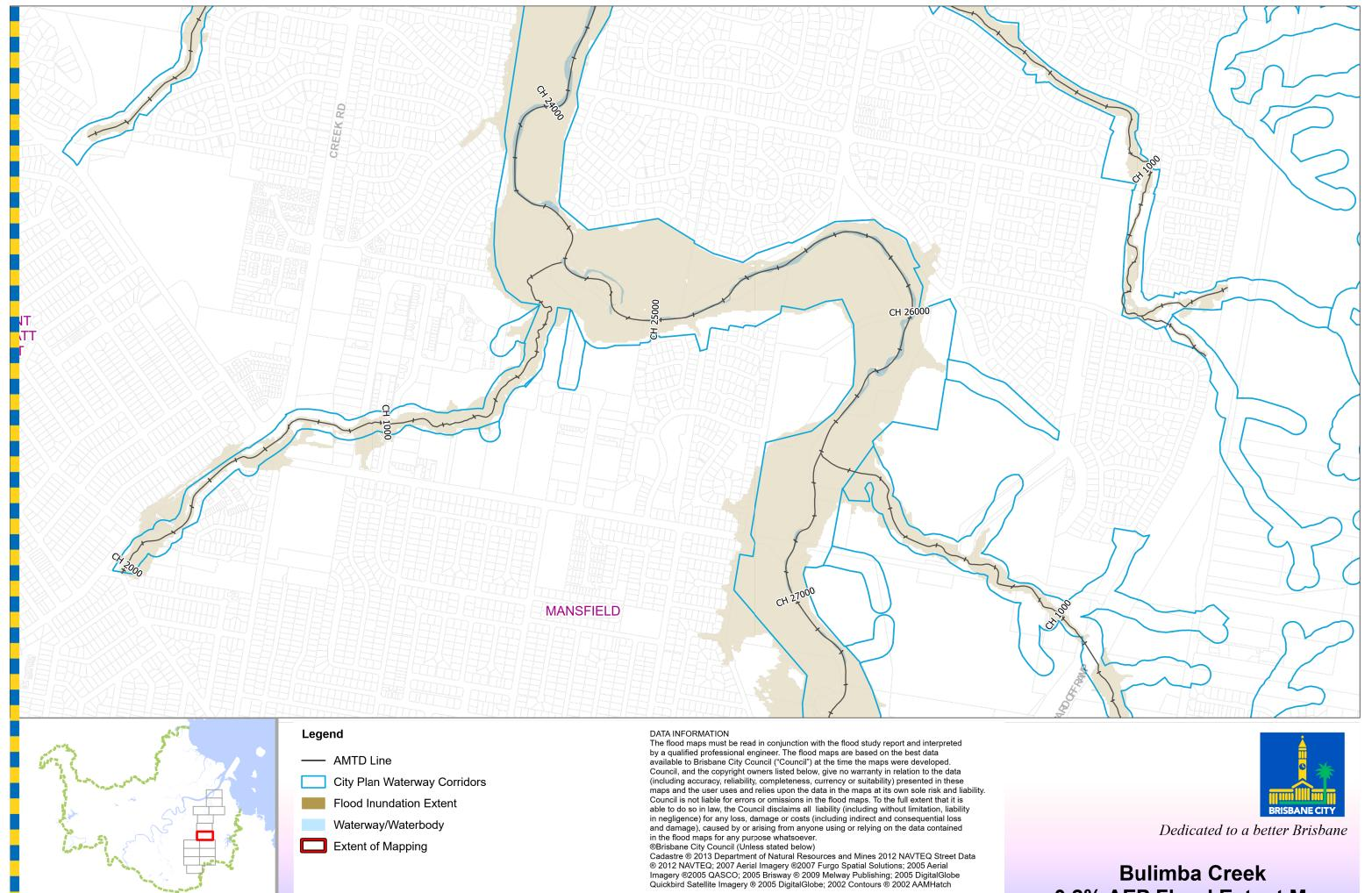


City Projects Office

GPO Box 1434 Brisbane Qld 4001 For more information visit www.brisbane.qld.gov.au or call (07) 3403 8888

For Information Only - Not Council Policy

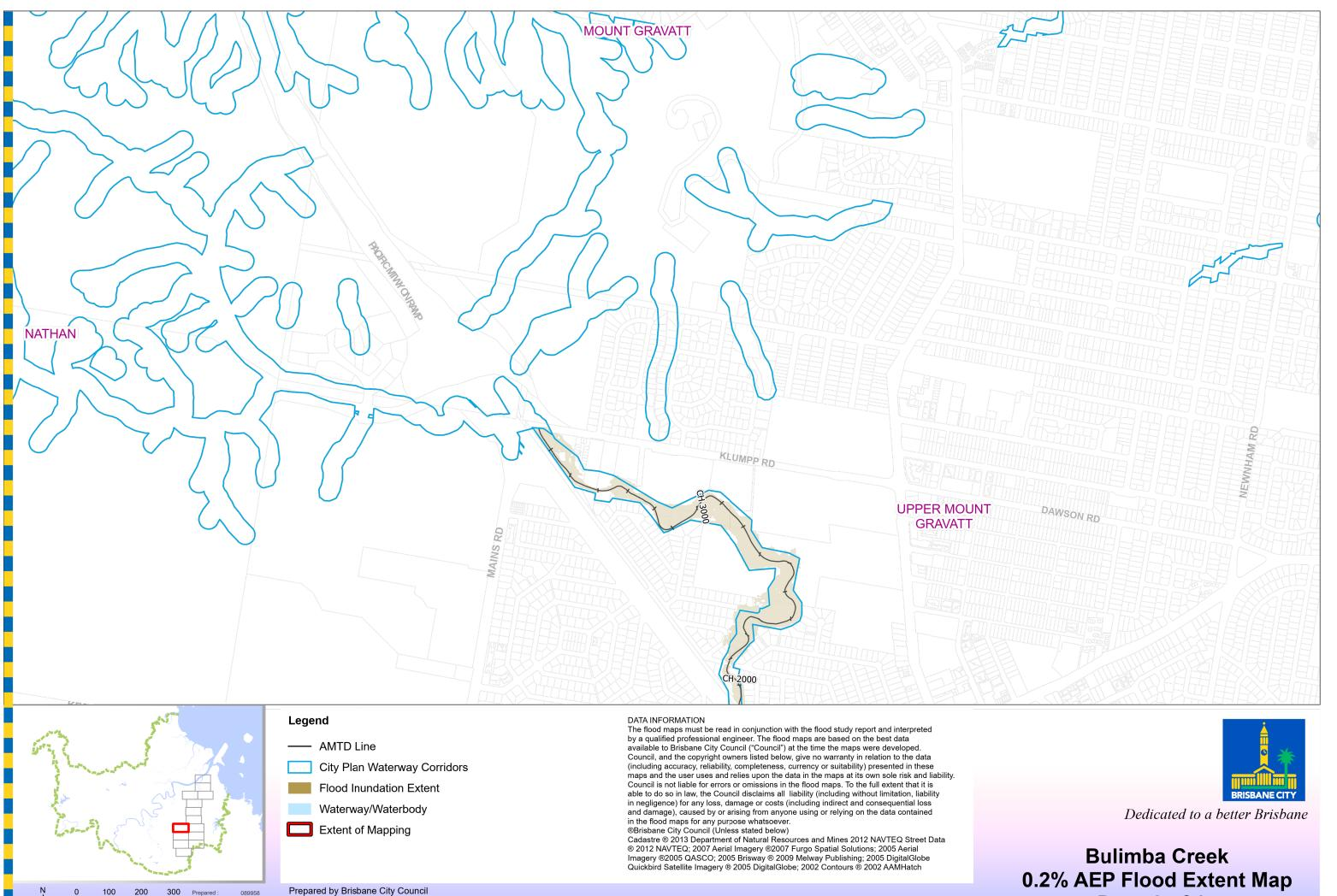
0.2% AEP Flood Extent Map Page 6 of 14



0.2% AEP Flood Extent Map **Page 7 of 14**

City Projects Office GPO Box 1434 Brisbane Qld 4001

For more information visit www.brisbane.qld.gov.au or call (07) 3403 8888



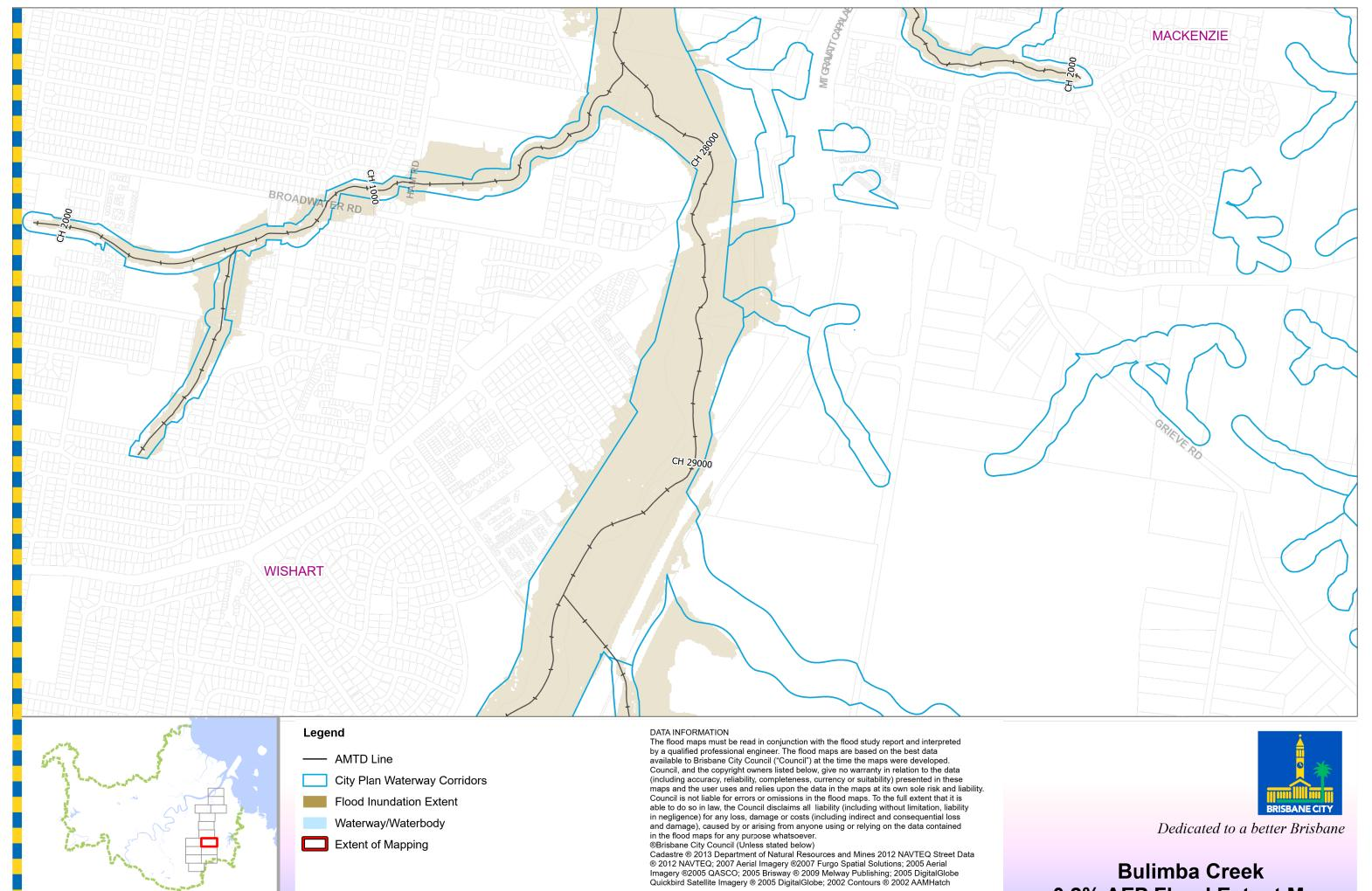
City Projects Office

GPO Box 1434 Brisbane Qld 4001 For more information visit www.brisbane.qld.gov.au or call (07) 3403 8888

For Information Only - Not Council Policy

0.2% AEP Flood Extent Map

Page 8 of 14

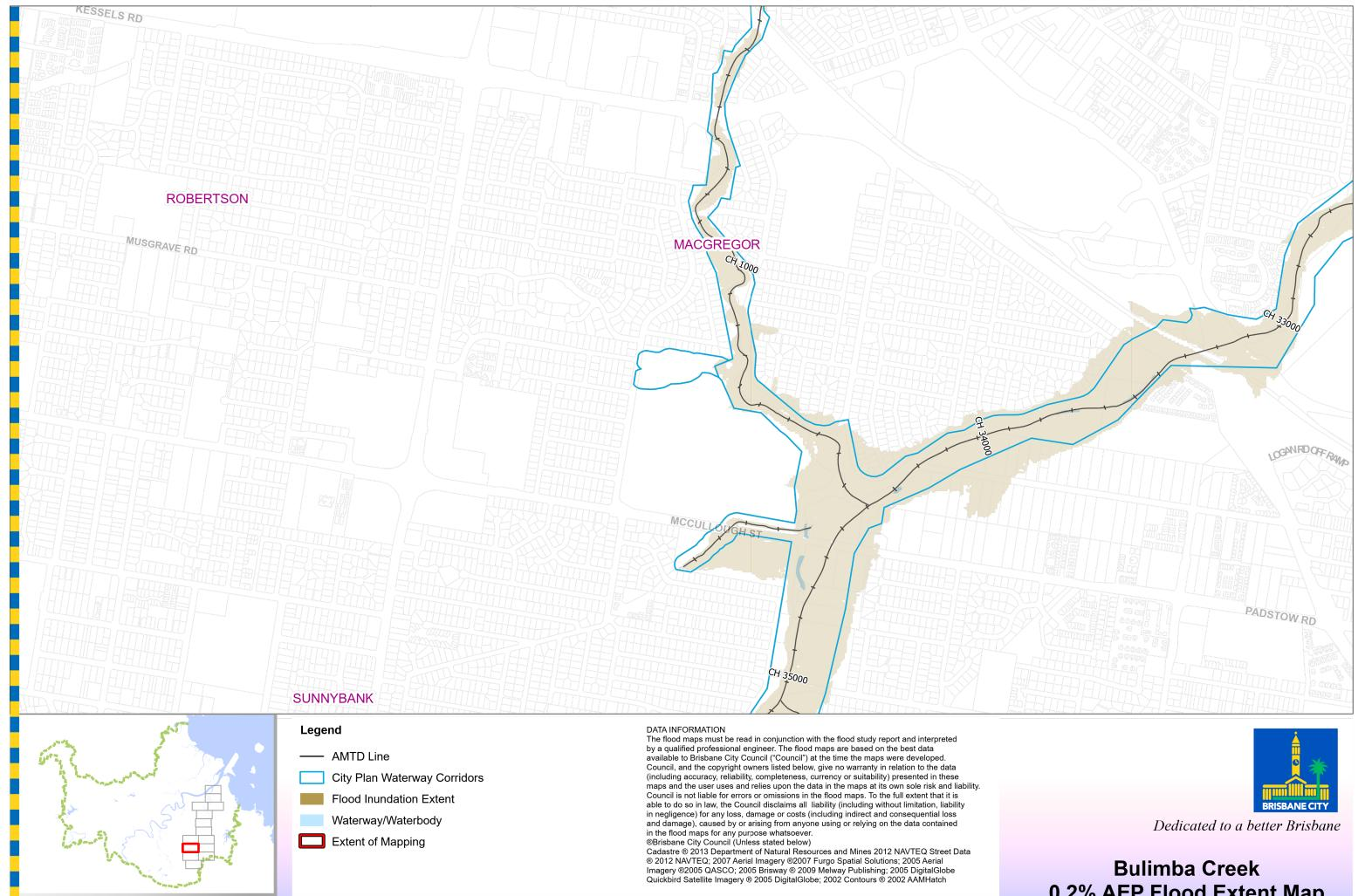


0.2% AEP Flood Extent Map
Page 9 of 14

For more information visit www.brisbane.qld.gov.au or call (07) 3403 8888

Prepared by Brisbane City Council

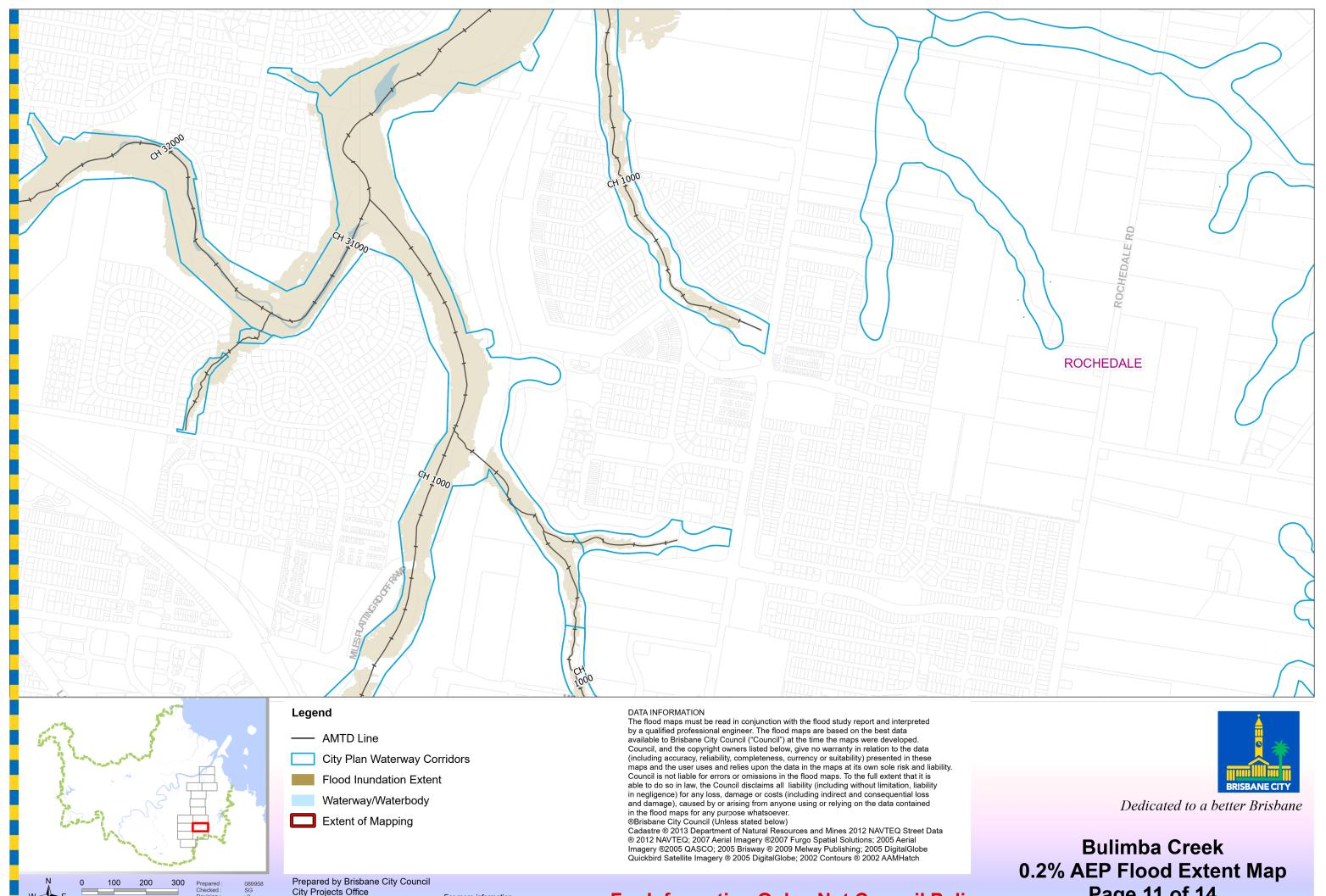
City Projects Office



0.2% AEP Flood Extent Map Page 10 of 14

Prepared by Brisbane City Council

City Projects Office



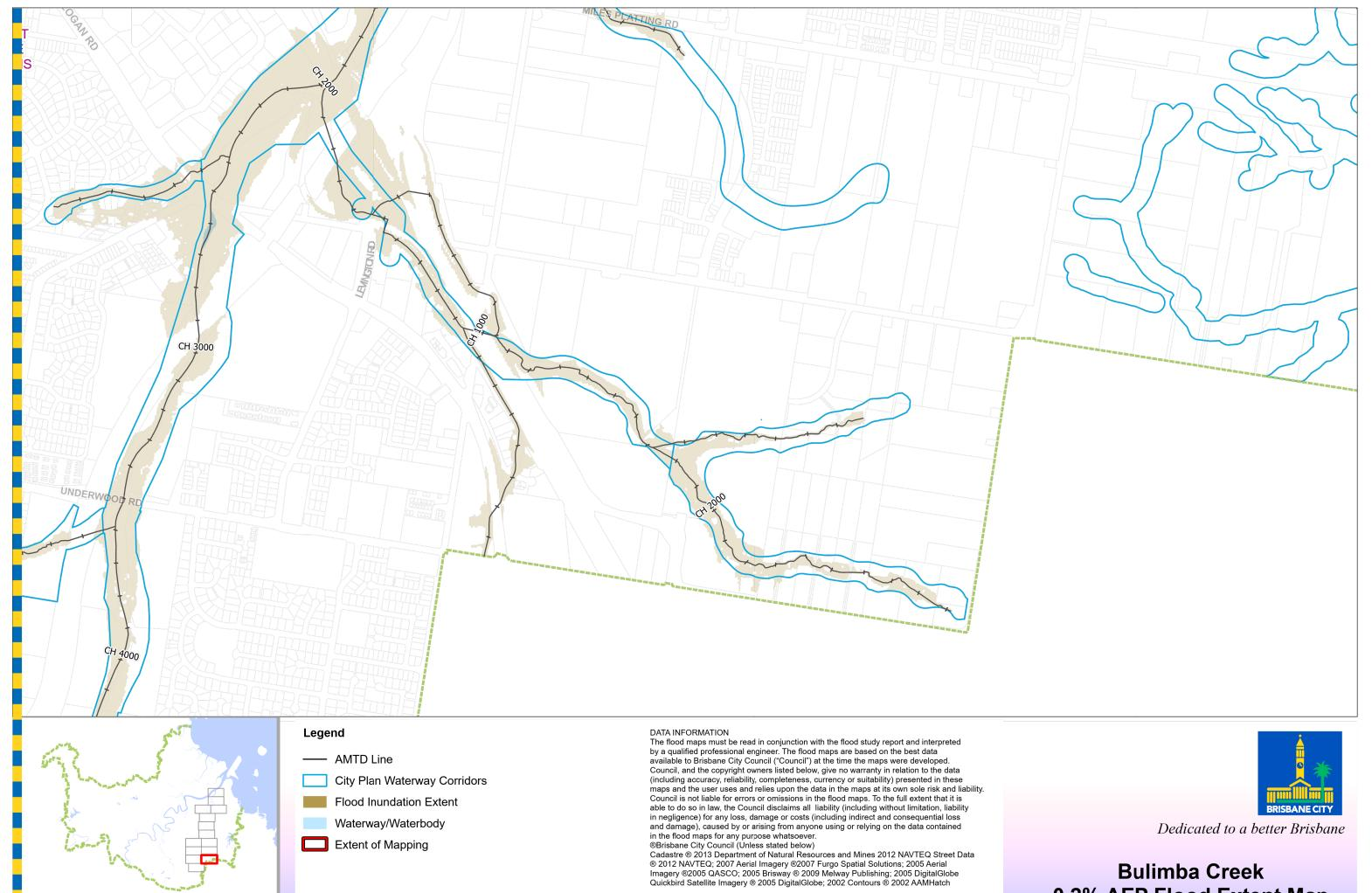
Page 11 of 14



0.2% AEP Flood Extent Map Page 12 of 14

Prepared by Brisbane City Council

City Projects Office



Prepared by Brisbane City Council

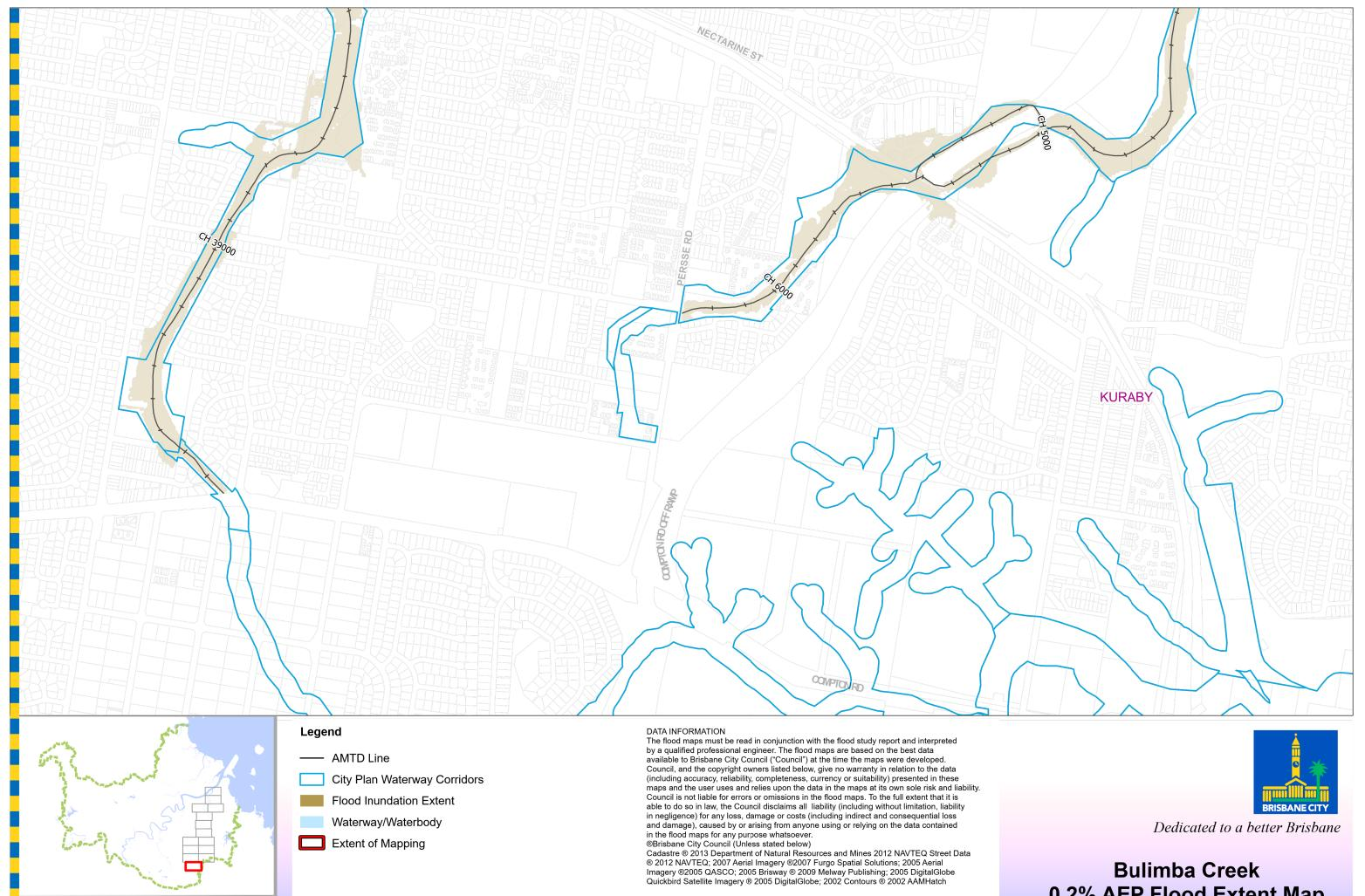
For more information visit www.brisbane.qld.gov.au or call (07) 3403 8888

City Projects Office

GPO Box 1434 Brisbane Qld 4001 **For Information Only - Not Council Policy**

0.2% AEP Flood Extent Map

Page 13 of 14



0.2% AEP Flood Extent Map
Page 14 of 14

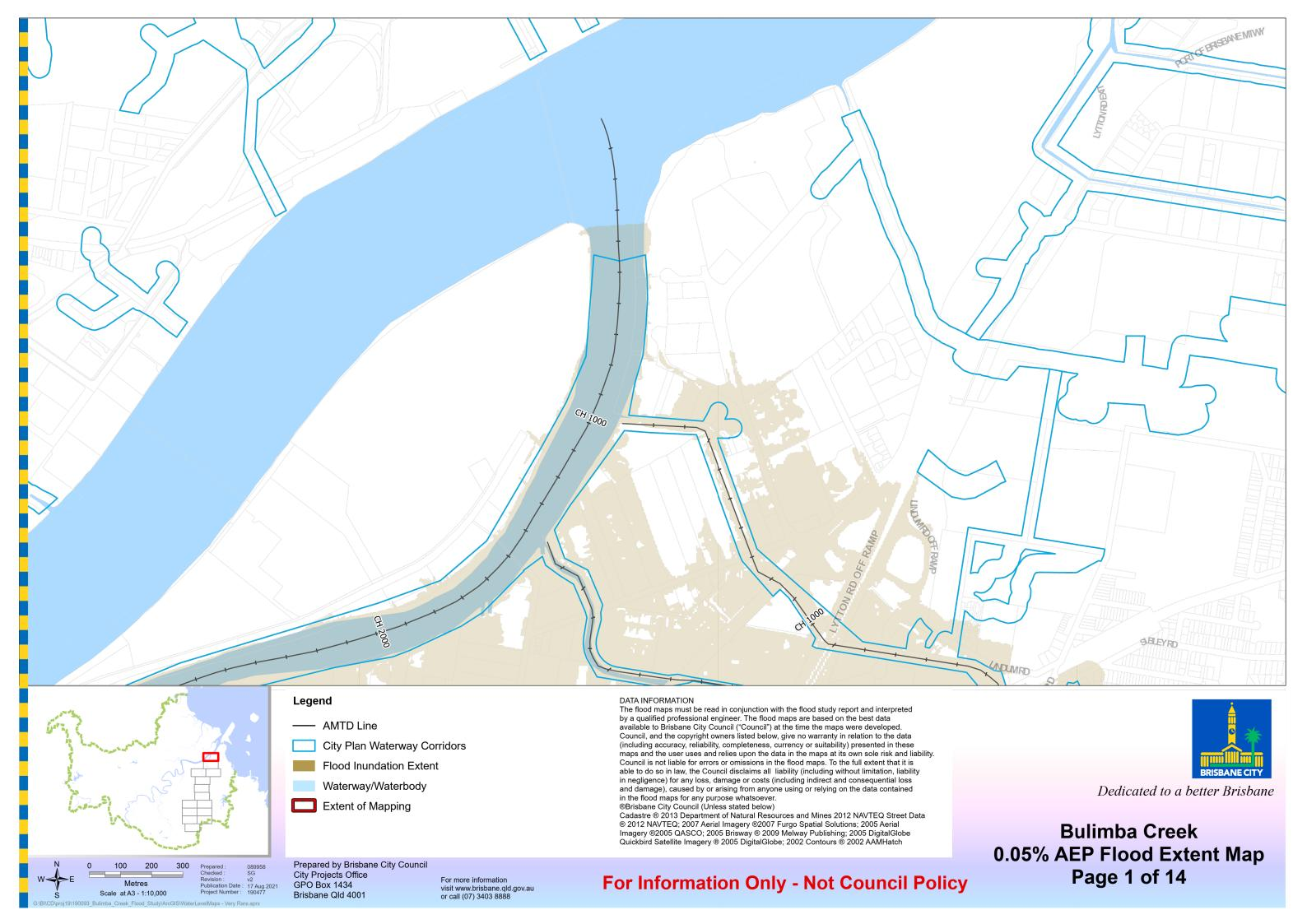
GPO Box 1434

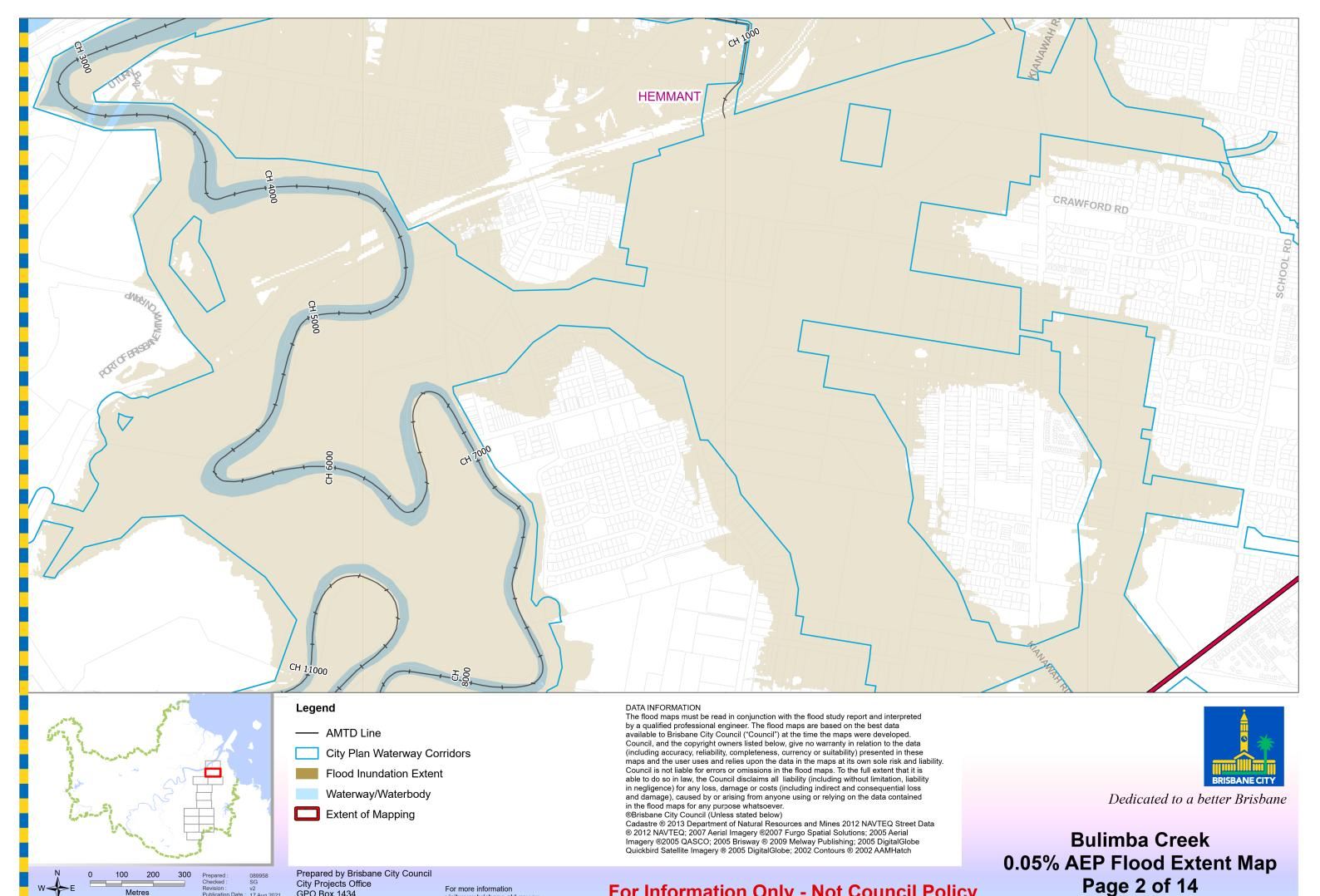
Brisbane Qld 4001

For more information visit www.brisbane.qld.gov.au or call (07) 3403 8888

Prepared by Brisbane City Council

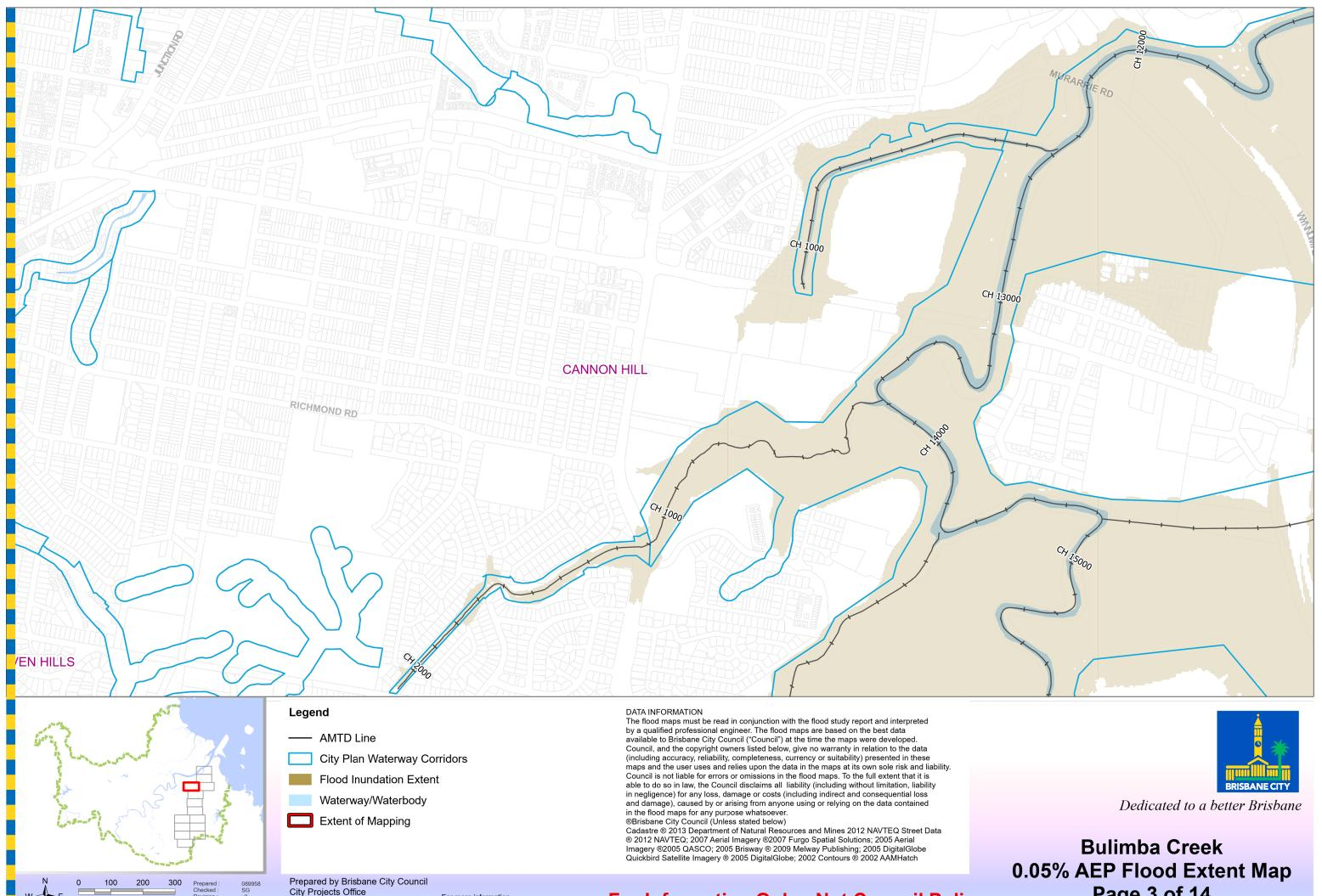
City Projects Office



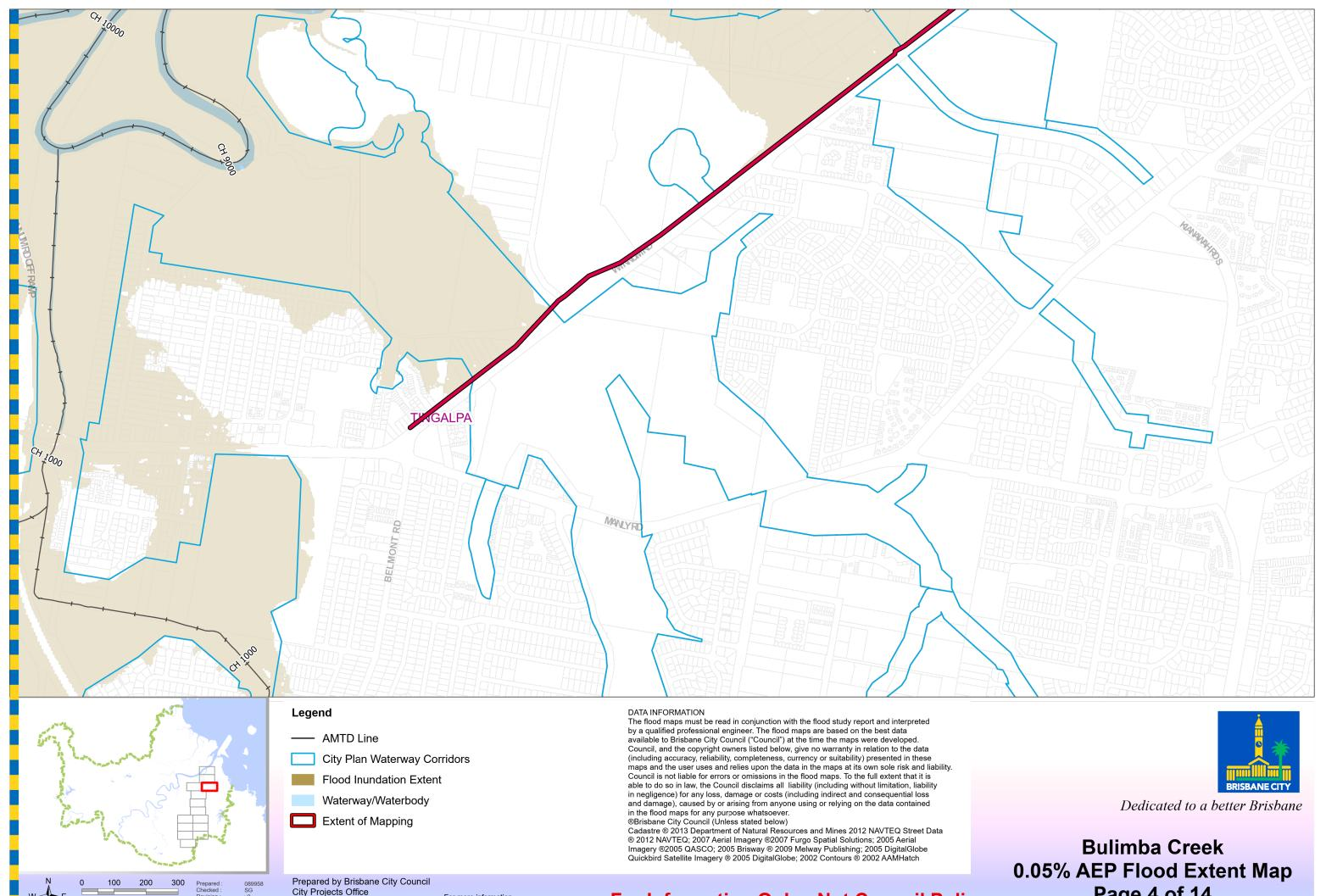


For more information visit www.brisbane.qld.gov.au or call (07) 3403 8888

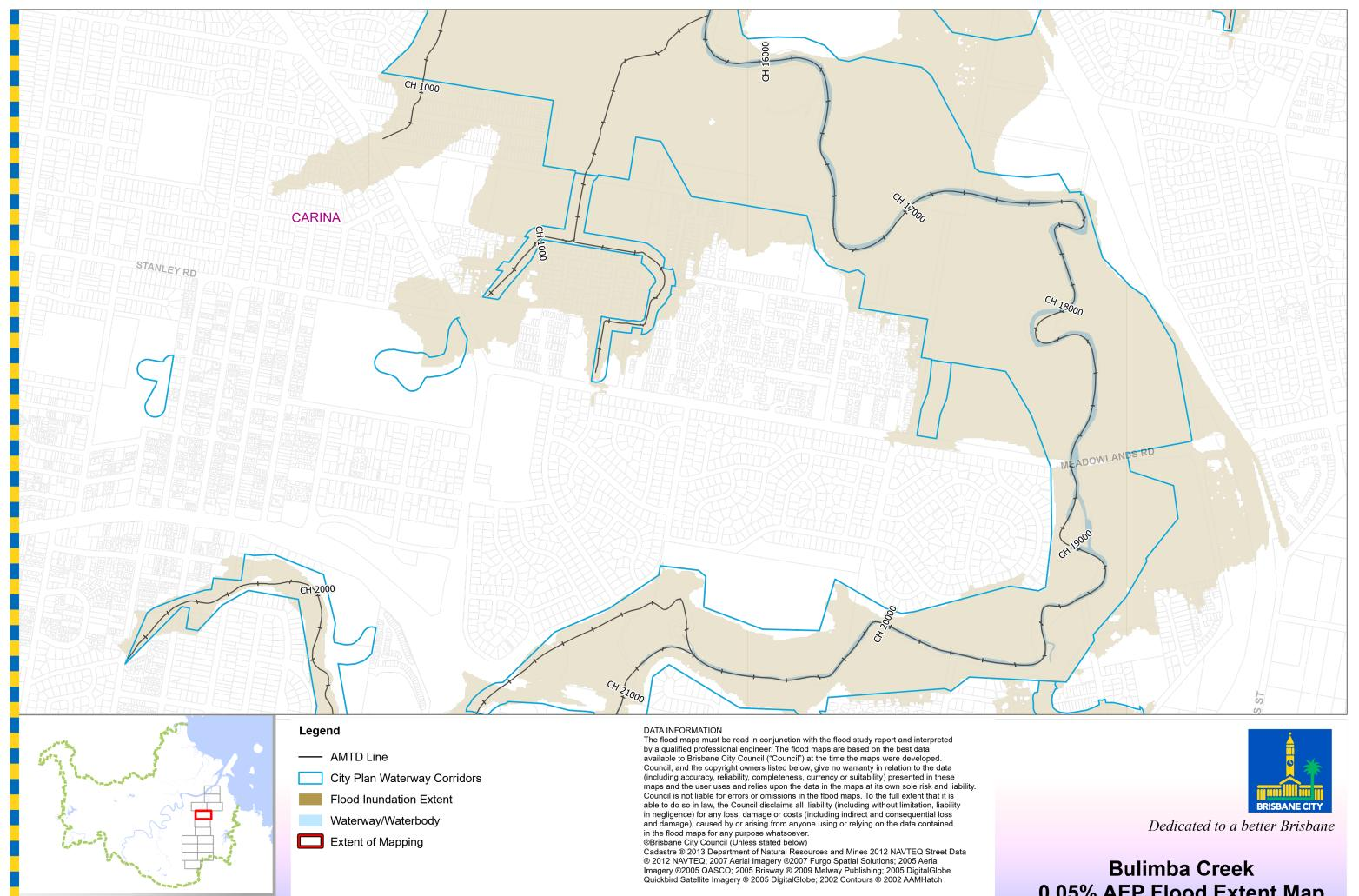
GPO Box 1434 Brisbane Qld 4001 **For Information Only - Not Council Policy**



Page 3 of 14



Page 4 of 14

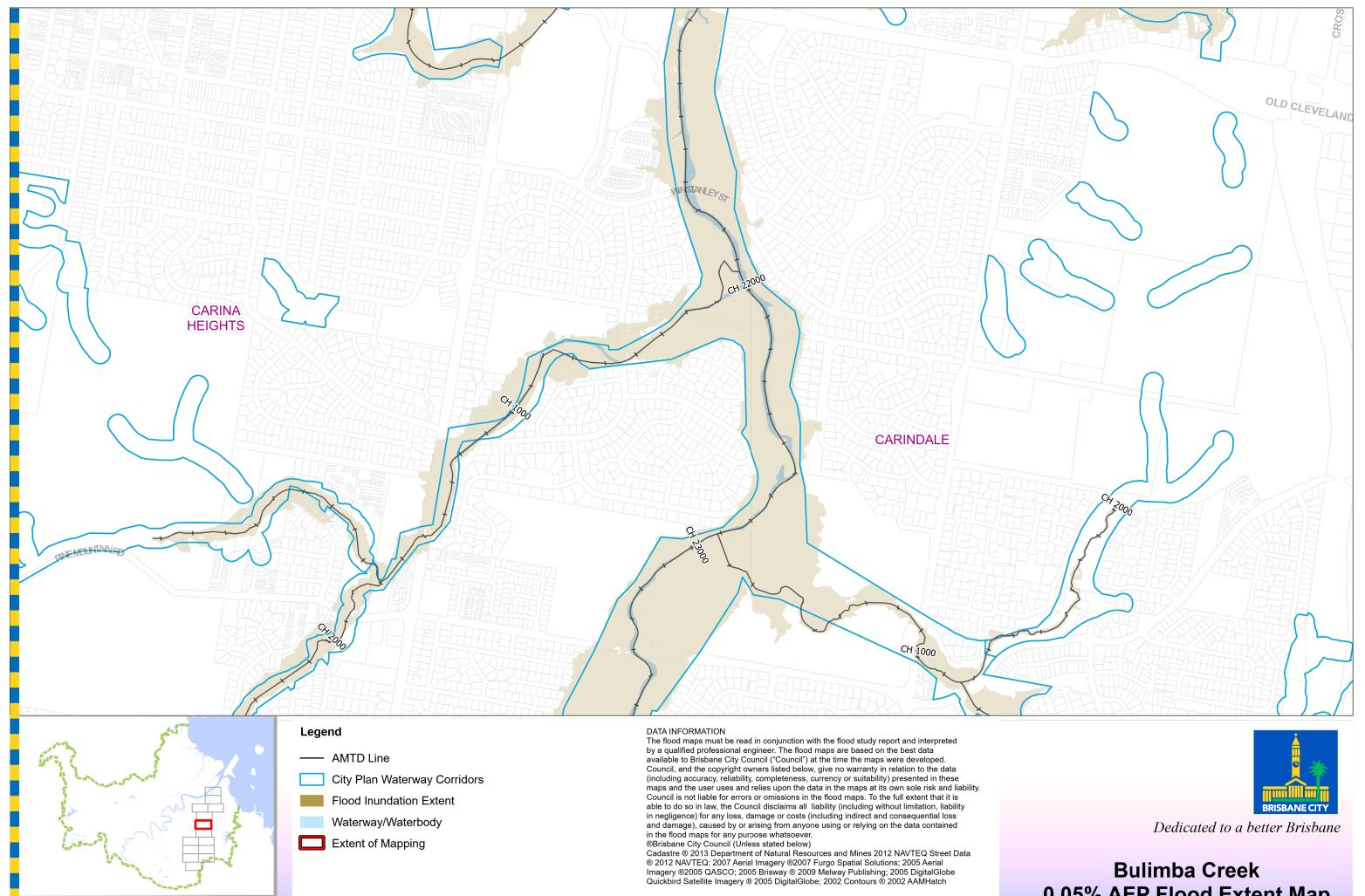


0.05% AEP Flood Extent Map **Page 5 of 14**

For more information visit www.brisbane.qld.gov.au or call (07) 3403 8888

Prepared by Brisbane City Council

City Projects Office

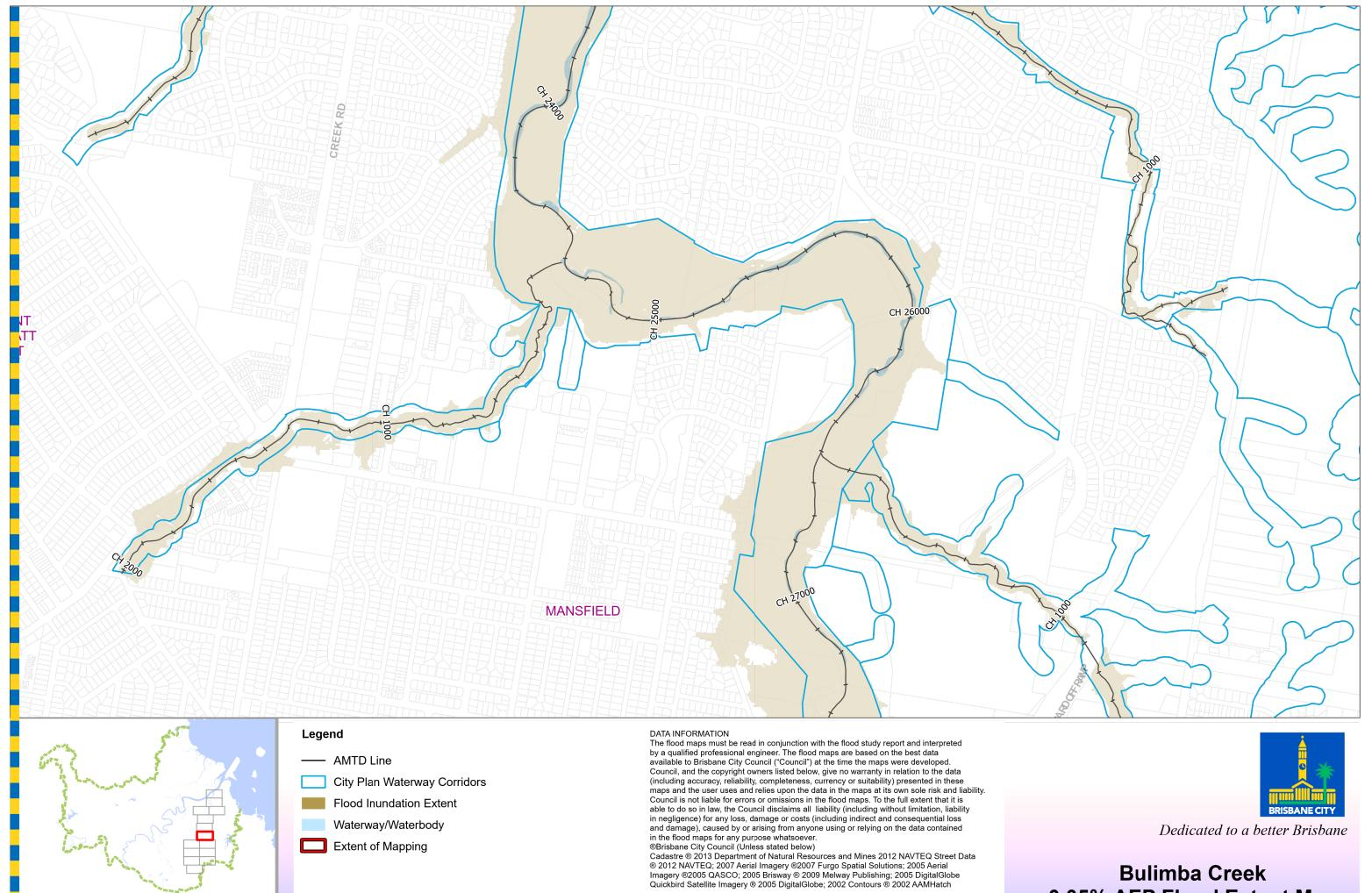


Bulimba Creek
0.05% AEP Flood Extent Map
Page 6 of 14

For more information visit www.brisbane.qld.gov.au or call (07) 3403 8888

Prepared by Brisbane City Council

City Projects Office

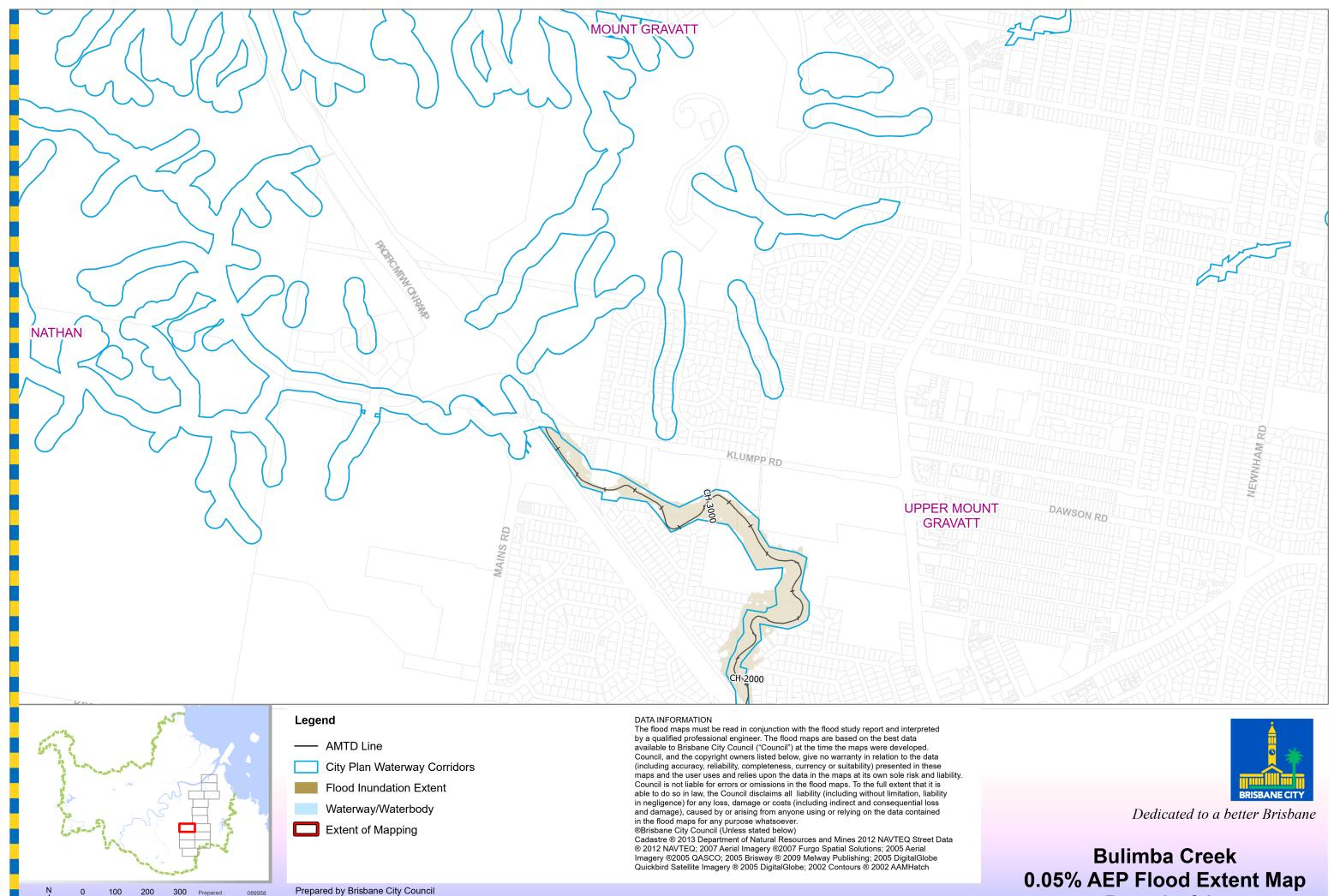


0.05% AEP Flood Extent Map **Page 7 of 14**

Prepared by Brisbane City Council

For more information visit www.brisbane.qld.gov.au or call (07) 3403 8888

City Projects Office

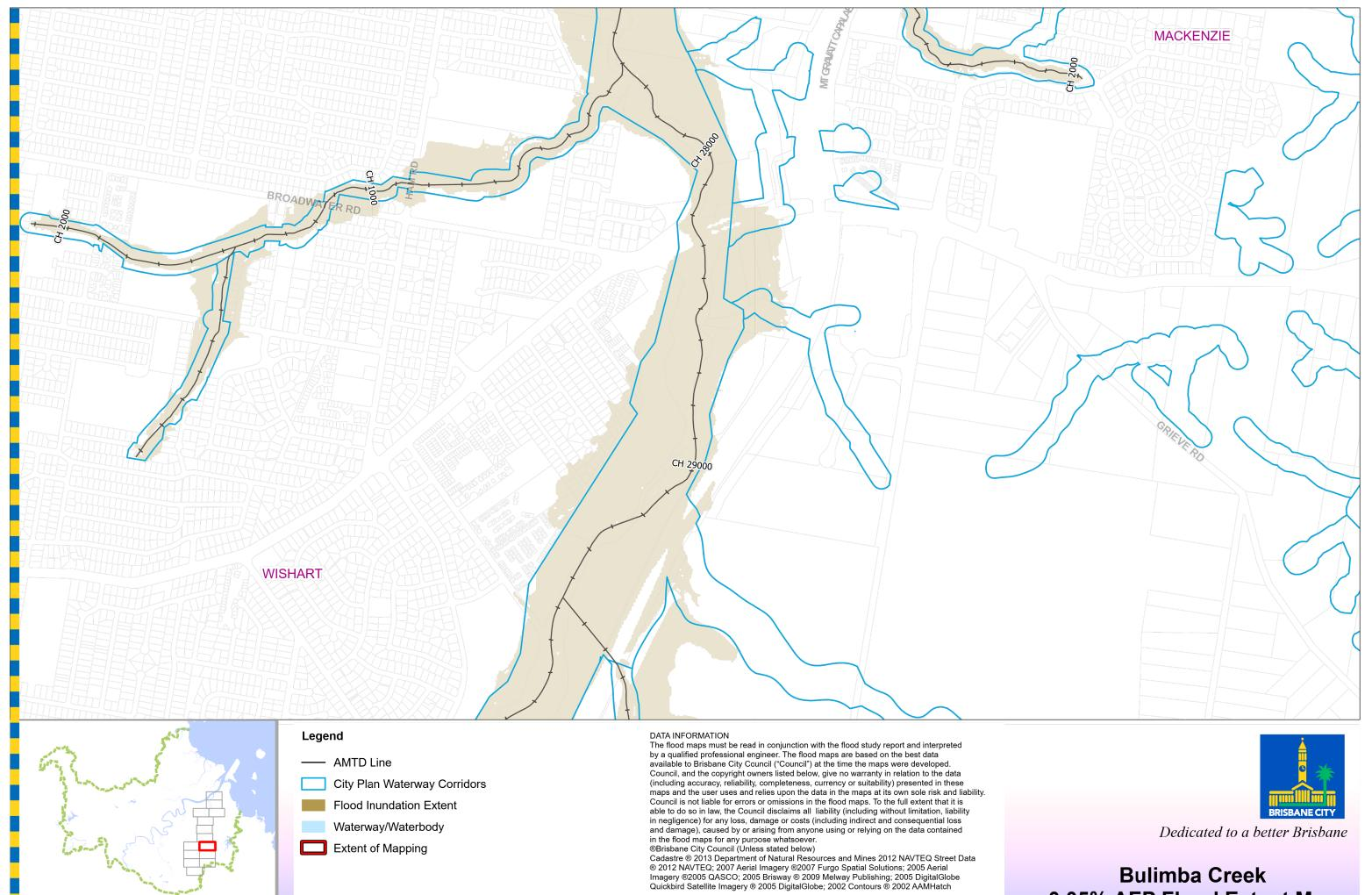


City Projects Office

GPO Box 1434 Brisbane Qld 4001 For more information visit www.brisbane.qld.gov.au or call (07) 3403 8888

For Information Only - Not Council Policy

0.05% AEP Flood Extent Map **Page 8 of 14**



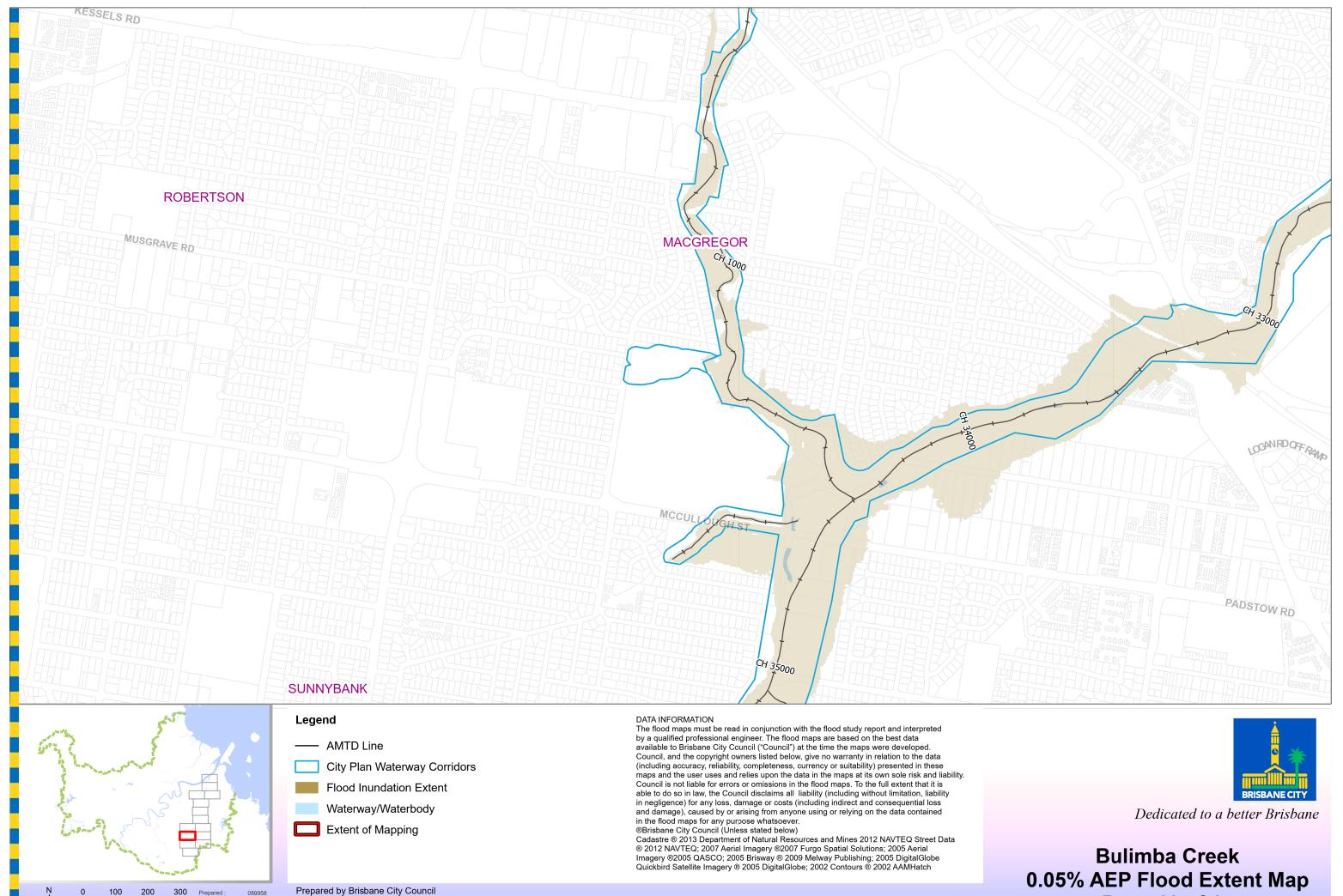
0.05% AEP Flood Extent Map
Page 9 of 14

- 1

For more information visit www.brisbane.qld.gov.au or call (07) 3403 8888

Prepared by Brisbane City Council

City Projects Office



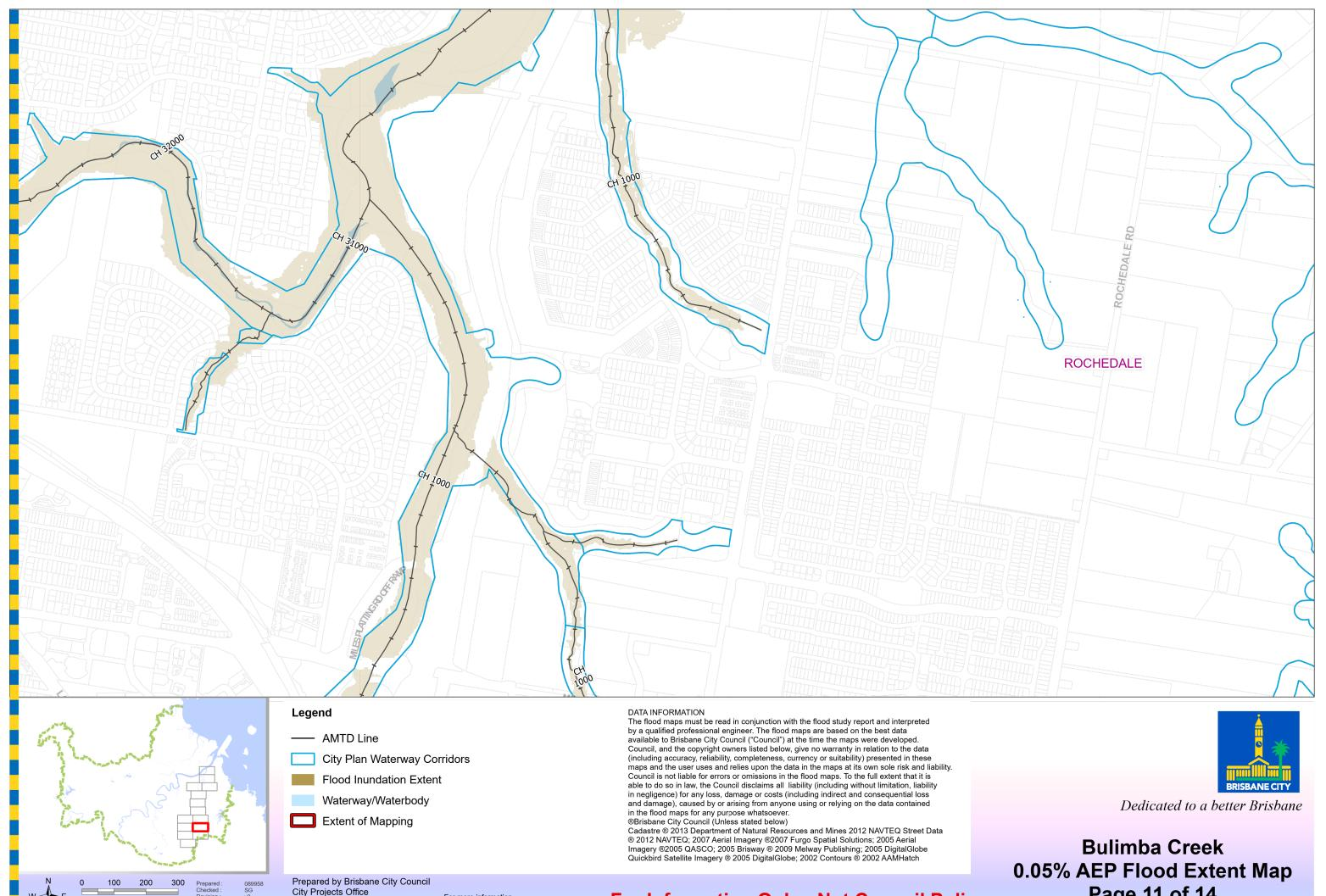
City Projects Office

GPO Box 1434 Brisbane Qld 4001 For more information visit www.brisbane.qld.gov.au

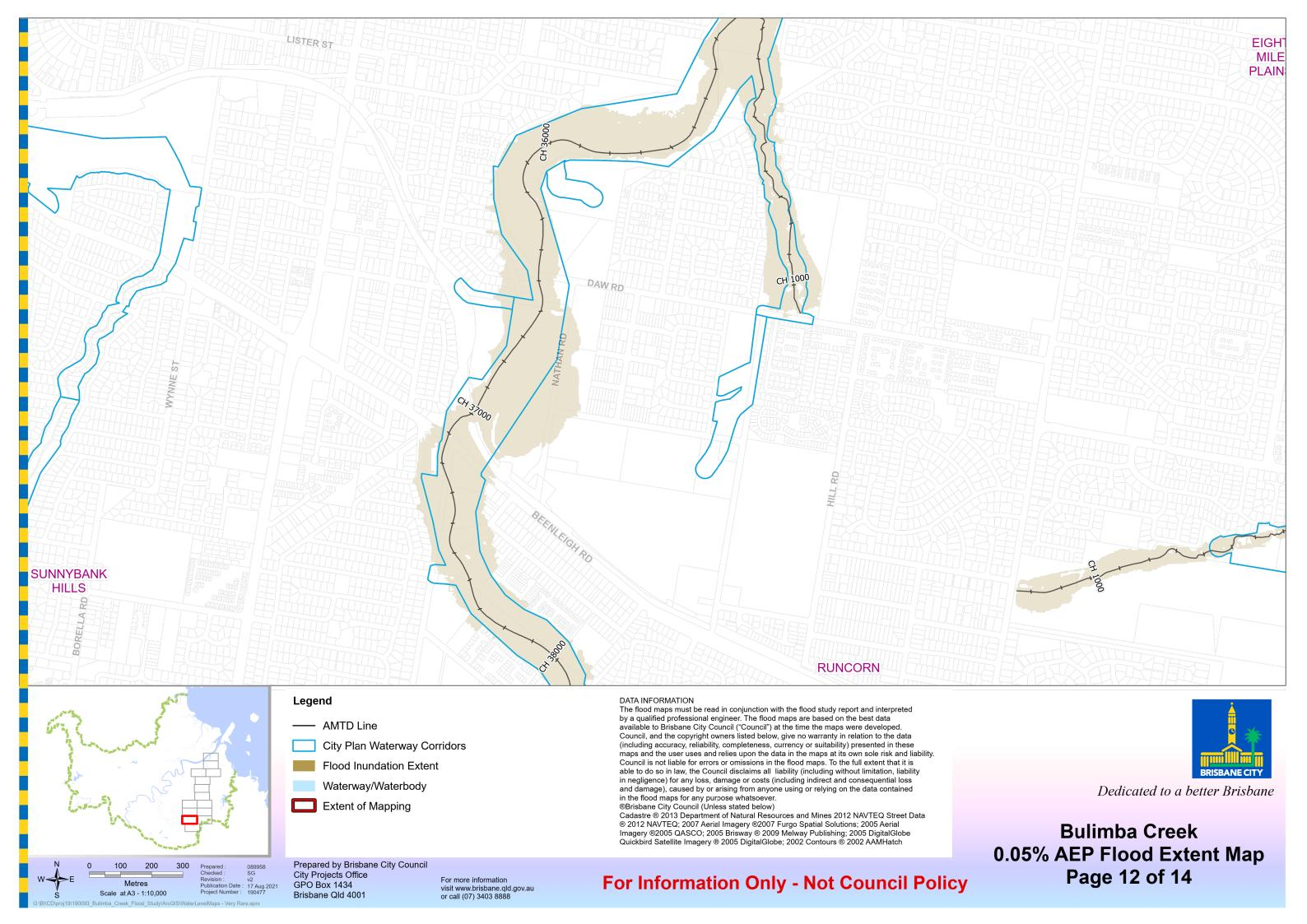
For Information Only - Not Council Policy

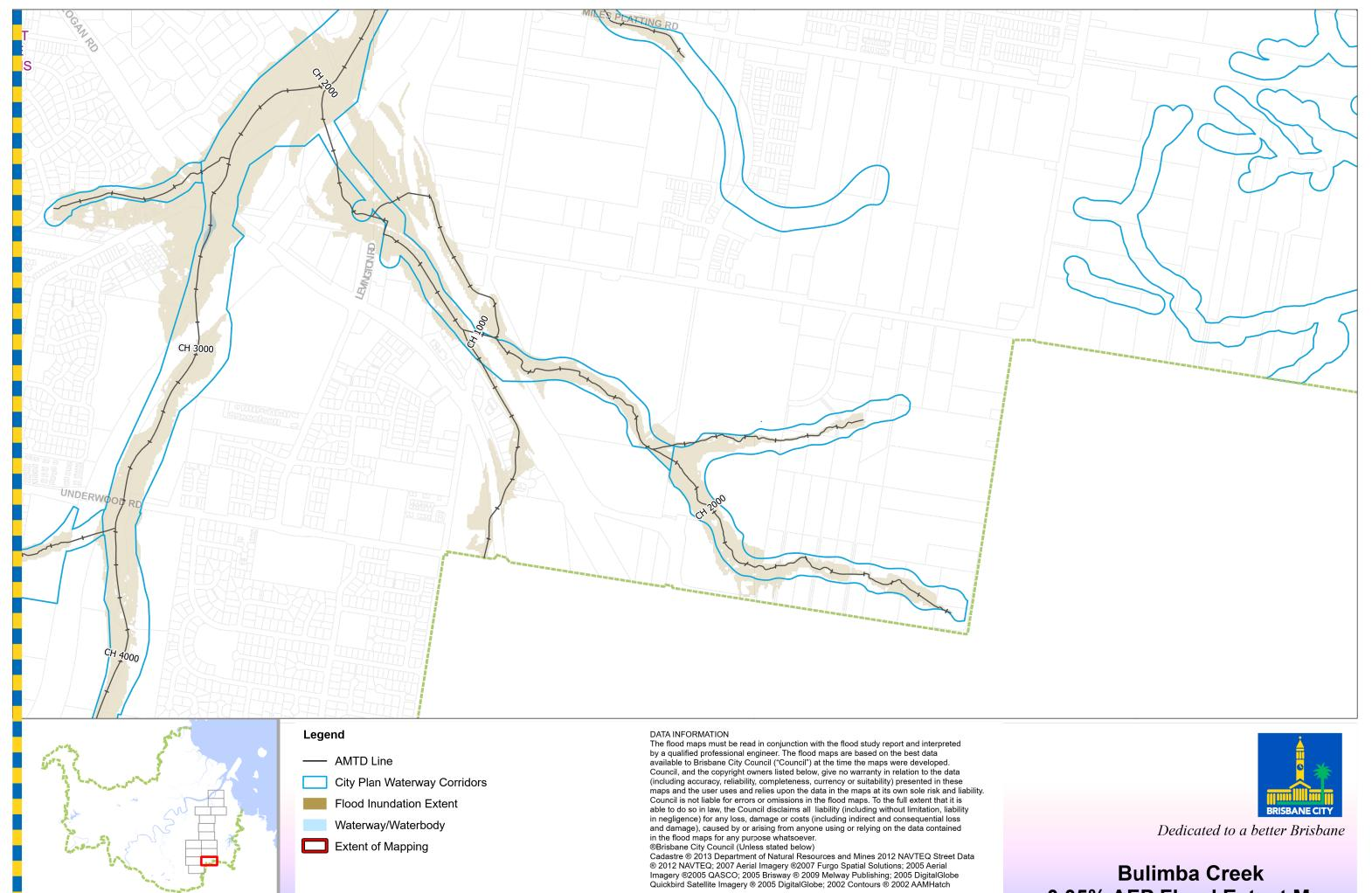
0.05% AEP Flood Extent Map

Page 10 of 14



Page 11 of 14

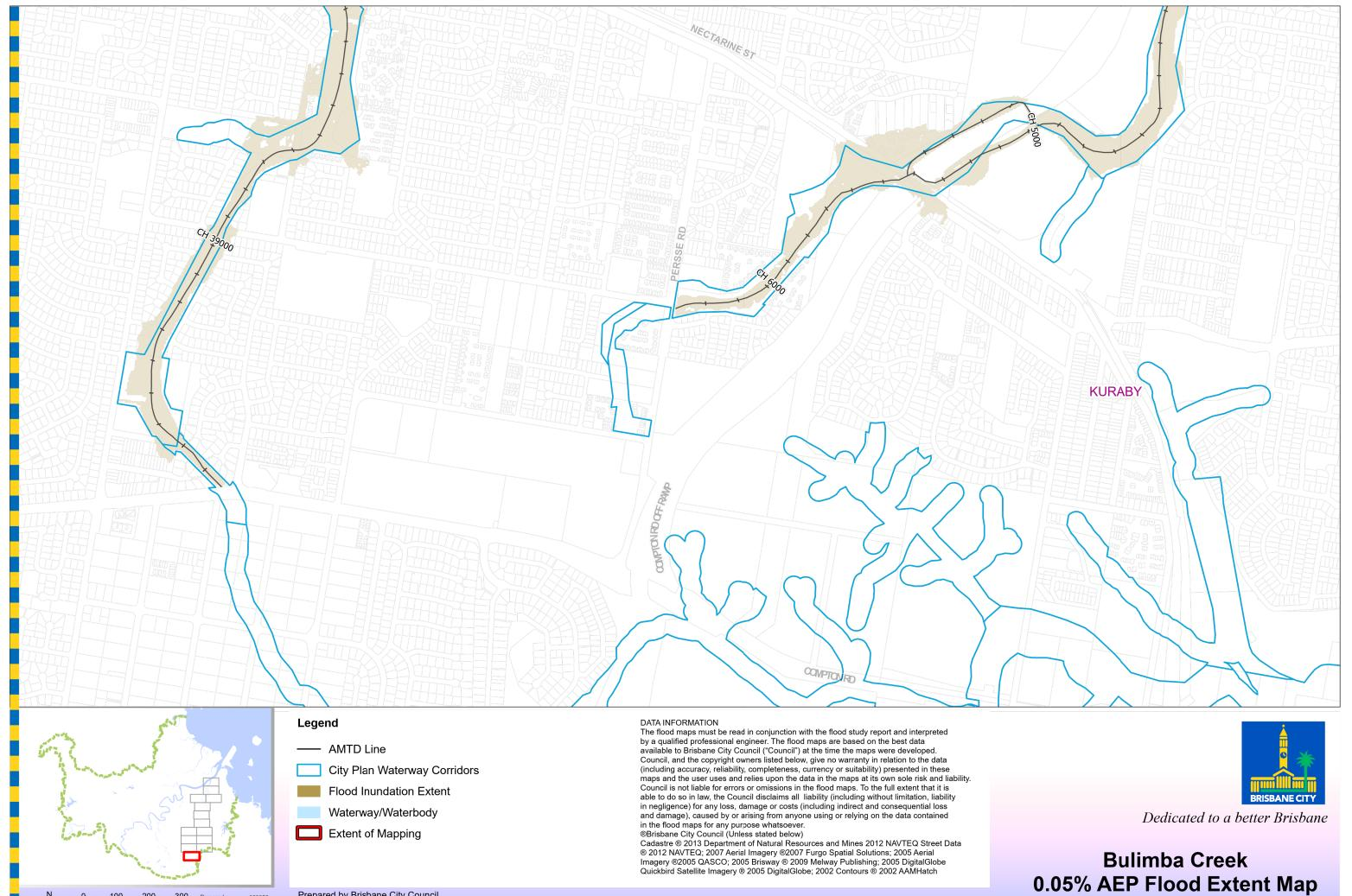




0.05% AEP Flood Extent Map
Page 13 of 14

Prepared by Brisbane City Council

City Projects Office



Prepared by Brisbane City Council

For more information visit www.brisbane.qld.gov.au or call (07) 3403 8888

City Projects Office

GPO Box 1434 Brisbane Qld 4001 **For Information Only - Not Council Policy**

Page 14 of 14