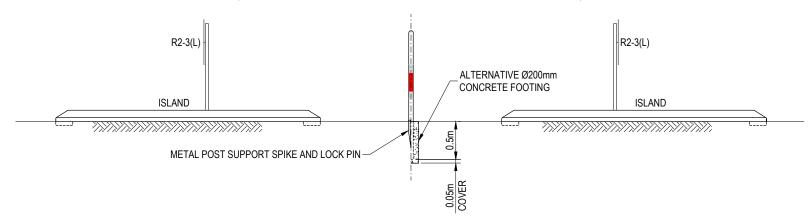
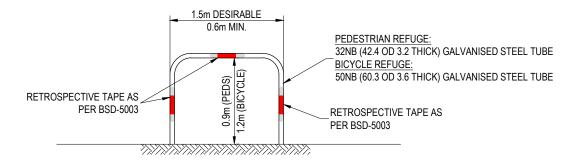


PLAN - ALTERNATIVE RAIL LOCATION

(FOR DESIGN NOTES, CONSTRUCTION NOTES AND LEGEND REFER TO BSD-3201)

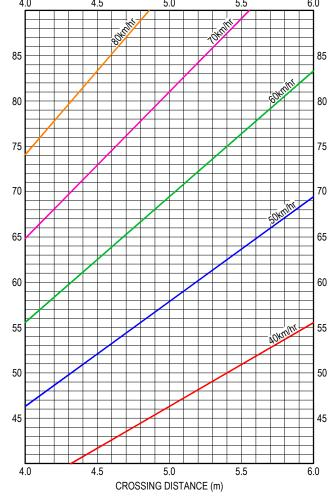


SECTION - ALTERNATIVE RAIL LOCATION



HANDRAILS TO BE GALVANISED TUBE ROLLFORMED FROM ONE PIECE OF PIPE IN ACCORDANCE WITH AS1163

ELEVATION



CROSSING SIGHT DISTANCE (CSD) FOR PEDESTRIAN REFUGE

Source: Austroads Guide to Road Design Part 4A: Unsignalised and Signalised Intersections (2017), Section 3.3 (CSD = $t_c \times (V/3.6)$)

CSD = sight distance required for a pedestrian to safely cross the roadway tc = critical safe gap (sec) = (crossing length/walking speed)

Walking speed assumed 1.2m/s

V = 85th percentile approach speed (km/h).

THE FITNESS FOR PURPOSE OF THIS STANDARD DRAWING FOR A SPECIFIC PROJECT SHALL BE ASSESSED AND ACCEPTED BY A SUITABLY QUALIFIED REGISTERED PROFESSIONAL ENGINEER OF QUEENSLAND (RPEQ).



BRISBANE CITY COUNCIL STANDARD DRAWING

ROAD NETWORK GUIDELINES
PEDESTRIAN REFUGE - SUPPLEMENTARY
DETAILS - SHEET 2 OF 2

	PUBLISH DATE		
		Mar '21	
_	SCALE		
	NOT TO SCALE		
	DRAWING NUMBER		

ORIGINAL SIZE REVISION